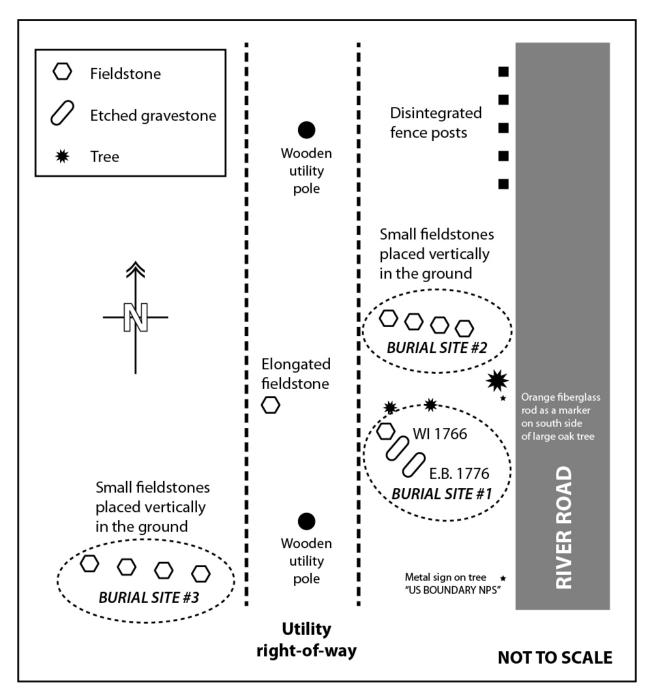


MONTGOMERY COUNT	Y CEME	TERY INVENT	ORY REVISITED
BURIA	AL SITE I	INFORMATION	
Name: Hickman Family Cemetery			Inventory ID: 038
Alternate name: Edwards Ferry Cemetery			County ID: M: 16-25
Address:			
Website:			
GPS coordinates: Latitude:		Longitude:	
FindaGrave: https://www.findagrave.com/cemetery/2	2528478		
E	BURIAL S	SITE TYPE	
Category: Religious Community 🖂	Family	☐ African American [	Other:
BURI	IAL SITE	EVALUATION	
Setting/location description: 🛛 Rural 🔲 Urban	Suburl	ban 🛛 Wooded 🗌	Other:
General condition (See conditions sheet):   Excelle	ent 🗌 G	Good 🗌 Fair 🛛	Poor None
Is there a formal entrance?   Yes   No		Accessibility:   Inacc	essible 🗌 By foot 🛛 <b>By car</b>
Is cemetery active (recent burials)?   Yes   N	0	Is there a cemetery sig	n: 🗌 Yes 🛛 <b>No</b>
Is cemetery being maintained?   Yes Minima	l ⊠ No	(If yes, note caretaker's	name below)
	roximate nur als/visible m	mber of arkers: <b>12?</b>	Date ranges: <b>1760–1788</b>
Description: (markers, materials, arrangement, landso	caping/vege	tation, fence, paths and i	roads, etc.)
ullet Scattered burial areas, roughly 100' x 50' loca	ted 30' we	st of River Road. (See	map)
• Majority of markers are unmarked fieldstones	in three se	eparate areas.	
All trees mentioned in previous 2004 inventor	y report ar	e now fallen.	
BU	RIAL SIT	TE CONTACT	
Name: US Dept of the Interior			
Relationship to burial site: Owner		Advocacy contact:	
Address:			Phone:
City: State:			ZIP Code:
BUR	RIAL SIT	E SURVEYOR	
Name: Glenn Wallace Survey I	Date: <b>12/8</b>	/2018	Time spent: 20 min
Email: mococems@gmail.com		Photographer: <b>Glenn</b>	Wallace
	COMM	1ENTS	
Suggestions for follow-up:			
• Remove fallen trees and rake out overgrowth			
Maybe put up a cemetery sign, though this might	ght bring v	andals	
Safety issues, invasive vegetation removal, fence removal	oval/restorat	tion, signage, trash, eros	ion, vandalism:
Anything of significance about this cemetery?			
Montgomery County's oldest cemetery			
	SOU	RCES	
Cite sources used and resources available:			
https://mht.maryland.gov/secure/medusa/PDF/Mont	gomery/M;	%2016-25.pdf	








Cemetery Name: Hickman Family Cemetery		Inventory ID: 038	
Photographer: Glenn Wallace		Date: 12/8/2018	
Time	Photo No.	Description and dire	ection you are facing
11:30 am	1	Panoramic at location from south to west to north	
I	2	Identifying markers at location	
I	3	Panoramic at burial site from west to north to east	
ı	4	Burial site 1, facing north	
ı	5	Burial site 1, facing west	
I	6	Burial site 1, Elizabeth (Hickman) Burn	s grave marker
I	7	Burial site 1, William Hickman grave m	arker
I	8	Long, unmarked boulder in right-of-wa	пу
I	9	Burial site 2, facing south	
I	10	Burial site 2, facing west	
1	11	Burial site 3, facing east	
I	12	Burial site 3, facing west	
11:50 am	13	Identifying orange rod along River Road	



1. Panoramic at location from south to west to north





2. Identifying markers at location






3. Panoramic at burial site from west to north to east



4. Burial site 1, facing north





5. Burial site 1, facing west





6. Burial site 1, Elizabeth (Hickman) Burns grave marker



7. Burial site 1, William Hickman grave marker





8. Long, unmarked boulder in right-of-way





9. Burial site 2, facing south





10. Burial site 2, facing west





11. Burial site 3, facing east





12. Burial site 3, facing west





13. Identifying orange rod along River Road