Inventory No. M:14/39

Maryland Historical Trust Maryland Inventory of Historic Properties Form

			preferred na					
historic	Brook Grove Ch	nurch and Cemete	ery (preferi	red)				
other	Goshen United	Methodist Church	1					
2. Location								
street and number	r 7700 Brink RI)					_ not for	publication
city, town	Gaithersburg 20	0882					vicinity	/
county	Montgomery							
3. Owner of	f Property	(give names	and mailing a	addresses of a	l owners)			
name	Goshen United	Methodist Church	i -					
street and numbe	er C/O Nancy	A Driven 18028 S	Silver Leaf I	OR	tel	ephone		
city, town	Gaithersburg		state	MD	zip	code	20877-3	763
courthouse, regis	Rockville	Montgomery C	ounty Courtl x map GV2	100	tax parcel	folio P888	2	tax ID numbe
5. Primary	Location of	Addition	al Data					
Cont Cont Dete Reco	Location of tributing Resource is tributing Resource is ermined Eligible for ermined Ineligible for orded by HABS/HAI pric Structure Report	n National Regist n Local Historic D the National Regi r the National Re ER	er District vistrict ster/Marylan gister/Maryla	and Register				
Cont Cont Dete Reco	tributing Resource is tributing Resource is ermined Eligible for ermined Ineligible for orded by HABS/HAI oric Structure Repor	n National Regist n Local Historic D the National Regi r the National Re ER	er District vistrict ster/Marylan gister/Maryla	and Register				
Cont Dete Dete Reco	tributing Resource is tributing Resource is ermined Eligible for ermined Ineligible for orded by HABS/HAI oric Structure Report	n National Regist n Local Historic D the National Regi r the National Re ER	er District vistrict ster/Marylan gister/Maryla port at MHT	and Register		esource		

Inventory No. M:14/39	_
	inventory No. 191.14/37

Prepare both a one paragraph summary and a comprehensive description of the resource and its various elements as it exists today.

The building was constructed in 1955. In 1960, stoneface siding was added. The church is four bays deep with an entrance in the north (gable) end. The entrance facade has a short, open bell-tower on the roof. The doorway has double-doors and projects slightly from the mass of the building, as does a larger vestibule, which like the doorway, is a scaled down version of the gable-end. There is also a semi-enclosed narrow chimney which is located in the middle of the right side exterior wall, and which extends only a little higher than the peak of the roof.

The property also includes a small cemetery adjoining the church with family names important to the history of the area and the founding of the church building, such as Dorsey, Prather, Williams and Riggs.

9. Major Bibliographical References

Inventory No. M:14/39

10. Geographical Data

Acreage of surveyed property	96 ac		
Acreage of historical setting			
Quadrangle name		Quadrangle scale:	

Verbal boundary description and justification

11. Form Prepared by

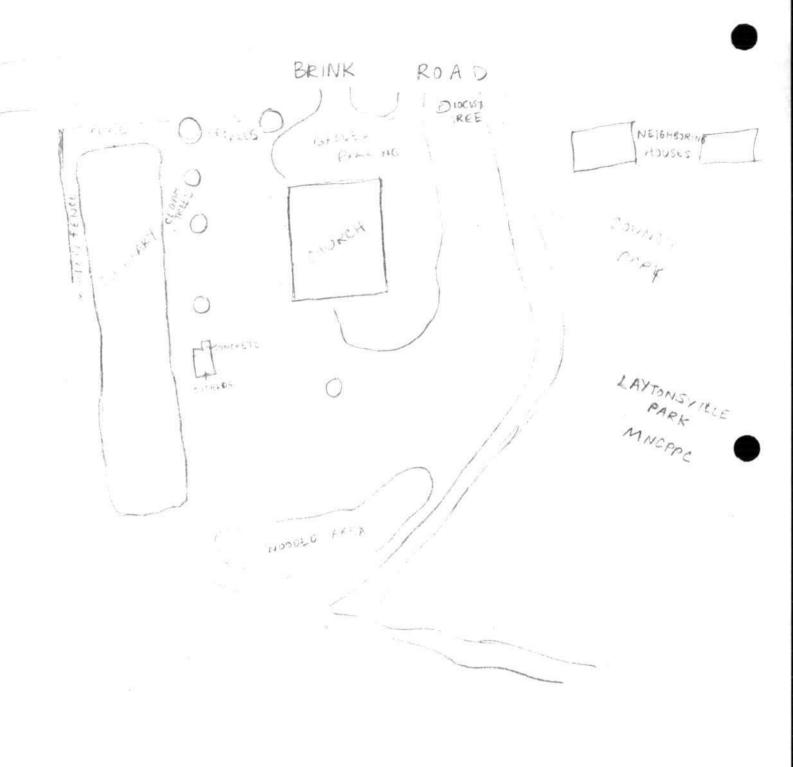
name/title	Luke Idziak		
organization	M-NCPPC	date	6-01-2004
street & number	8787 Georgia Ave	telephone	301-563-3400
city or town	Silver Spring	state	MD

The Maryland Inventory of Historic Properties was officially created by an Act of the Maryland Legislature to be found in the Annotated Code of Maryland, Article 41, Section 181 KA, 1974 supplement.

The survey and inventory are being prepared for information and record purposes only and do not constitute any infringement of individual property rights.

return to:

Maryland Historical Trust DHCD/DHCP 100 Community Place Crownsville, MD 21032-2023 410-514-7600



BENDY A

wich

of - Spoke with

In 1895 St. Bartholomew Parish became a part of the Diocese of Washington. The present church property borders Laytonsville Road, Sundown Road, and First Street.

Brooke Grove United Methodist Church, now Goshen United Methodist Church

In the late 1850's and early 1860's, the Brooke Grove population worshipped at the Goshen Methodist Church. With the Civil War over, nine members of the Goshen area decided they wanted their own church. This first Board of Trustees included Charles Brooks, Basil Frazier, James Hall, Reason Prather, Sr., Wesley Prather, Wesley Randolph, James Ross, Hezekiah Washington, Sr., and William Washington.

The Board purchased two acres of land at the price of \$75.00 per acre, one acre for a church and one for a cemetery. At that time the Brooke Grove congregation was a part of the Rockville Circuit, with pastors known as circuit riders traveling to Rockville, Emory Grove, Mt. Zion, Brooke Grove Howard Chapel, Quince Orchard, Brown's, and Seneca.

As a result of growth, this circuit was divided into two parts - Laytonsville and Rockville Circuits. Under the leadership of the Rev. P. H. Matthews and later the Rev. J. L. Evans, a new church was dedicated August 17, 1871.

Only a few years later, this church was destroyed by fire. Members and friends met in homes for prayer and praise services. A new church was begun in 1878 and dedicated on June 5, 1879.

Through the years the congregation and 41 ministers have worked not only in religious leadership but also in constant improvements to their church. A new organ, air-conditioning, chandeliers, new carpeting, acoustical tile ceiling, and in 1973 a new parsonage have been added to the Brooke Grove Methodist Church.



Agape A.M.B. Church the church of god's unconditional love



7700 Brink Road

Laytonsville, MD

Rev. Thann Young (Pastor) & Rev. Margaret Farr Young (assoc. pastor)

(301) 924-8640

Welcome to the homepage of Agape A.M.E. church. We hope that you are blessed by your stay and come visit our church so that you can truly experience what it's like to be part of our family, God's family. Here at Agape we are currently getting ready to celebrate our 6th anniversary in September. We have swiftly grown since that time and have just moved into our new building that the lord has blessed us with!

This is a sneak preview at our sanctuary. It is actually finished now, and new pictures will be added soon. The Agape A.M.E. Church, and friends & family of the church all come together to work on the renovation of Agape's new church building. The new church building is currently opened and services are being held there.




NOTE TO FILE

Historic Sites Research and/or Photography By Clare Lise Kelly, M-NCPPC Formerly Clare Lise Cavicchi 301-563-3402

5-2009

MO: 14 - 39 Brook Church and Cemetery (Brookgrove Methodist Church) 7700 Brink Road Laytonsville, Montgomery County Gaithersburg Quad 000 590 577 GAITHERSBURG 587 60,4 575



M:14-39 BROOKE GROVE BRINK ROAD

NORTHWEST FACADE

CLARE CAVICCHI



M:14-39 BROOKE GROVE BRINK ROAD

EAST FACADE

CLARE CAVICCHI 6-12-2002



M: 14-39 BROOKE GROVE BRINK ROAD

NORTH FACADE DETAIL

CLARE CAVICCHI



M: 14-39 BROOKE GROVE BRINK ROAD

CEMETERY + TREES

CLARE CAVICCHI



M: 14-39 BROOKE GROVE BRINK ROAD

SOUTHEAST FACADE

CLARE CAVICCHI




M: 14-39 BROOKE GROVE BRINK ROAD

> CEMETERY LOOKING EAST

-421

.

CHARE CAVICCHI



MI14-39 BROOKE GROVE BRINK ROAD

SOUTH WEST FACADE

CLARE CAVICCHI

MARYLAND HISTORICAL TRUST 1602125608

INVENTORY FORM FOR STATE HISTORIC SITES SURVEY

NAME			
HISTORIC			
Bro	ook Church & Cemetery		
AND/OR COMMON			
Bro	okegrove Methodist Church		
LOCATION	1		
-2/	2		
STREET & NUMBER	-1- P3 (P+- 420)		
CITY, TOWN	nk Road (Rte. 420)	CONGRESSIONAL DIST	PICT :
	tonsville vicinity of	CONGRESSIONAL DISTI	NO.
STATE	CONSTITEVICINITY OF	COUNTY	
	yland	Montgomery	
CLASSIFIC			
CLASSIFIC	ATION		
CATECORY	OWNERSHIP (STATUS	Pass	FUTUES
CATEGORY	OWNERSHIP STATUS		SENTUSE
DISTRICT	PUBLIC Y_OCCUPIED	AGRICULTURE	MUSEUM
VBUILDING(S)	V PRIVATEUNOCCUPIED	COMMERCIAL	_PARK
_STRUCTURE	_BOTHWORK IN PROGRESS	EDUCATIONAL	RIVATE RESIDE
SITE	PUBLIC ACQUISITION ACCESSIBLE	ENTERTAINMENT	
_OBJECT	IN PROCESSYES: RESTRICTED _	GOVERNMENT	_SCIENTIFIC
V-20-4	BEING CONSIDEREDYES: UNRESTRICTED	INDUSTRIAL	TRANSPORTATIO
The state of the s			
OWNER O	-NO F PROPERTY	_MILITARY	_OTHER:
NAME Trustees	F PROPERTY of Brookegrove & Stewartown	_MILITARY Telephone #:	_OTHER:
NAME Trustees STREET & NUMBER	of Brookegrove & Stewartown Methodist Churches		_OTHER:
NAME Trustees STREET & NUMBER	F PROPERTY of Brookegrove & Stewartown	Telephone #:	
NAME Trustees STREET & NUMBER (pa	of Brookegrove & Stewartown Methodist Churches rsonage) 7820 Brink Road	Telephone #:	_other:
NAME Trustees STREET & NUMBER (pa CITY. TOWN Gai	of Brookegrove & Stewartown Methodist Churches rsonage) 7820 Brink Road thersburg VICINITY OF	Telephone #: STATE, 2 Maryland	
NAME Trustees STREET & NUMBER (pa CITY. TOWN Gai	of Brookegrove & Stewartown Methodist Churches rsonage) 7820 Brink Road	Telephone #: STATE, 2 Maryland Liber #:	
Trustees STREET & NUMBER (pa CITY. TOWN Gai LOCATION COURTHOUSE.	of Brookegrove & Stewartown Methodist Churches rsonage) 7820 Brink Road thersburg VICINITY OF N OF LEGAL DESCRIPTION	Telephone #: STATE, 2 Maryland Liber #: Folio #:	
Trustees STREET & NUMBER (pa CITY. TOWN Gai	of Brookegrove & Stewartown Methodist Churches rsonage) 7820 Brink Road thersburg VICINITY OF N OF LEGAL DESCRIPTION	Telephone #: STATE, 2 Maryland Liber #: Folio #:	
Trustees STREET & NUMBER (pa CITY. TOWN Gai LOCATION COURTHOUSE.	of Brookegrove & Stewartown Methodist Churches rsonage) 7820 Brink Road thersburg VICINITY OF N OF LEGAL DESCRIPTION	Telephone #: STATE, 2 Maryland Liber #: Folio #:	
Trustees STREET & NUMBER (pa CITY. TOWN Gai LOCATION COURTHOUSE. REGISTRY OF DEEDS, STREET & NUMBER	of Brookegrove & Stewartown Methodist Churches rsonage) 7820 Brink Road thersburg VICINITY OF N OF LEGAL DESCRIPTION	Telephone #: STATE, 2 Maryland Liber #: Folio #: se	
NAME Trustees STREET & NUMBER (pa CITY. TOWN Gai LOCATION COURTHOUSE. REGISTRY OF DEEDS, STREET & NUMBER CITY. TOWN	of Brookegrove & Stewartown Methodist Churches rsonage) 7820 Brink Road thersburg VICINITY OF NOF LEGAL DESCRIPTION ETC. Montgomery County Courthou	Telephone #: STATE, 2 Maryland Liber #: Folio #: se	
NAME Trustees STREET & NUMBER (pa CITY. TOWN Gai LOCATION COURTHOUSE. REGISTRY OF DEEDS, STREET & NUMBER CITY. TOWN ROC	of Brookegrove & Stewartown Methodist Churches rsonage) 7820 Brink Road thersburg VICINITY OF N OF LEGAL DESCRIPTION ETC. Montgomery County Courthous kville	Telephone #: STATE, 2 Maryland Liber #: Folio #: se STATE Maryland	
NAME Trustees STREET & NUMBER (pa CITY. TOWN Gai LOCATION COURTHOUSE. REGISTRY OF DEEDS, STREET & NUMBER CITY. TOWN ROC	of Brookegrove & Stewartown Methodist Churches rsonage) 7820 Brink Road thersburg VICINITY OF NOF LEGAL DESCRIPTION ETC. Montgomery County Courthou	Telephone #: STATE, 2 Maryland Liber #: Folio #: se STATE Maryland	
Trustees STREET & NUMBER (pa CITY. TOWN Gai LOCATION COURTHOUSE. REGISTRY OF DEEDS, STREET & NUMBER CITY. TOWN ROC REPRESEN	of Brookegrove & Stewartown Methodist Churches rsonage) 7820 Brink Road thersburg VICINITY OF N OF LEGAL DESCRIPTION ETC. Montgomery County Courthous kville	Telephone #: STATE, 2 Maryland Liber #: Folio #: se STATE Maryland	
NAME Trustees STREET & NUMBER (pa CITY. TOWN Gai LOCATION COURTHOUSE. REGISTRY OF DEEDS, STREET & NUMBER CITY. TOWN ROC	of Brookegrove & Stewartown Methodist Churches rsonage) 7820 Brink Road thersburg VICINITY OF N OF LEGAL DESCRIPTION ETC. Montgomery County Courthous kville	Telephone #: STATE, 2 Maryland Liber #: Folio #: se STATE Maryland	
Trustees STREET & NUMBER (pa CITY. TOWN Gai LOCATION COURTHOUSE. REGISTRY OF DEEDS, STREET & NUMBER CITY. TOWN ROC REPRESEN	of Brookegrove & Stewartown Methodist Churches rsonage) 7820 Brink Road thersburg VICINITY OF N OF LEGAL DESCRIPTION ETC. Montgomery County Courthous kville	Telephone #: STATE, 2 Maryland Liber #: Folio #: se STATE Maryland	
NAME Trustees STREET & NUMBER (pa CITY. TOWN Gai LOCATION COURTHOUSE. REGISTRY OF DEEDS, STREET & NUMBER CITY. TOWN ROC REPRESEN TITLE	of Brookegrove & Stewartown Methodist Churches rsonage) 7820 Brink Road thersburg VICINITY OF NOF LEGAL DESCRIPTION FTC Montgomery County Courthous kville TATION IN EXISTING SURVEYS	Telephone #: STATE, 2 Maryland Liber #: Folio #: se STATE Maryland	zip code
NAME Trustees STREET & NUMBER (pa CITY. TOWN Gai LOCATION COURTHOUSE. REGISTRY OF DEEDS, STREET & NUMBER CITY. TOWN ROC REPRESEN TITLE	of Brookegrove & Stewartown Methodist Churches rsonage) 7820 Brink Road thersburg VICINITY OF NOF LEGAL DESCRIPTION FTC Montgomery County Courthous kville TATION IN EXISTING SURVEYS	Telephone #: STATE, 2 Maryland Liber #: Folio #: se STATE Maryland	zip code



_FAIR

CONDITION

_EXCELLENT __DETERI

_DETERIORATED

_UNEXPOSED

__UNALTERED

CHECK ONE

CHECK ONE

ORIGINAL SITE

MOVED DATE

DESCRIBE THE PRESENT AND ORIGINAL (IF KNOWN) PHYSICAL APPEARANCE

This is a church located on the site of an early Negro community meeting. The present edifice is of undetermined age, since it has many modern changes. In appearance, it is almost identical to the Germantown Baptist Church (white congregation) on Rte. 118 and Riffleford Rd.

It is a four-bay structure, with the entrance in the north (gable) end. An enclosed doorway and a similar, but larger, vestibule project slightly from the main block, and both are scaled-down versions of the gable-end here. Also on this end is a short, open bell-tower. The entire structure is covered with patterned, cement-stone.

PERIOD	AF	REAS OF SIGNIFICANCE CH	ECK AND JUSTIFY BELOW	
HISTORIC	ARCHEOLOGY-PREHISTORIC	COMMUNITY PLANNING	_LANDSCAPE ARCHITECTURE	RELIGION
_1400-1499	ARCHEOLOGY-HISTORIC	CONSERVATION	LAW	_SCIENCE
_1500-1599	AGRICULTURE	ECONOMICS	LITERATURE	SCULPTURE
_1600-1699	ARCHITECTURE	EDUCATION	MILITARY	SOCIAL/HUMANITARIAN
700-1799	ART	ENGINEERING	MUSIC	_THEATER
1800-1899	COMMERCE	EXPLORATION/SETTLEMENT	PHILOSOPHY	_TRANSPORTATION
<u>_1900-</u>	COMMUNICATIONS	_INDUSTRY	POLITICS/GOVERNMENT	_OTHER (SPECIFY)
	147	_INVENTION		

SPECIFIC DATES

BUILDER/ARCHITECT

STATEMENT OF SIGNIFICANCE

This is one of the oldest Negro communities in Montgomery County, and the 1878 map shows a number of dwellings clustered around this church.

Strain Control

MAJOR BIBLIOGRAPHICAL REFERENCES

	CONTINUE	ON	SEPARATE	SHEET	IF	NECESSARY
(GEOGRA	PH	ICAL DA	ГА		5
	ACREAGE OF N	OMIN	ATED PROPERTY _			

VERBAL BOUNDARY DESCRIPTION

TELEST THE STATE OF

LIST ALL STATES AND COUNTIES FOR PROPERTIES OVERLAPPING STATE OR COUNTY BOUNDARIES

STATE

COUNTY

STATE

COUNTY

III FORM PREPARED BY

NAME / TITLE

	Michael F. Dwyer, Senior Park	Historian
	ORGANIZATION	DATE
	M-NCPPC	9/4/74
7	STREET & NUMBER	TELEPHONE
	8787 Georgia Ave.	589-1480
	CITY OR TOWN	STATE
	Silver Spring	Maryland

The Maryland Historic Sites Inventory was officially created by an Act of the Maryland Legislature, to be found in the Annotated Code of Maryland, Article 41, Section 181 KA, 1974 Supplement.

The Survey and Inventory are being prepared for information and record purposes only and do not constitute any infringement of individual property rights.

RETURN TO: Maryland Historical Trust

The Shaw House, 21 State Circle

Annapolis, Maryland 21401

(301) 267-1438



NAME BROOKE GROUE CHURCH (DEGRO) # 14-39
LOCATION RTE. 420, LAUTONS DILLE, MD.

M.14-39
FACADE N
PHOTO TAKEN 9/4/74

M. DWYER