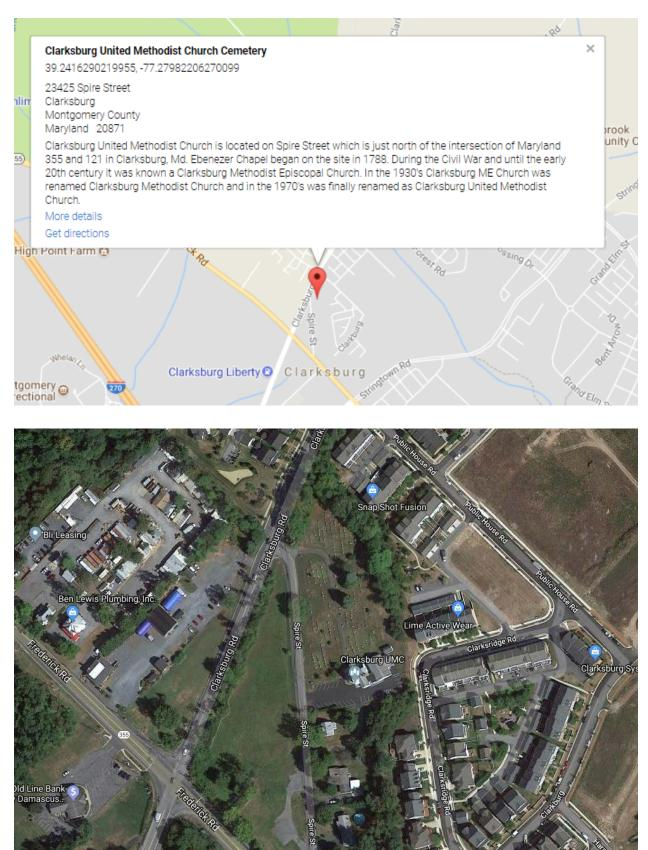


MONTGOMERY COUN	NTY CEMETERY INVEN	TORY REVISITED		
BURIAL SITE INFORMATION				
Name: Clarksburg United Methodist Church	Cemetery	Inventory ID: 071		
Alternate name: Ebenezer Chapel				
Address: 23425 Spire Street, Clarksburg				
Website: http://clarksburgmdumc.org/				
GPS coordinates: Latitude: 39.241629	Longitude: -77.2798	322		
FindaGrave: https://www.findagrave.com/cemetery/2229711				
BURIAL SITE TYPE				
Category: 🛛 Religious 🗌 Community	Family African American	Other:		
BURIAL SITE EVALUATION				
Setting/location description: 🗌 Rural 🔲 Urban 🛛 Suburban 🗌 Wooded 🔲 Other:				
General condition (See conditions sheet):				
Is there a formal entrance? 🗌 Yes 🛛 No Accessibility: 🗌 Inaccessible 🗌 By foot 🖾 By car				
Is cemetery active (recent burials)? 🛛 Yes 🗋 No Is there a cemetery sign: 🗌 Yes 🖾 No				
	nimal 🔲 No (If yes, note caretake	's name below)		
I Ara thara visible markars? IXI Vac I I No I	Approximate number of burials/visible markers: 520	Date ranges: 1811–2017		
Description: (markers, materials, arrangement, la	indscaping/vegetation, fence, paths an	d roads, etc.)		
Central road through cemetery.				
Varying conditions of set stones, materials	s, and ages of grave markers.			
	BURIAL SITE CONTACT			
Name: Methodist Episcopal Church North, c/	/o Clarksburg United Methodist Cl	nurch		
Relationship to burial site:	Advocacy contact: C	lark Warfield		
Address: 23425 Spire Street		Phone: 301-253-6129		
City: Clarksburg St.	tate: MD	ZIP Code: 20871		
B	BURIAL SITE SURVEYOR			
Name: Raymond Day Su	urvey Date: 4/26/2018	Time spent: 10 min		
Address:		Phone:		
Email:				
Photographer: Raymond Day				
COMMENTS				
Suggestions for follow-up:				
N/A				
Safety issues, invasive vegetation removal, fence removal/restoration, signage, trash, erosion, vandalism:				
N/A				
Anything of significance about this cemetery?				
N/A				
SOURCES				
Cite sources used and resources available:				
https://mht.maryland.gov/secure/medusa/PDF/Montgomery/M;%2013-10.pdf				









Montgomery County Cemetery Inventory Photograph Log

Cemetery Name: Clarksburg Methodist Church Cemetery		Inventory ID: 071	
Photographer: Raymond Day		Date: 4/26/2018	
Time	Photo No.	Description and direction you are facing (Ex: detail of wall around Carr plot facing North)	
9:30 am	1	Approach to church and cemetery from Spire Street, facing east	
I	2	Driveway through cemetery, facing north	
I	3	Center of cemetery on driveway, facing south	
I	4	Panoramic from west to north to east	
9:40 am	5	Panoramic from east to south to west	



1. Approach to church and cemetery from Spire Street, facing east





2. Driveway through cemetery, facing north



3. Center of cemetery on driveway, facing south





4. Panoramic from west to north to east



5. Panoramic from east to south to west