M: 23-11 Howard Chapel & Cemetery Montgomery County, MD

The property known as the Howard Chapel and Cemetery is located on a 204-acre parcel of land at the northwestern corner of the junction of Howard Chapel Road and Elton Farm Road. The property originally included a church, built in 1889, a school, built by 1879, and a cemetery, with burials beginning in 1901. remaining resource standing is the cemetery. The school, chapel, and cemetery were built on land owned by Enoch George Howard. Howard was a former slave who bought his freedom in 1857, and became a well-respected citizen in the community. The chapel served the rural black community from 1889 to 1930, and was destroyed by fire in 1979. It was served by a circuit minister from the Washington Negro Conference. The small black school was erected c. 1879 by Enoch George Howard for his children and the children of the community. The cemetery, located north of the church, began burials in 1901, with George Howard, a descendant of Enoch George Howard. The property has been owned by the State of Maryland since 1968 and is presently part of the Patuxent River State Park. Although in a neglected state, this property meets Criteria B & D of the Maryland Inventory of Historic Properties.

MARYLAND HISTORICAL TRUST MD INVENTORY OF HISTORIC PROPERTIES	Inventory		
1. Name of Property			
historic name <u>Howard Chapel &amp; Cemetery</u> common/other name			
2. Location			
street & number NW corner of the junction  Elton Farm Roads Not  city or town Unity vicin  code MD county Montgomery code	<u>between Ho</u> for public ity <u>X</u> stat zip	ward ation e <u>Mar</u> code	Chapel & yland 20833
3. State/Federal Agency Certification			
4. National Park Service Certification	N/A		
5. Classification			
Ownership of Property (Check all that app  private  public-local  _X public-State  public-Federal			
Category of Property (Check only one box)  X building(s)  district X site structure object			
_1 s s c	ouildings sites structures objects Total		
Is this property listed in the National R Yes Name of Listing		X	

Maryland Inventory of Historic Properties Inventory No. Howard Chapel & Cemetery Montgomery County, Maryland	<u>M-23-11</u> Page 2
6. Function or Use	
Historic Functions (Enter categories from instructions)  Cat: RELIGION  Sub: Religious Facility  Church School  FUNERARY  Cemetery	
Current Functions (Enter categories from instructions)  Cat: FUNERARY Sub: Cemetery	
7. Description	=======
Architectural Classification (Enter categories from instr	
Materials (Enter categories from instructions) foundation N/A roof N/A walls N/A other	·
Narrative Description (Describe the historic and current cof the property.)	ondition

See Continuation Sheet No. <u>7-1</u>

Maryland Inventory of Historic Properties Inventory No.  $\underline{\text{M-23-11}}$  Howard Chapel & Cemetery Page 3 Montgomery County, Maryland

8. Statement of				
Applicable National Register Criteria (Mark "x" in one or more boxes for the criteria qualifying the property for National Register listing)				
A	Property is associated with events that have made a significant contribution to the broad patterns of our history.			
<u>X</u> B	Property is associated with the lives of persons significant in our past.			
C	Property embodies the distinctive characteristics of a type, period, or method of construction or represents the work of a master, or possesses high artistic values, or represents a significant and distinguishable entity whose components lack individual distinction.			
<u>X</u> D	Property has yielded, or is likely to yield information important in prehistory or history.			
Criteria Consid	derations (Mark "X" in all the boxes that apply.)			
A	owned by a religious institution or used for religious purposes.			
В	removed from its original location.			
C	a birthplace or a grave.			
<u>X</u> D	a cemetery.			
E	a reconstructed building, object, or structure.			
F	a commemorative property.			
G	less than 50 years of age or achieved significance within the past 50 years.			

Maryland Inventory of Historic Properties Howard Chapel & Cemetery Montgomery County, Maryland	Inventory No. <u>M-23-11</u> Page 4
	============
Areas of Significance (Enter categories from <a href="ETHNIC HERITAGE: Black RELIGION EDUCATION">EDUCATION</a>	
Derived of Gignificance 1001 1042	
Period of Significance 1901-1942	
Significant Dates 1901	
Significant Person (Complete if Criterion B <u>Enoch George Howard</u>	
Cultural Affiliation	
Architect/Builder	·
	<u></u>
Narrative Statement of Significance (Explain the property.)	the significance of

See Continuation Sheet No. 8-1

Maryland Inventory of Historic Properties Inventory No. M-23-11

Howard Chapel & Cemetery Page 5

Montgomery County, Maryland

# o Maday Piblia was bisal Pafayan na n

# 9. Major Bibliographical References

(Cite the books, articles, legal records, and other sources used in preparing this form.)

\_\_\_\_\_. Sergeant Murphy: Story of a Civil War Veteran. (Original copy housed in the Department of Natural Resources file for the Gaither-Howard House.)

Arnoult, Sandra. "Preserving a Family Heritage." *Journal*. December 14, 1992.

Annals of Sandy Spring, Vols. I-V, Sandy Spring, MD.: Privately Printed.

Barrow, Healan. "Local Cemetery will be Preserved." The Olney Courier-Gazette. December 9, 1992. p A4.

Boyd, T.H.S., *History of Montgomery County*, 1879. Reprint. Baltimore, MD: Clearfield Comp., 1989.

Coleman, Peg. "As Slavery Flourishes, George Howard Wins Freedom and Land." County Courier. February 25, 1981. p A1 and A10.

Coleman, Margaret Marshall and Anne Dennis Lewis. *Montgomery County: A Pictorial History*. Norfolk, VA: The Donning Company. 1984.

Fly, Everett L. and La Barbara Wigfall. Northeastern Montgomery County Black Oral History Study. Np: 1983.

Farquhar, Roger Brooke. Old Homes and History of Montgomery County, MD. Silver Spring, MD., 1952, 1962.

Hill-Talley, Barbara. "Howard -Holland Family Celebrates the Past & Present." The African American Times. July/August 1996, p A9.

MacMaster, Richard K. and Ray Eldon Hiebert. A Grateful Remembrance: The Story of Montgomery County, Maryland, 1776-1976. Rockville, MD.: Montgomery County Historical Society, 1976.

Montgomery County Historical Society, Rockville, MD., Vertical Files.

Montgomery County Land Records, Montgomery County, Maryland.

Maryland Inventory of Historic Properties Inventory No. M-23-11

Howard Chapel & Cemetery Page 6

Montgomery County, Maryland

Mutual Assurance Society Records, Montgomery County Historical Society.

Myers, Angela. "Over 400 Family Members Gather for the Howard Holland Family Reunion." *Montgomery County Sentinel*. July 27, 1994.

Nesbitt, Martha C. and Mary Reading Miller. Chronicles of Sandy Spring Friends Meeting and Environs. Sandy Spring, MD., 1987.

Noble, Allen G. and Richard K. Cleek. The Old Barn Book: A Field Guide to North American Barns and other Farm Structures. New Brunswick, NJ: Rutgers University Press, 1995.

Oliver, Elizabeth M. "400 attend Howard Family Reunion." Baltimore-Afro-American. July 7, 1984.

Pressley, Sue Anne. "The Similarities that Bind." Washington Post. July 5, 1990.

Sandy Spring Museum, Sandy Spring, Maryland, Vertical Files.

Genealogical Abstracts, Montgomery County Sentinel 1855-1899.

# Maps and Drawings and Photographs

Hopkins, G.M., comp. Atlas of Fifteen Miles around Washington, including the County of Montgomery, Maryland, 1879. Reprint. Rockville, MD.: Montgomery County Historical Society, 1975.

Martenet, Simon L. Martenet and Bond's Map of Montgomery County, 1865.

Maryland Inventory of Historic Properties Inventoward Chapel & Cemetery Montgomery County, Maryland	ntory No. <u>M-23-11</u> Page 7
Acreage of Property 204.02 acres	
Verbal Boundary Description (Describe the boundary.) The Howard Chapel Cemetery occupies a portion of Montgomery County Tax Map HW.	
Boundary Justification (Explain why the boundaries This parcel is part of a larger parcel of land tha with the Howard Family since the mid-nineteenth c	at was associated
11. Form Prepared By  name/titleKimberly Williams/Michele Naru, Architecorganization M-NCPPC date 3  street & number 8787 Georgia Avenue telephocity or town Silver Spring state MD	-12-99 one <u>301/563-3403</u>
12. Property Owner  name State of Maryland, Department of Natural street & number 580 Taylor Avenue telephone 42 city or town Annapolis state M	10-260-8164

CONTINUATION SHEET

Section \_\_7 Page \_1

Inventory No. M-23-11
Howard Chapel & Cemetery
name of property
Montgomery County, MD
county and state

The property known as the Howard Chapel and Cemetery, is located on a 204-acre parcel of land at the northwestern corner of the junction of Howard Chapel Road and Elton Farm Road. The property originally included a church, built in 1889, a school, built by 1879, and a cemetery, with burials beginning in 1901. The only remaining resource standing is the cemetery.

### ARCHITECTURAL DESCRIPTION

The overgrown cemetery is surrounded by a black metal fence. The following is a list of people buried in the cemetery:

William H. Nettles

Husband of Bettie Nettles; Died October 14, 1918 - Age 62

Malinda J.

Wife of Daniel W. Green; 1847-1924

George Howard (ancestor of Enoch George Howard) Born 1872; Died 8, 1901 - Age 29 years

Harriet A.

Wife of John H. Howard (August 25, 1839 - May 6, 1923) February 9, 1843; Died July 31, 1917

Daughter - Christeen Howard Vonce December 11, 1874; Died October 9, 1931

Lucy, Wife of Evan Gaither Died June 17, 1912 - Age 89 years, 10 months and 7 days

John B. Howard January 19, 1885; Died May 12, 1920

Fannie Fisher October 30, 1942 - Age 53

Mildred Simpson
Daughter of Martha Whitney; July 1912 - Age 22 Years

Robert Simpson January 19, 1902 - Age 55 years

Arthur H. Ishwood March 1, 1862; Died October 27, 1915

Waymon Ishwood Son of Arthur and Anna Ishwood September 6, 1890 - January 7, 19--

CONTINUATION SHEET
Section \_\_8 \_\_ Page\_\_ 1\_\_\_

Inventory No. M: 23-11

Howard Chapel & Cemetery

name of property

Montgomery County, MD

county and state

### STATEMENT OF SIGNIFICANCE

The Howard Chapel & Cemetery is located at the northwestern corner of the junction of Howard Chapel Road and Elton Farm Road. land on which the chapel is located was owned by Enoch George Howard and his heirs. Howard was a former slave, who bought his freedom in 1857, and became well-respected by the community. small, black school was erected c. 18791 by Enoch George Howard for his children and the children of the community. In 1889, the chapel was built north of the church by Enoch G. Howard. The chapel was used from about 1889 to 1930, and was served by a circuit minister from the Washington Negro Conference. The chapel burned in 1976 and laid in ruins until recently. The cemetery, located north of the church, began burials in 1901, with George Howard, an ancestor of Enoch George Howard. Names on the tombstones include Howards, Greens, Ishwoods, Simpsons, Gaithers, Fishers and Nettles. The property has been owned by the State of Maryland since 1968 and is presently part of the Patuxent River State Park. Although in a neglected state, this property provides an illustration of rural black communities in Montgomery County and meets Criteria B & D of the Maryland Inventory of Historic Properties.

### <u>Historic Context</u>:

This parcel of land corresponds with the 18th-century tract of land designated as "Gaither's Forest." In 1862, Enoch George Howard purchased 289.5 acres of land from the heirs of Beale Gaither. This land included the present site of the cemetery and the house of Beale Gaither, his former master. George Howard erected the school and chapel on this land. In 1878, Enoch George Howard sold the school to the School Commissioners of Montgomery County.

In 1895, Enoch George Howard died, leaving his estate to his five children. Over the course of the succeeding seven years Greenbury Howard, bought all of his fathers land from his siblings. 5

<sup>&</sup>lt;sup>1</sup>The school is shown on the Hopkins map of 1879.

<sup>&</sup>lt;sup>2</sup>Montgomery County Courthouse, Deed Book JGH 8 Folio 671

<sup>&</sup>lt;sup>3</sup>Montgomery County Courthouse, Deed Book EBP 18 Folio 430

<sup>&</sup>lt;sup>4</sup>Montgomery County Courthouse, Deed Book GCD 2 Folio 227

 $<sup>^5\</sup>mbox{Montgomery County Courthouse, Deed Book TD 2 Folio 222, and Deed Book TD 22 Folio 260$ 

CONTINUATION SHEET
Section 8 Page 2

Inventory No. M: 23-11
Howard Chapel & Cemetery
name of property
Montgomery County, MD
county and state

In February of 1907, Greenbury Howard sold the parcel of land on which the chapel and cemetery were erected to Mr. Charles King and his wife. The following year, Greenbury Howard purchased the land back from Charles and Sarah King. Due to a default in the mortgage, the property was sold at a public auction on July 12, 1937. The 94.7 acres of land was purchased by Emma Pierson.

Seven years later, Emma Pierson sold the property to Bishop Monroe  ${\rm H.\ Davis.}^9$ 

In 1953, the heirs of Bishop Davis conveyed the chapel and cemetery to Leonard and Jene Williams. Mr. and Mrs. Williams sold the property to the State of Maryland in 1968. The chapel burned in 1979. The cemetery presently occupies the grounds of the Patuxent River State Park.

<sup>&</sup>lt;sup>6</sup>Montgomery County Courthouse, Deed Book 196 Folio 472

<sup>&</sup>lt;sup>7</sup>Montgomery County Courthouse, Deed Book 197 Folio 462

 $<sup>^8</sup>$ Montgomery County Courthouse, Deed Book CKW 674 Folio 297

<sup>9</sup>Montgomery County Courthouse, Deed Book 934 Folio 283

 $<sup>^{10}\</sup>mathrm{Montgomery}$  County Courthouse, Deed Book 1832 Folio 272

 $<sup>^{11}\</sup>mathrm{Montgomery}$  County Courthouse, Deed Book 3784 Folio 460

CONTINUATION SHEET

Inventory No. M: 23-11

Howard Chapel & Cemetery

Name of property

Montgomery County, MD

County and state

HISTORIC CONTEXT:

Geographic Organization: Piedmont

Chronological/Development Period (s):

Industrial/Urban Dominance, 1870-1930

Prehistoric/Historic Period Theme (s):

RESOURCE TYPE(S)

Category: Site: Cemetery

Historic Environment: Rural

Historic Function (s):Social/Education/Cultural; Religion

Known Design Source: none

N	T NTT ZEPNTEED NZ	$\cap$	TITOTODIO	PROPERTIES
MARILAND	INVENIORI	OF	HIDIOKIC	PROPERTIES

\_\_\_\_\_\_\_

~~~		T	~~~~~
('()N')	'INUÆ	7.1. L O M	SHEET

Inventory No. M: 23-11

Howard Chapel & Cemetery

Name of property

Montgomery County, MD

County and state

### Chain of Title:

Beale Gaither to Frederick Gaither. (Will Book W Folio 154)

Frederick Gaither to his grandchildren: Maria Griffith, Martha Jane Griffith, Kate Ann Warfield, Maria Warfield, and Deborah Jane Crowder. (Will Book Y Folio 253)

August 5, 1862 Frederick Gaither's Grandchildren to Enoch George Howard. 289.5 acres. (Deed Book JGH 8 Folio 671)

September 16, 1878 Enoch George Howard sells school to School Commissioners of Montgomery County. 0.10 acres. (Deed Book EBP 18 Folio 430)

January 25, 1895 Enoch George Howard died. (Sentinel, p189)

George Howard to his five children: John, Greenbury, Mary Alice, Martha and Maria. (Will Book GCD 2 Folio 227)

January 29, 1898 Martha Murphy and John Howard to Greenbury Howard. (Deed Book TD 2 Folio 222)

June 31, 1902 Maria Oliver to Greenbury Howard. (Deed Book TD 22 Folio 260)

February 28, 1907 Greenbury and Rebecca Howard to Charles and Sarah King. (Deed Book 196 Folio 472)

March 3, 1908 Charles and Sarah King to Greenbury Howard (Deed Book 197 Folio 462)

August 18, 1937

John E. Oxley, Assignee, to Emma A. Pierson. 94.78 acres. "Mortgage was in default...property sold at public auction on July 12, 1937." (Deed Book CKW 674 Folio 297)

April 10, 1944 Emma Pierson to Bishop Monroe H. Davis. (Deed Book 934 Folio 283)

MARYLAND INVENTORY	OF	HISTORIC	PROPERTIES
CONTINUATION SHEET			Inventory No. M: 23-11
			<u> Howard Chapel &amp; Cemetery</u>
			Name of property
			Montgomery County, MD
			County and state
	===	=======================================	
August 24, 1953			W. Allers, Trustee for Milburne
		M.D. E	Brown et al vs. Catherine B. Davis et
		al (Do	ocket 93A Folio 190, July 10, 1953)
		to Le	eonard and Jene Williams. 94.78
		acres	(Deed Book 1832 Folio 272)

August 28, 1968 Leonard and Jene Williams to State of Maryland. (Deed Book 3784 Folio 460)

# HOWARD CHAPEL CEMETERY (M: 23-11) M: 23-11 204.02 Ac P 888











Hopkins, G.M., comp. Atlas of Fifteen Miles around Washington, including the County of Montgomery, Maryland, 1879. Reprint. Rockville, MD.: Montgomery County Historical Society, 1975.

M:23-11

22





23-11 HOWARD CHAPEL CEMETERY MONTGOMERY CO., MD MICHELE NARU

VIEW OF CEMETERY FROM HOWARD CHAPEL RD

2-22-00

MARTUND SHOO


10F5



23-11 HOWARD CHAPEL CEMETERY MONTGOMERY CO., MD MICHELE NARU 2-22-00) MARTUAND SHOO GRAVE MARKERS 20F5



23-11 HOWARD CHAPEL CEMETERY MANTEGOMERY CO., MD MICHELE NARU 2-22-00 MARYLAND GALDO HAPPIET A HOWARD'S TOMBSTONE 30F5



23-11 HOWARD CHAPEL CEMETERY MANTGOMERY CO., MD MARYLAND SHOO

MICHELE NARU 2-22-00

LUCY GAITHER'S TOMBSTONE

40F5



23-11 HOWARD CHAPEL CEMETERY MONTGOMERY CO., MD MICHELE NARU 2-22-00 MARYLAND SHOO GEORGE E. HOWARD'S TOMBSTONE 50F5

M 23-11

Howard Chapel

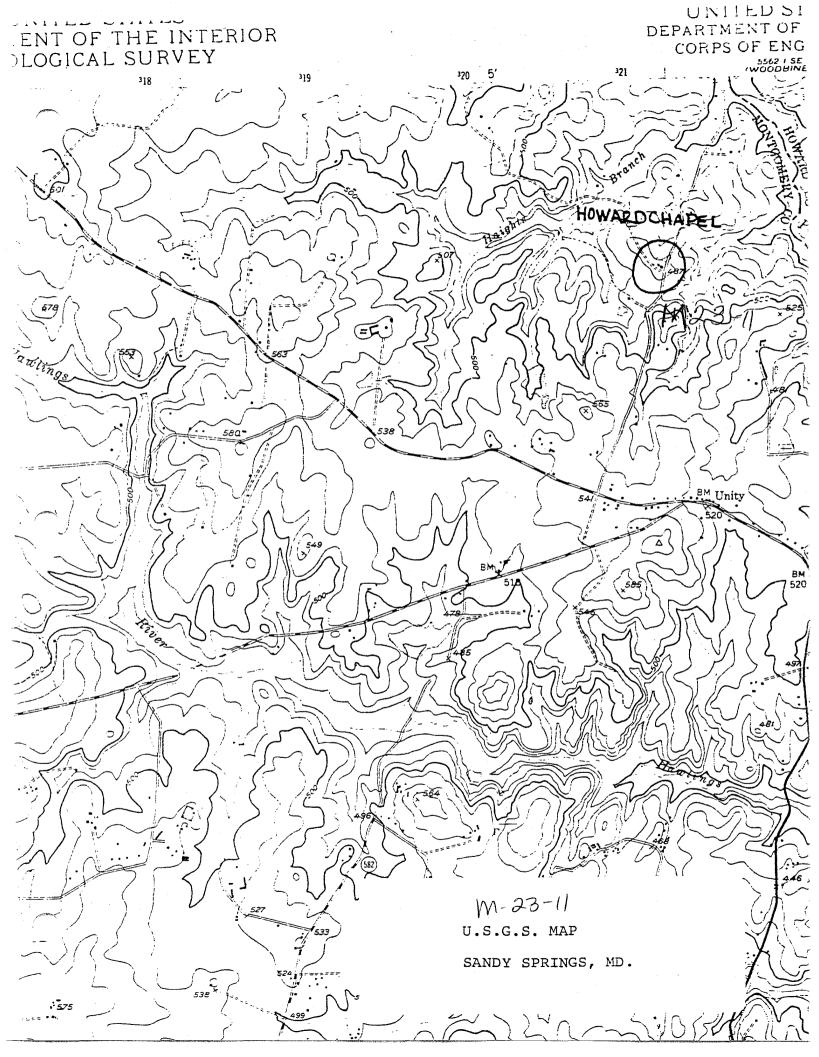
Montgomery Co., MD

C. Mazurek

Dec. 1996

Section 7.1

Howard Chapel was destroyed by an arson fire and no remains are left of the structure. The cemetery is still located on the site with numerous gravestones scattered across the property. A sign along Howard Chapel road denotes the cemetery as "The Burial Ground of the Ancestors of the Original African American Community of Howard Chapel 1862". This site is generally well kept up, with the exception that a number of gravestones are covered by vegetation further back on the property.





HOWARD CHAPEL MONTGOMERY CO., MP C. MAZUREK DRC 96 MD DEPT. OF NATURAL RESOURCES SOUTH VIEW OF RUIN-ON HOWARD CHAM 10F5

# HOWARD CHAPE CEMETERY

ANCES LES THE ORIGINA APPROAN ASCRICAN COMMENT OF HERWARD CHAPES INC.

HOWARD CHAPEL CEMETERY MONTGOMERY (O, M) C. MAZUREK Dec 96 MD DEPT. OF WATURAL RESOURCES 20F5



THE STURE THE ORIGINAL ANCESTURE AMERICAN COMMUNITY AFRICAN AMERICAN CHAPEL 1862 OF HOWARD CHAPEL 1862

HOWARD CHAPEL CEMETERY MONTGOMERY CO., MD C. MAZUREK DRC 96 MD DEPT. OF NATURAL RESOURCES S.E. VIEW OF CEMETERY 3055



HOWARD CHAPEL CEMETERY MONTGOMERY CO., MD C MAZUREK Dec 96 MD DROT, OF NATURAL RESOURCES SIE, VIEW OF TOMBSTONES 40FS



HOWARD CHAPEL CEMETERY MONTGOMGRY CO, MD C. MAZUREK Dec 96 MD DEPT, OF NATURAL RESOURCES S.E. VIEW OF TOMBSTUNES 50-5

Patuxent River S.P.

# INVENTORY FORM FOR STATE HISTORIC SITES SURVEY

1 NAME				
ніsтопіс Howard Chapel		•		
AND/OR COMMON				
AND ON COMMON				
2 LOCATION	I			
STREET & NUMBER				
Northwest cor	ner of Howard Chapel	Road and Elton Fa	rm Road  CONGRESSIONAL DIST	DICT
Unity		VICINITY OF	CONGRESSIONAL DISTI	NIC1
STATE		VIO.N.I. V.	COUNTY	
Maryland			Montgomery	
3 CLASSIFIC	ATION			
CATEGORY	OWNERSHIP	STATUS	PRES	SENT USE
DISTRICT	X PUBLIC	OCCUPIED	AGRICULTURE	MUSEUM
XBUILDING(S)	PRIVATE	X UNOCCUPIED	COMMERCIAL	Xpark; ruin
STRUCTURE	вотн	WORK IN PROGRESS	EDUCATIONAL	PRIVATE RESIDENCE
SITE	PUBLIC ACQUISITION	ACCESSIBLE	ENTERTAINMENT	RELIGIOUS
OBJECT	IN PROCESS	—YES: RESTRICTE₽	GOVERNMENT	SCIENTIFIC
	BEING CONSIDERED	YES: UNRESTRICTED	INDUSTRIAL	_TRANSPORTATION
		X_NO	MILITARY	OTHER:
NAME	F PROPERTY		Telephone #:	
STREET & NUMBER	rtment of Natural Reso	ources	rotophone ".	
Taylor Avenue			the second of th	
CITY, TOWN	and the second	14000	-	zip code
Annapolis		VICINITY OF	Maryla	nd 21401
5 LOCATION	I OF LEGAL DESCR	APTION .	Liber #: 3784	
COURTHOUSE,			Folio #: 460	
REGISTRY OF DEEDS,	ETC. Montgomery Count	y Courthouse		
STREET & NUMBER				
сıту, тоwn Rockville			STATE Maryla	nd
DEDDEGEN		INIC CLIDATENO	riar y ra	iid
6 REPRESEN	ITATION IN EXIST	ING SURVEIS		
DATE		EEDERAL	STATE COUNTY LOCA	
DEPOSITORY FOR		EDEMAL	STATECOUNTYLOCA	<u> </u>
SURVEY RECORDS				•
CITY, TOWN			STATE	· · · · · · · · · · · · · · · · · · ·

\_\_FAIR

#### CONDITION

\_\_UNEXPOSED

\_\_EXCELLENT \_\_DETERIORATED \_\_
\_\_GOOD \_\_X\_RUINS

CHECK ONE

X\_UNALTERED

\_\_ALTERED

CHECK ONE

X\_\_\_ORIGINAL SITE
\_\_MOVED DATE\_\_\_\_\_

## DESCRIBE THE PRESENT AND ORIGINAL (IF KNOWN) PHYSICAL APPEARANCE

Howard Chapel, located on the northwest corner of Howard Chapel and Elton Farm Road is a frame structure with its main entrance on the gable (east) end. A central doorway flanked by window openings and a bell tower characterize this facade. Both the north and south sides are three bays with large window openings. An interior stove flue chimney is located on the south facade.

A cemetery, overgrown, barely discernable, is located to the north of the church.

The church is in ruinous condition, especially in particular the north wall, which is severely bowed.

A one room school house erected by the black community once stood directly across from the chapel. Only the foundations remain today.

PERIOD	AF	REAS OF SIGNIFICANCE CH	IECK AND JUSTIFY BELOW	
PREHISTORIC	_ARCHEOLOGY-PREHISTORIC	COMMUNITY PLANNING	_LANDSCAPE ARCHITECTURE	X.RELIGION
1400-1499	_ARCHEOLOGY-HISTORIC	CONSERVATION	_LAW	SCIENCE
1500-1599	AGRICULTURE	ECONOMICS	LITERATURE	SCULPTURE
1600-1699	XARCHITECTURE	EDUCATION	MILITARY	SOCIAL/HUMANITARIAN
1700-1799	ART	ENGINEERING	MUSIC	THEATER
1800-1899	COMMERCE	EXPLORATION/SETTLEMENT	PHILOSOPHY	TRANSPORTATION
<u>X</u> 1900-	COMMUNICATIONS	INDUSTRY	POLITICS/GOVERNMENT	X OTHER (SPECIFY)
		INVENTION		black history

#### SPECIFIC DATES

#### BUILDER/ARCHITECT

#### STATEMENT OF SIGNIFICANCE

Howard Chapel and the nearby school house were built on land deeded by George Howard to the black community of the area in the latter part of the nineteenth century. For further information on the Howard family see M 23-8 - Gaither/Howard House.

#### RECOMMENDATIONS

The ruinous condition of the Howard Chapel leaves little alternative but to tear it down. It may fall down first. Photographs and information included on the Maryland Historic Sites Inventory survey form is adequate documentation for this structure. Appropriate measures to safeguard the cemetery grounds from further abuse should be effected immediately.

# 9 MAJOR BIBLIOGRAPHICAL REFERENCES

CONTINUÉ ON SEPARATE SHE	EET IF NECESSARY		
10 GEOGRAPHICAL DATA  ACREAGE OF NOMINATED PROPERTY			
Asserted to the second of the			
VERBAL BOUNDARY DESCRIPTION		· · · · · · · · · · · · · · · · · · ·	,
a way spotsaa	₩.		
LIST ALL STATES AND COUNTIES	S FOR PROPERTIES OVERLAPP	ING STATE OR COUNTY BOUNDARIES	
STATE	COUNTY		
STATE	COUNTY		_
11 FORM PREPARED BY			
NAME / TITLE			
Bridget M. Deale, Historic Si	ites Surveyor		
ORGANIZATION		DATE	_
Maryland Historical Trust		August 1979 TELEPHONE	
STREET & NUMBER		TELEPHONE	
21 State Circle		269-2438	
CITY OR TOWN		STATE	
Annapolis	-	Maryland	<del></del>

The Maryland Historic Sites Inventory was officially created by an Act of the Maryland Legislature, to be found in the Annotated Code of Maryland, Article 41, Section 181 KA, 1974 Supplement.

The Survey and Inventory are being prepared for information and record purposes only and do not constitute any infringement of individual property rights.

RETURN TO: Maryland Historical Trust
The Shaw House, 21 State Circle
Annapolis, Maryland 21401
(301) 267-1438

### ACHS SUMMARY FORM

	1.5				
7	Mama:	Howard	Chanel	and	Cemetery
	13 (2111) (2 a	THE CASE CONT. OF	CAT OF IN A THE	Supplied Note	come con 1

- 2. Planning Area/Site Number: 23/11 3. M-NCPPC Atlas Reference: Map 9 G-4
- 4. Address: Northwest Corner of Howard Chapel and Elton Farm Roads, Unity
- 5. Classification Summary

Category building Ownership\_public Public Acquisition N/A Status unoccupied Accessible yes:unrestricted Present use park

Previous Survey Recording M-NCPPC Title and Date: 1976 Inventory of Historical Sites

Federal State x County x Local

6. Date: c. 1900

- 7. Original Owner: George Howard and Howard Chapel Congregation ?
- 8. Apparent Condition

a. deteriorated b. unaltered c. original site

9. Description: This simple frame chapel sits hidden by under growth and forest close to the side of Howard Chapel Road. It is in ruinous condition. It is a one-and-a-half story, one bay by three bay, chapel which faces southeast. The exterior walls have white novelty siding. The southeast elevation has a simple post and lentel opening. All the windows and doors are gone. The gable roof had asbestos shingles. At the southeast end there is a bell coteastride the roof ridge.

10. Significance: The small chapel served the rural black community for the last part of the 19th and the first half of the 20th century.

The land on which the chapel is located was owned by George Howard and his heirs. Howard was a former slave who had gained his freedom by 1857, and was well respected by the community. Although no deed to the congregation from the family could be located, land for the chapel was probably donated by the Howards. They also helped to establish a black school which was located south of the church.

The chapel was used from about 1900 to 1930, and was served by a circuit minister from the Washington Negro Conference. Burials in the cemetery began in 1901 with that of George Howard. Names on tombstones include Howards, Greens, Ishwoods, Simpsons, Gaithers, Fishers, and Nettles. Since 1968 the property has been part of Patuxent State Park.

- Candy Reed 2. Researcher and date researched: Harold E. Radtke, Jr .- 7/79 Arch. Description
  - 12. Compiler: Gail Rothrock 13. Date Compiled: 10/79 14. Designation

Approval

15. Acreage: 2 acres

# INVENTORY FORM FOR STATE HISTORIC SITES SURVEY

NAME				
HISTORIC	Howard Chapel an	d Cemetery		
AND/OR COMMON			r	
LOCATIO	V			\$
STREET & NUMBER	Northwest Corner	of Howard Char	el and Elton Far	m Roads
CITY, TOWN	Unity	VICINITY OF	congressional disti	
STATE [	Maryland	E	county Montgomerv	
CLASSIFIC	CATION			
CATEGORY	OWNERSHIP	STATUS	PRES	SENT USE
DISTRICT X_BUILDING(S)STRUCTURESITEOBJECT	X_PUBLICPRIVATEBOTH PUBLIC ACQUISITIOIN PROCESSBEING CONSIDERED	—OCCUPIED  X_UNOCCUPIED  _WORK IN PROGRESS  ACCESSIBLE  _YES: RESTRICTED  X_YES: UNRESTRICTED  _NO	AGRICULTURECOMMERCIALEDUCATIONALENTERTAINMENTGOVERNMENTINDUSTRIALMILITARY	MUSEUM XPARKPRIVATE RESIDENRELIGIOUSSCIENTIFICTRANSPORTATIONOTHER:
	F PROPERTY			
	t. of Natural Res te of Maryland	ources	Telephone #:	
STREET & NUMBER Tay	lor Avenue			
CITY, TOWN Anna	apolis	VICINITY OF	STATE, : Maryland	zip code 21401
COURTHOUSE.	N OF LEGAL DES		Liber #: 3784 Folio #: 460	
STREET & NUMBER				
CITY, TOWN	Rockville		STATE Marvland	20850
REPRESE	NTATION IN EXIS	STING SURVEY		20070
TITLE M-1	NCPPC Inventory o	f Historical Si	tes	
DATE	1976		. X.STATE X_COUNTYLOCA	L
DEPOSITORY FOR SURVEY RECORDS	Park Historian			
CITY, TOWN	Rockville		state Maryland	20855
			2102720	200))

CONDITION

**CHECK ONE** 

**CHECK ONE** 

\_\_EXCELLENT

GOOD

\_\_FAIR

 $X_{DETERIORATED}$ 

\_\_UNEXPOSED

RUINS

X\_UNALTERED

X\_ORIGINAL SITE

...MOVED

DATE

#### DESCRIBE THE PRESENT AND ORIGINAL (IF KNOWN) PHYSICAL APPEARANCE

This simple frame chapel sits hidden by undergrowth and forest close to the side of Howard Chapel Road. It is in ruinous condition -- the roof has holes in it, the floor is entirely gone and all the windows and doors have been broken or removed.

The chapel is one-and-a-half stories high, one bay across and three bays deep. It has a gable roof and its gable-end faces southeast toward Howard Chapel Road. Its exterior walls have novelty siding. It is built upon a wooden sill directly on the ground, with a low stone footing which runs down the center of the building like a spine. Heavy oak beams run southwest to northeast across the width of the building. At the northwest elevation there is a small pavilion. There are remains of a two-step platform on the inside at the northwest corner which indicate that the pavilion and platform were used as the altar area. There is an exterior stone chimney on the southwest elevation toward the south corner.

The southeast (front) door has a simple post and lintel wooden frame. Two windows surmount the door at the second level. A small bell cote with a gable roof and fish scale shingle sits close to the southeast end at the roof ridge. The gable roof which is in serious disrepair appears to have asbestos covering.

The interior walls, now almost entirely gone, were recently covered by plaster board or sheet rock. The ceiling was lined with decorative metal sheeting.

The overgrown cemetery is on the north side of the building and is surrounded by a black metal fence.

PERIOD	AF	EAS OF SIGNIFICANCE CH	IECK AND JUSTIFY BELOW	
PREHISTORIC	ARCHEOLOGY-PREHISTORIC	COMMUNITY PLANNING	LANDSCAPE ARCHITECTURE	X_RELIGION
1400-1499	ARCHEOLOGY-HISTORIC	CONSERVATION	_LAW	SCIENCE
1500-1599	AGRICULTURE	ECONOMICS	LITERATURE MILITARY	SCULPTURE
1600-1699 1700-1799	ARCHITECTURE	EDUCATIONENGINEERING	. MUSIC	SOCIAL/HUMANITARIAN THEATER
1800-1899	COMMERCE	EXPLORATION/SETTLEMENT	PHILOSOPHY	TRANSPORTATION
X_1900-	COMMUNICATIONS	INDUSTRYINVENTION	POLITICS/GOVERNMENT	X_OTHER (SPECIFY) Local History

SPECIFIC DATES c. 1900

**BUILDER/ARCHITECT** 

#### STATEMENT OF SIGNIFICANCE

This small chapel served the rural black community for the last part of the 19th and the first half of the 20th century.

The land on which the chapel is located was owned by George Howard

The land on which the chapel is located was owned by George Howard and his heirs. Howard was a former slave who had gained his freedom by 1857, and was well respected by the community. Although no deed to the congregation from the family could be located, land for the chapel was probably donated by the Howards. They also helped to establish a black school which was located south of the church.

During the majority of the period during which the chapel was in use, approximately 1900 to 1930, the congregation was part of the Washington egro Conference, a division of the Methodist Episcopal Church to which plack congregations belonged after its formation in 1870. It was served by a circuit minister who shared his time among the several congregations in his assigned area. A circuit minister usually was not assigned to a specific circuit for longer than a few years at a time, due as much to the hardships of the job as to the dictates of the Methodist Episcopal Church.

Members of the congregation included William H. Nettles (an illiterate farm laborer) and his wife Bettie, who could read and write. Harriet & John Howard owned their own house and were literate. In 1900 the Howards had been married 38 years and had 12 living children.

Burials in the adjacent cemetery began in 1901, with that of George -Howard. The most recent burial date legible on a tombstone is that of Fannie Fisher, who died in 1942. Names on tombstones include Howards, Greens, Ishwoods, Simpsons, and Gaithers.

The property was sold by Jacob and Mary Vogel to Leonard and Jene Williams in Parcels. Since 1968 it has been owned by the State of Maryland, and comprises part of Patuxent State Park.

#### FOOTNOTES:

- 1. U.S. Census Records (1900).
- 2. Land Records of Montgomery County, Md., 982/12 (August 18, 1945); 1832/272 (August 24, 1952).

# 9 MAJOR BIBLIOGRAPHICAL REFERENCES

Land Records of Montgomery County, Maryland.
Interviews with Fanny Brown, (926-4551); Maude Taylor, (460-1845); Constantia Sims, Unity, Maryland.
U.S. Census Records.

## CONTINUE ON SEPARATE SHEET IF NECESSARY

## 10 GEOGRAPHICAL DATA

ACREAGE OF NOMINATED PROPERTY Approximately 2 acres

#### VERBAL BOUNDARY DESCRIPTION

On the corner of Howard Chapel and Elton Farm Roads. Delineated by a rectangle of approximately 50 yards north and 100 yards west.

LIST ALL STATES AND COUNTIES FOR PROPERTIES OVERLAPPING STATE OR COUNTY BOUNDARIES

STATE

COUNTY

STATE

COUNTY

# 11 FORM PREPARED BY

NAME/TITLE Harold E. Radtke, Jr.	- - - 	Candy Reed Architectural Description
organization Sugarloaf Regional Trails	0.2	7/79
STREET & NUMBER Box 87		TELEPHONE 926-4510
city or town Dickerson	8	STATE Maryland 20753

The Maryland Historic Sites Inventory was officially created by an Act of the Maryland Legislature, to be found in the Annotated Code of Maryland, Article 41, Section 181 KA, 1974 Supplement.

The Survey and Inventory are being prepared for information and record purposes only and do not constitute any infringement of individual property rights.

RETURN TO: Maryland Historical Trust

The Shaw House, 21 State Circle

Annapolis, Maryland 21401

(301) 267-1438

23/11 Howard Chapel

People Buried in Howard Chapel Cemetery

William H. Nettles
Husband of Bettie Nettles
Died October 14, 1918 - Age 62

Malinda J.
Wife of Daniel W. Green
1847-1924

George Howard
Born 1872
Died 8, 1901 - Age 29 years

Harriet A.
Wife of John H. Howard (August 25, 1839 - May 6, 1923)
February 9, 1843
Died July 31, 1917

Daughter - Christeen Howard Vonce December 11, 1874 Died October 9, 1931

Lucy, Wife of Evan Gaither
Died June 17, 1912 - Age 89 years, 10 months and 7 days

John B. Howard January 19, 1885 Died - May 12, 1920

Fannie Fisher
October 30, 1942 - Age 53

Mildred Simpson
Daughter of Martha Whitney
July 1912 - Age 22 years

Robert Simpson
January 19, 1902 - Age 55 years

Arthur H. Ishwood March 1, 1862 Died October 27, 1915

Waymon Ishwood Son of Arthur and Anna Ishwood September 6, 1890 - January 7, 19--

1605774708 (Se updated form)

### MARYLAND HISTORICAL TRUST WORKSHEET

## NOMINATION FORM for the NATIONAL REGISTER OF HISTORIC PLACES, NATIONAL PARKS SERVICE

-	COMMON:		• • •			
	AND/OR HISTORIC:	ners on the second seco				
	Howard Chap	el			Find at Jay Specific SAP 4 April 1, Nov State Contract Contracts	NAMES OF THE OWNER, TH
2.	LOCATION			*		
	STREET AND NUMBER	and the second of the second o				
	Howard Chap	el Road				model decipores of the party of
	CITY OR TOWN:					
	Brookeville	<b>)</b>		gate and management and design and all and	AND THE PROPERTY OF THE PROPER	KHARAMAN AND STREET
	STATE			COUNTY:		
	<u>Maryland</u>	t tiplig to The stringer to disprint printing of makes printing and printing and printing and the first translation.	d promover produce process quantity to the second state of the sec	Mont	gomery	No. 1-4-1-1-1-1-1-1-1-1-1-1-1-1-1-1-1-1-1-1
3.	CLASSIFICATION				an granden et anderske skelen	
	CATEGORY		OWNERSHIP		STATUS	ACCESSIB
	(Check One)		and the second section of the second			TO THE PU
	District Building	☐ Public	Public Acquisit	ion:	Occupied	Yes:
	Site Structure	E Private	☐ In Pro		☐ Unoccupied	Restricte
	Object	□ Both	☐ Beleg	Cansidered	Preservation wor	
			-	, T	in progress	□ No
	PRESENT USE (Check One or M	lore as Appropriate)	···	***************************************		
	The state of the s		7 Park	1	☐ Transportation	[] Comments
			T Private Reside		Other (Specify)	
	L-1		13-41W			***************************************
	Educational     Mi	litery (	Religious		Vacant	
		,	Religious Scientific		<u>Vacant</u>	Productional distributions desirables and the second
Programmes;	Entertainment Mu	,	Religious Scientific			
4.	OWNER OF PROPERTY	,				
<b>A</b> .	Entertainment Mu	,			<u>Vacant</u>	
4.	OWNER'S NAME:	,			Vacant	
A	OWNER OF PROPERTY	,			Vacant	
A	OWNER'S NAME:  STREET AND NUMBER:	,		- I STATE	Vacant	
<i>A</i>	OWNER'S NAME:	,		STATE:	Vacant	
inaine a	Entertainment ML OWNER OF PROPERTY OWNER'S NAME: STREET AND NUMBER: CITY OR TOWN:	seum [		STATE:	Vacant	
inaine a	Entertainment ML OWNER OF PROPERTY OWNER'S NAME: STREET AND NUMBER: CITY OR TOWN: LOCATION OF LEGAL DESC	RIPTION		STATE:	Vacant	
inaine a	Entertainment ML OWNER OF PROPERTY OWNER'S NAME:  STREET AND NUMBER:  CITY OR TOWN:  LOCATION OF LEGAL DESC	RIPTION DEEDS, ETC:	Scientific	STATE:	Vacant	
iosinov a 4	Entertainment ML OWNER OF PROPERTY OWNER'S NAME: STREET AND NUMBER: CITY OR TOWN: LOCATION OF LEGAL DESC	RIPTION DEEDS, ETC:	Scientific	STATE:	Vacant	
iosinov a 4	Entertainment ML OWNER OF PROPERTY OWNER'S NAME:  STREET AND NUMBER:  CITY OR TOWN:  LOCATION OF LEGAL DESC  COURTHOUSE, REGISTRY OF C  MONTGOMERY	RIPTION DEEDS, ETC:	Scientific	STATE:	Vacant	
iosinov a 4	Entertainment ML OWNER OF PROPERTY OWNER'S NAME:  STREET AND NUMBER:  CITY OR TOWN:  LOCATION OF LEGAL DESC  COURTHOUSE, REGISTRY OF C  MONTGOMERY	RIPTION DEEDS, ETC:	Scientific	STATE:	Vacant	
inaivo e	Entertainment ML OWNER OF PROPERTY OWNER'S NAME:  STREET AND NUMBER:  CITY OR TOWN:  LOCATION OF LEGAL DESC COURTHOUSE, REGISTRY OF C  MONTGOMERY  STREET AND NUMBER:  CITY OR TOWN:	RIPTION DEEDS, ETC:	Scientific	STATE		
inaivo e	Entertainment MA	RIPTION DEEDS, ETC: County Co	Scientific	STATE Mary	land	
	Entertainment MA	RIPTION DEEDS, ETC: County Co	Scientific	STATE Mary	land	
	Entertainment MA	RIPTION DEEDS, ETC: County Co	Scientific	STATE Mary	land	
	CITY OR TOWN:  CITY OR TOWN:  COURTHOUSE, REGISTRY OF COURTHOUSE, REGISTRY OF COURTHOUSE, REGISTRY OF COURTHOUSE, RECISTRY OF COURTHOUSE, RECISTRY OF COURTHOUSE, RECISTRY OF COURTHOUSE, RECISTRY OR TOWN:  ROCKVILLE  CITY OR TOWN:  ROCKVILLE  CITY OR TOWN:  ROCKVILLE  CITY OR TOWN:  ROCKVILLE  TITLE OF SURVEY:	RIPTION DEEDS, ETC: County Co	Scientific	STATE Mary	land	
	CITY OR TOWN:  CITY OR TOWN:  CITY OR TOWN:  COURTHOUSE, REGISTRY OF COURTHOUSE, REGISTRY OF COURTHOUSE, REGISTRY OF COURTHOUSE, REGISTRY OF COURTHOUSE, RECISTRY OF COURTHOUSE, RECISTRY OR TOWN:  ROCKVILLE  TITLE OF SURVEY:  None	RIPTION DEEDS, ETC: County Co	Scientific  Deed (Bo	STATE Mary Ook, & Pg	land . #):	
	CITY OR TOWN:  CITY OR TOWN:  COURTHOUSE, REGISTRY OF COURTHOUSE, REGISTRY OF COURTHOUSE, REGISTRY OF COURTHOUSE, RECISTRY OF COURTHOUSE, RECISTRY OF COURTHOUSE, RECISTRY OF COURTHOUSE, RECISTRY OR TOWN:  ROCKVILLE  CITY OR TOWN:  ROCKVILLE  CITY OR TOWN:  ROCKVILLE  CITY OR TOWN:  ROCKVILLE  TITLE OF SURVEY:	RIPTION DEEDS, ETC: County Co Of Current ING SURVEYS	Scientific	STATE Mary	land . #):	Local
	Entertainment MA	RIPTION DEEDS, ETC: County Co Of Current ING SURVEYS	Scientific  Deed (Bo	STATE Mary Ook, & Pg	land . #):	Local
	Entertainment MA	RIPTION DEEDS, ETC: County Co Of Current ING SURVEYS	Scientific  Deed (Bo	STATE Mary Ook, & Pg	land . #):	Local
	CITY OR TOWN:  CITY OR TOWN:  CITY OR TOWN:  CITY OR TOWN:  LOCATION OF LEGAL DESC  COURTHOUSE, REGISTRY OF C  Montgomery  STREET AND NUMBER:  CITY OR TOWN:  ROCKVILLE  TITLE OF SURVEY:  NONE  DATE OF SURVEY:  DEPOSITORY FOR SURVEY RE	RIPTION DEEDS, ETC: County Co Of Current ING SURVEYS	Scientific  Deed (Bo	STATE Mary Ook, & Pg	land . #):	Local
	CITY OR TOWN:  CITY OR TOWN:  CITY OR TOWN:  CITY OR TOWN:  LOCATION OF LEGAL DESC  COURTHOUSE, REGISTRY OF C  Montgomery  STREET AND NUMBER:  CITY OR TOWN:  ROCKVILLE  TITLE OF SURVEY:  NONE  DATE OF SURVEY:  DEPOSITORY FOR SURVEY RE	RIPTION DEEDS, ETC: County Co Of Current ING SURVEYS	Scientific  Deed (Bo	STATE Mary Ook, & Pg	land . #):	Local

	٤,	ı	١
٠	•		
	r	Ī	Į
	ſ	Ī	1
			-
	2	*	,
	4	¢	,
	•		ł
	;	4	J
	(	-	•
	•	-	)
	•		
	-		•
	C		
	L	•	¥

(Check O	One)
Excellent Good Fair B Deterior	prated Ruins Unexposed
CONDITION (Check One)	(Check One)
Altered Uncitered	☐ Moved 🔞 Original Site

The church is a frame building with a gabled facade. The side walls are three bays with large window openings. Surmounting the roof is a bell tower with a gabled roof. The facade has a central doorway with a transom light and windows at gallery level.

20th Century

Urban Planning

Other (Specity)

☐ 18th Century

19th Century

Political

Science

Religion/Phi-

lesophy

		Architecture Landscope		Sculpture
		Aft Architecture Commerce Literature		Social/Human- itarian
		Communications Military Conservation Music		Theater Transportation
		STATEMENT OF SIGNIFICANCE	****	
	•			
S				
Z				
0				
}				
U				
ox ox				
) june				
107				
2				
*iday				
•				
April 1		Pages		
		Total Control of the		

8. SIGNIFICANCE

PERIOD (Check One or More as Appropriate)

SPECIFIC DATE(S) (If Applicable and Known)

AREAS OF SIGNIFICANCE (Check One or More as Appropriate)

☐ 16th Century

☐ 17th Century

☐ Education

☐ Engineering

industry

Invention

☐ Landscope

Pre-Columbian

15th Century

Prehistoric

Historic

Agriculture

Architecture

Abor iginal

ę	_	
ì	į	1
Ĭ	1	1
•		•
2	Ž	,
	,	
•		۱
-	1	2
(	e e	
(		1
		ı
	-	
(	-	)
4		
ŧ	,	ì

1 1		1							
. :									
			,						
		•							
GEOGR	APHICAL DATA								
	LATITUDE AND LONGITUDE COORDINATES FINING A RECTANGLE LOCATING THE PROPERTY		•	DEFI	LATITUDE AND LONGITUDE COORDINATES  DEFINING THE CENTER POINT OF A PROPERTY  OF LESS THAN TEN ACRES				
DRNER	LATITUDE	LONGITUDE	R		ATITUDE		T	ONGITUI	DE
į	Degrees Minutes Seconds	Degrees Minutes Secon	ds	Degrees	Minutes	Seconds	Degrees	Minutes	Second
NE	O v #		-			<u>-</u> .			
SE	O	• •	•						
SW	9	O .	-	<u> </u>	<del></del>		<u> </u>		
				· ·		<del></del>			
crea	ige Justificat	cion:			\$				
		i i							
	and the second								
	PREPARED BY								
AME AN	ID TITLE:	s Park Hist	ori	an					
Chr.	istopher Owen	s, Park Hist	ori	an			DATE		
Chr.	istopher Owen	s, Park Hist	ori	an			1 .	Nov 7	74
Chr. RGANIZ M-NO	istopher Owen: cation CPPC and Number:		ori	an			1 .		74
Chr: RGANIZ M-NO TREET 878	istopher Owen: ATION CPPC AND NUMBER: 7 Georgia Ave		na fire na manifesta de la composición del composición de la composición de la composición de la composición del composición de la composición de la composición de la composición de la composición del composición de la composición de la composición del composici				1 .		74
Chringaniz M-Notreet 878	istopher Owen  ATION CPPC AND NUMBER: 7 Georgia Ave. TOWN:		na fire na manifesta de la composición del composición de la composición de la composición de la composición del composición de la composición de la composición de la composición de la composición del composición de la composición de la composición del composici	STATE	2] and		1 .		74
Chr. RGANIZ M-NOTREET 878 ITY OR Sil	istopher Owen: ATION CPPC AND NUMBER: 7 Georgia Ave. Town: ver Spring	nue		state Mary	/land		8		74
Chr. RGANIZ M-NO TREET 878 ITY OR Sil	istopher Owen  ATION CPPC AND NUMBER: 7 Georgia Ave. TOWN:	nue		state Mary		Only)	8		74
Chr: RGANIZ M-NO TREET 878 ITY OR Sil	istopher Owen: ATION CPPC AND NUMBER: 7 Georgia Ave. Town: ver Spring te Liaison Off	nue icer Review		Mary (Office		Only)	8		74
Chr: RGANIZ M-NO TREET 878 TV OR Sil	istopher Owen: ATION CPPC AND NUMBER: 7 Georgia Ave. Town: ver Spring	nue icer Review of this prope		Mary (Office		Only)	8		74
Chr: RGANIZ M-NO TREET 878 ITY OR Sil	istopher Owen  CPPC AND NUMBER: 7 Georgia Ave.  TOWN: ver Spring ce Liaison Off  Significance of	nue icer Review of this prope	rty	Mary (Office		Only)	8		74

UNITED STATES UNITED ST TMENT OF THE INTERIOR DEPARTMENT OF EOLOGICAL SURVEY CORPS OF ENG 5562 I SE (WOODBINE 320 Branch HOWARDCHAPET Hawkings BM Unity 549 X M:23-11 U.S.G.S. MAP SANDY SPRINGS, MD. 575



Radtke April 2, 1978 Howard Chapel M:23/11

Side view - North



Radtke

m: 23-11

April 2,1978

Howard Chapel 23/11

Belfry - East

(from Howard Chapel Rd)



Radtke

April 2, 1978

Howard Chapel M: 23/11

Sideview - South

(From Elton Rd)



Radtke Mizz-11

April 2,1978

Howard Chapel 23/11

Side view - South

(from Elton Rd)



Radtke April 2, 1978

Howard Chapel 23/11

Side Wiew - North



April 2,1978 Radthe Howard Chapel 23/11 M: 23-11 Front view - East ( From Howard Chapel Rd)



M:23-11 Radtke

April 2/978 Howard Chapel 23/11-

Buck view - West



Radtke
April 2, 1978

Howard Chapel 23/11 Back view - West




M; 23-11 Radtke April 2, 1978 Howard Chapel 23/11 Coiling (from front door - East)



M: 23-11 Rudtke

April 2, 1978 Howard Chapel 23/11 Sanctuary

(from Front door - Fast)



Radtke April 2,1978

Howard Chapel 23/11 Ceiling from Northwest

window



Radtke

April 2,1978 Howard Chapel 23/11

Cemetery: George E. Howard Tombstone



Radtke

April 2,1978 Howard Chapel 23/11

Cemetery: George E. Howard tombstone



Radtke

April 2, 1978

Howard Chapel 23/11

Cemetery: daughter Christeen Howard Vonce tombstone-

Dec 11, 1874 Oct 19, 1931



Radtke

Cemetery :

April 2, 1978

Howard Chapel 23/11

John B. Howard tombstone

Jan 19, 1885

Died - May 12, 1920



M:23-11

Radtke

April 2,1978 Howard Chapel 23/11 Lucy, wife of Evan Gaither Cemetery: tombstone June 17, 1912 age 89 yrs. 10 mos + 7 days



Radtke M:23-11

April 2,1978

Burkley tombston o in cemetery: North of Howard chapel 23/11



M 23-11; DNR-56

Howard Chapel
west side of Howard Chapel Road
Unity,MD
Patuxent River State Park
N.W. Elevation

BMD; 4/79



NAME HOWARD CHAPEL

EACADE &

PHOTO TAKEN 11/7/24 MOUNTER