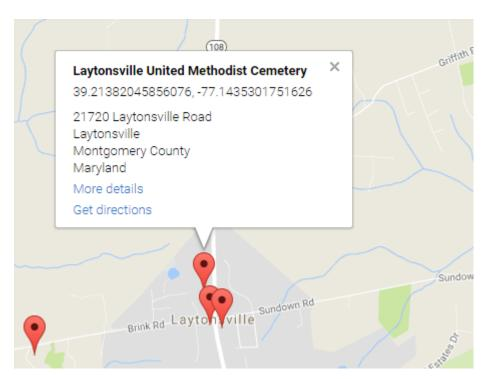
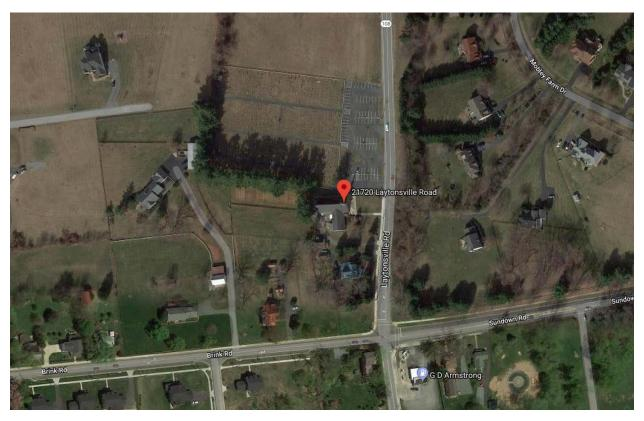


| MONTGOMERY COUNTY CEMETERY INVENTORY REVISITED | | | | | | |
|---|----------------------------------|----------------------------|-------------------------------------|--|--|--|
| BURIAL SITE INFORMATION | | | | | | |
| Name: Laytonsville Methodist Cemetery | | | Inventory ID: 101 | | | |
| Alternate name: Laytonsville United Method | ist Cemetery | | | | | |
| Address: 21720 Laytonsville Road, Layt | onsville | | | | | |
| Website: http://www.stpaullaytonsville.org/ | | | | | | |
| GPS coordinates: Latitude: 39.213697 Longitude: - | | | 5 | | | |
| FindaGrave: https://www.findagrave.com/co | emetery/1963211 | | | | | |
| BURIAL SITE TYPE | | | | | | |
| Category: Religious Commun | ity 🗌 Family | African American | Other: | | | |
| BURIAL SITE EVALUATION | | | | | | |
| Setting/location description: Rural | Urban 🛭 Subur | ban 🗌 Wooded 🔲 | Other: | | | |
| General condition (See conditions sheet): | Excellent | Good | ☐ Poor ☐ None | | | |
| Is there a formal entrance? X Yes |] No | Accessibility: Inacc | cessible By foot By car | | | |
| Is cemetery active (recent burials)? X Yes | | | | | | |
| Is cemetery being maintained? X Yes | Minimal No | (If yes, note caretaker's | name below) | | | |
| Are there visible markers? Yes No | Approximate nu burials/visible m | | Date ranges: 1859–2018 | | | |
| Description: (markers, materials, arrangement | ent, landscaping/vege | tation, fence, paths and | roads, etc.) | | | |
| 3-acre cemetery surrounded by post a | and rail composite | fence on the south, ea | ast, and north. Chain link on west. | | | |
| All graves face east | | | | | | |
| Surrounded by mature pine trees on t | he south and west | perimeter | | | | |
| | | | | | | |
| BURIAL SITE CONTACT | | | | | | |
| Name: St. Paul United Methodist Churc | h Cemetery | | | | | |
| Relationship to burial site: Owner | | Advocacy contact: StF | Paul208@aol.com | | | |
| Address: 21720 Laytonsville Road | | | Phone: | | | |
| City: Laytonsville | State: MD | | ZIP Code: 20882 | | | |
| | BURIAL SIT | E SURVEYOR | | | | |
| Name: Jeff Miller | Survey Date: 4/22 | 2/2018 | Time spent: 10 min | | | |
| Address: | , , | | Phone: | | | |
| Email: | | | | | | |
| Photographer: Jeff Miller | | | | | | |
| | COMI | MENTS | | | | |
| Suggestions for follow-up: | | | | | | |
| N/A | | | | | | |
| | | | | | | |
| Safety issues, invasive vegetation removal, for | ence removal/restora | tion, signage, trash, eros | sion, vandalism: | | | |
| Safety issues, invasive vegetation removal, fence removal/restoration, signage, trash, erosion, vandalism: N/A | | | | | | |
| | | | | | | |
| Anything of significance about this cemetery? | | | | | | |
| N/A | | | | | | |
| | | | | | | |
| SOURCES | | | | | | |
| Cite sources used and resources available: | | | | | | |
| N/A | | | | | | |
| | | | | | | |









Montgomery County Cemetery Inventory Photograph Log

| Cemetery Name: Laytonsville Methodist Cemetery | | Inventory ID: 101 | | |
|--|-----------|---|--|--|
| Photographer: Jeff Miller | | Date: 4/22/2018 | | |
| Time | Photo No. | Description and direction you are facing (Ex: detail of wall around Carr plot facing North) | | |
| 4:00 pm | 1 | Approach to cemetery from Laytonsville Rd (108), facing west | | |
| | 2 | Cemetery sign monument | | |
| I | 3 | Main road through middle of cemetery, facing west | | |
| [| 4 | Panoramic from west to north to east | | |
| 1 | 5 | Panoramic from east to south to west | | |
| | 6 | Older section in back southwest corner | | |
| 4:10 pm | 7 | Newer section on the north side | | |




1. Approach to cemetery from Laytonsville Rd (108), facing west





2. Cemetery sign monument



3. Main road through middle of cemetery, facing west






4. Panoramic from west to north to east



5. Panoramic from east to south to west



6. Older section in back southwest corner





7. Newer section on the north side