ACHS SUMMARY FORM

M:23-98-3 (date entered 5-12-80)

	⊥.	Name: St. John's Episcopal Church	
_	2.	Planning Area/Site Number: 23/98/3	3. M-NCPPC Atlas Reference:
-		Address: 3427 Olney-Laytonsville Road Olney, MD 20832 Classification Summary	
		Category building Ownership private Public Acquisition N/A Status occupied Accessible yes; restricted Present use religious	Previous Survey Recording MNCPPC Title and Date:Historic Sites Inventory 1976 Federal
ŗ	6.	Date: 1842, 1910, 1979 7. Orig	inal Owner:
	8.	Apparent Condition	
-		a. excellent b. altered	c. moved 1910

9. Description: This three bay by three bay, two-and-a-half story frame, L-shape house is now being used as offices. The house has white clapboarded exterior walls and at the gabled ends, staggered butt shingles. The north-east (front) porch wraps around to the southeast elevation. It has a flat roof supported by seven columns. The northeast door is set into a projecting pavilion. There are one-over-one double-hung windows throughout the house. At the southwest and northeast gable ends there are nine light casement windows. There is a two story bay window on the southeast elevation. On the northwest elevation there is a two story projecting pavilion at the second and third levels. The house has a hipped roof with cross gables covered by pressed metal roofing.

10. Significance: St. John's Episcopal Church is the oldest Episcopal Church building in continuous use in Montgomery County. It was established at Mechanicsburg, now Olney, Maryland in 1842, and is one of only two historic structures remaining at the crossroads. The Church was organized as a separate congregation within St. Bartholomew's Parish, Laytonsville, and at first shared its Rector with that Church and Christ Church of Prince George Parish in Rockville. The Church was established because the great distances between churches deprived many members of regular attendance.

It is known that work began on the Church in 1842 and was completed, paid for and consecrated in 1845, although church records 1842-1910 were destroyed by fire. In 1910 the Church building was moved from its location in the cemetery to its present site facing Route 108 (Olney-Laytonsville Road) with the entrance to the property on this road. At that time the building was enlarged, retaining the original frame building. At present, 1979, the Church building is again being enlarged but continues to retain the original building and the bell tower added in 1910.

Florence K. Wesp/Candy Reed - Arch. Description Researcher and date researched: Florence K. Wesp Oct. 1979

12. Compiler: Gail Rothrock

13. Date Compiled: 10/79 14. Designation Approval

15. Acreage: 1.24 acres

MARYLAND HISTORICAL TRUST

M: 23/98/3 Olney H.D. MAGI#

INVENTORY FORM FOR STATE HISTORIC SITES SURVEY

NAME				
HISTORIC St.	John's Episcopal	. Church		
AND/OR COMMON			<u></u>	<u></u>
	•			
LOCATION	4		and the second se	
STREET & NUMBER	3427 Olney-Layto	onsville Road		
CITY, TOWN	Olney		CONGRESSIONAL DISTR	ICT
STATE	Maryland		COUNTY Montgomery	
CLASSIFIC				
	AHON			
CATEGORY	OWNERSHIP	STATUS	PRES	ENTUSE
DISTRICT	PUBLIC	XOCCUPIED	AGRICULTURE	MUSEUM
XBUILDING(S)			COMMERCIAL	PARK
STRUCTURE	вотн	WORK IN PROGRESS	EDUCATIONAL	PRIVATE RESID
SITE	PUBLIC ACQUISITION	ACCESSIBLE	ENTERTAINMENT	X.RELIGIOUS
OBJECT	IN PROCESS	YES: RESTRICTED	GOVERNMENT	SCIENTIFIC
	BEING CONSIDERED	YES: UNRESTRICTED	INDUSTRIAL	TRANSPORTAT
		NO	MILITARY	OTHER:
OWNER OF	PROPERTV			×
NAME	F PROPERTY John's Church		Telephone #: 77	4-6999
NAME St. 2 STREET & NUMBER	John's Church	e Road	Telephone #: 77	4-6999
NAME St. 3 STREET & NUMBER 3427	John's Church	.e Road	· · · ·	· · · · · · · · · · · · · · · · · · ·
NAME STREET & NUMBER 3427 CITY, TOWN	John's Church Olney-Laytonsvill	e Road	STATE , Z	ip code
NAME STREET & NUMBER 3427 CITY, TOWN 01ney	John's Church Olney-Laytonsvill		STATE, Z Maryland	· · · · · · · · · · · · · · · · · · ·
NAME STREET & NUMBER 3427 CITY. TOWN Olney	John's Church Olney-Laytonsvill		state, z Maryland Liber #: STS 1	ip code
NAME STREET & NUMBER 3427 CITY. TOWN Olney LOCATION COURTHOUSE.	John's Church Olney-Laytonsvill O F LEGAL DESCI	_ VICINITY OF	STATE, Z Maryland	ip code
NAME STREET & NUMBER 3427 CITY. TOWN Olney LOCATION COURTHOUSE.	John's Church Olney-Laytonsvill	_ VICINITY OF	state, z <u>Maryland</u> Liber #: STS 1	ip code
NAME STREET & NUMBER 3427 CITY, TOWN Olney LOCATION COURTHOUSE REGISTRY OF DEEDS,	John's Church Olney-Laytonsvill O F LEGAL DESCI	_ VICINITY OF	state, z Maryland Liber #: STS 1 Folio #: 433 state	ip code 20832
NAME STREET & NUMBER 3 ¹ +27 CITY, TOWN Olney LOCATION COURTHOUSE. REGISTRY OF DEEDS, STREET & NUMBER CITY, TOWN	John's Church Olney-Laytonsvill V J OF LEGAL DESCI ETC. Montgomery Cour Rockville	<u>vicinity of</u> RIPTION aty Courthouse	STATE, Z Maryland Liber #: STS 1 Folio #: 433 STATE Maryland	ip code
NAME STREET & NUMBER 3 ¹ +27 CITY, TOWN Olney LOCATION COURTHOUSE. REGISTRY OF DEEDS, STREET & NUMBER CITY, TOWN	John's Church Olney-Laytonsvill O F LEGAL DESCI	<u>vicinity of</u> RIPTION aty Courthouse	STATE, Z Maryland Liber #: STS 1 Folio #: 433 STATE Maryland	ip code 20832
NAME STREET & NUMBER 3 ¹ +27 CITY, TOWN Olney LOCATION COURTHOUSE. REGISTRY OF DEEDS. STREET & NUMBER CITY, TOWN REPRESEN TITLE	John's Church Olney-Laytonsvill OF LEGAL DESCI TOF LEGAL DESCI TATION IN EXIST	VICINITY OF RIPTION aty Courthouse	STATE, Z Maryland Liber #: STS 1 Folio #: 433 STATE Maryland	ip code 20832
NAME STREET & NUMBER 3427 CITY, TOWN Olney LOCATION COURTHOUSE. REGISTRY OF DEEDS, STREET & NUMBER CITY, TOWN REPRESEN TITLE M-N	John's Church Olney-Laytonsvill V J OF LEGAL DESCI ETC. Montgomery Cour Rockville	VICINITY OF RIPTION aty Courthouse	STATE, Z Maryland Liber #: STS 1 Folio #: 433 STATE Maryland	ip code 20832
NAME STREET & NUMBER 3 ¹ +27 CITY, TOWN Olney LOCATION COURTHOUSE. REGISTRY OF DEEDS. STREET & NUMBER CITY, TOWN REPRESEN TITLE	John's Church Olney-Laytonsvill OF LEGAL DESCI TOF LEGAL DESCI TATION IN EXIST	VICINITY OF RIPTION aty Courthouse TING SURVEYS Historical Si	STATE, Z Maryland Liber #: STS 1 Folio #: 433 STATE Maryland	ip code 20832 20850
NAME STREET & NUMBER 3427 CITY, TOWN Olney LOCATION COURTHOUSE. REGISTRY OF DEEDS, STREET & NUMBER CITY, TOWN REPRESEN TITLE M-N	John's Church Olney-Laytonsvill OF LEGAL DESCI TOF LEGAL DESCI Nontgomery Cour Rockville TATION IN EXIST NCPPC Inventory of 1976	VICINITY OF RIPTION aty Courthouse 'ING SURVEYS 'Historical Si FEDERAL	STATE, Z Maryland Liber #: STS 1 Folio #: 433 STATE Maryland	ip code 20832 20850
NAME STREET & NUMBER 3427 CITY. TOWN Olney LOCATION COURTHOUSE. REGISTRY OF DEEDS. STREET & NUMBER CITY. TOWN REPRESEN TITLE M-N DATE DEPOSITORY FOR	John's Church Olney-Laytonsvill OF LEGAL DESCI TOF LEGAL DESCI Montgomery Cour Rockville TATION IN EXIST	VICINITY OF RIPTION aty Courthouse 'ING SURVEYS 'Historical Si FEDERAL	STATE, Z Maryland Liber #: STS 1 Folio #: 433 STATE Maryland	ip code 20832 20850

7 DESCRIPTION

CON	DITION	CHECK ONE	CHECK ONE
X_EXCELLENT GOOD FAIR	DETERIORATED RUINS UNEXPOSED	UNALTERED	_ORIGINAL SITE Xmoved date_1910_

DESCRIBE THE PRESENT AND ORIGINAL (IF KNOWN) PHYSICAL APPEARANCE

This three bay by four bay, one-and-a-half story church faces south. Built on fieldstone foundations, this wooden frame church has beige stucco exterior walls. There is a three story bell tower on the south elevation. Three poured concrete steps, flanked by wrought iron handrails, lead to the double wooden paneled doors surmounted by a stained glass tympanum window set into the base of the tower. The east and west elevations, first level, of the tower have lancet windows (presently removed as part of the construction work underway at the time of inspection). At the second level, on east, south, and west elevations, there are round windows. At the third level of the tower, a large iron bell is enclosed on all four elevations by triple lancet openings. The tower has a low hipped roof surmounted by a golden cross.

The church has one-over-one double-hung stained glass lancet windows. The gable roof is covered by diamond-shaped black asbestos shingles. The cornice line is boxed and returned. There is an exterior stuccoed stove chimney on the east elevation.

The construction work going on at the time of inspection involved the removal of the north elevation. The church is being enlarged at the north end.

St. John's Church when built in 1842 was a frame building with fou windows on each side. It is of "barn" construction of native timbers. It was moved on rollers by mule team from within the cemetery to its present location in 1910. Additions were then made at each end of the original building including a recessed chancel, sacristy and Dutch bell tower. The Church is now stuccoed, modified Gothic. The present renovation of the Church building will enlarge the building by the addition of a wing across the back of the original building so that it forms a "T" and is joined to the parish hall by a glass enclosed entryway. The building continues to incorporate the original building as the main portion of the Church and retains the bell tower added in 1910.

CONTINUE ON SEPARATE SHEET IF NECESSARY

8 SIGNIFICANCE

PERIOD	AR	EAS OF SIGNIFICANCE CH	ECK AND JUSTIFY BELOW	
PREHISTORIC	ARCHEOLOGY-PREHISTORIC	COMMUNITY PLANNING	LANDSCAPE ARCHITECTURE	ZRELIGION
1400-1499	ARCHEOLOGY-HISTORIC	CONSERVATION	LAW	SCIENCE
	AGRICULTURE	ECONOMICS	LITERATURE	SCULPTURE
1600-1699	ARCHITECTURE	EDUCATION	MILITARY	SOCIAL/HUMANITARIAN
1700-1799	ART	ENGINEERING	MUSIC	THEATER
<u>X</u> _1800-1899	COMMERCE	EXPLORATION/SETTLEMENT	PHILOSOPHY	TRANSPORTATION
<u>X</u> _1900-	COMMUNICATIONS	INDUSTRY	POLITICS/GOVERNMENT	OTHER (SPECIFY)
		INVENTION		

SPECIFIC DATES 1842, 1910, 1979

BUILDER/ARCHITECT

M:23-98-3

STATEMENT OF SIGNIFICANCE

St. John's Episcopal Church is the oldest Episcopal Church building in continuous use in Montgomery County.¹ It was established at Mechanicsburg, now Olney, Maryland in 1842, and is one of only two historic structures remaining at that crossroads. The Church was organized as a separate congregation within St. Bartholomew's Parish, Laytonsville, and at first shared its Rector with that Church and Christ Church of Prince George Parish in Rockville. The Church was established because the great distances between churches deprived many members of regular attendance. A Vestry was "elected and constituted -- under the law of said State

A Vestry was "elected and constituted -- under the law of said State proposed in 1802".² The Vestry of St. John's Church, Montgomery County, a body Corporate duly incorporated" included Richard Holmes, William B. Magruder, Thomas J. Bowie, E. John Hall, Enoch B. Hutton, Remus Riggs, Ephraim Gaither and John M. Darby, landowners in the area. Ignatus Waters and his wife Eliza gave 1.24 acres of land, part of a

Ignatus Waters and his wife Eliza gave 1.24 acres of land, part of a tract called "Charles and Benjamin".³ A right of way for use as a road from the northeast corner of the property to the Washington-Brookeville Turnpike, now Route 97 (Georgia Avenue) is a part of the tract and was the original entrance to the property. It is still kept open.

It is known that work began on the Church in 1842 and was completed, paid for and consecrated in 1845 although church records 1842-1910 were destroyed by fire. In 1910 the Church building was moved from its location in the cemetery to its present site facing Route 108 (Olney-Laytonsville Road) with the entrance to the property on this road. At that time the building was enlarged, retaining the original frame building. At present, 1979, the Church building is again being enlarged but continues to retain the original building and the bell tower added in 1910.

The Church grounds have been expanded over the years by land given or purchased so that there are approximately ten acres on which are located a parish hall, parish day school, and custodian's house in addition to the Church and cemetery.

FOOTNOTE:

- 1. Land Records of Montgomery County, Md., STS 1/116 (May 9, 1845); St. John's Church Pamphlet -- 100th Anniversary.
- —. Land Records, op. cit., STS 1/433 (January 23, 1840).

3. Ibid.

CONTINUE ON SEPARATE SHEET IF NECESSARY

9 MAJOR BIBLIOGRAPHICAL REFERENCES

Land Records of Montgomery County, Md. 100th and 125th Anniversary Pamphlets of St. John's Church. Official Records of St. John's Church.

CONTINUE ON SEPARATE SHEET IF NECESSARY

10GEOGRAPHICAL DATA

1.24 acres ACREAGE OF NOMINATED PROPERTY

VERBAL BOUNDARY DESCRIPTION

Beginning to include the same at point on North edge of the County Road leading from Olney to Laytonsville, said point being at the end of sixteen feet on the second line of a conveyance of seventy-five and one-half acres of land -- and running thence, with said second line, North forty-four degress West, two hundred and forty-two and seventy-one hundredths feet to the end of the first line of School House lot, etc. -- Liber 212-451 (May 24, 1910).

, STAT	re coun	ΓΥ
STAT	re coun	TY
11 F O	RM PREPARED BY	Florence K. Wesp/
NAME	TITLE Florence K. Wesp	Candy Reed
	Parish Secretary & Historian	Architectural Description
ORGAN	NIZATION	DATE
a *	Sugarloaf Regional Trails	October 1979
STREET	T & NUMBER	TELEPHONE
	Box 87	926-4510
CITY O	R TOWN	STATE
•	Dickerson	Marvland 20753

The Maryland Historic Sites Inventory was officially created by an Act of the Maryland Legislature, to be found in the Annotated Code of Maryland, Article 41, Section 181 KA, 1974 Supplement.

The Survey and Inventory are being prepared for information and record purposes only and do not constitute any infringement of individual property rights.

RETURN TO: Maryland Historical Trust The Shaw House, 21 State Circle Annapolis, Maryland 21401 (301) 267-1438

ç		M:23-98-3
1.	Name: St. John's Episcopal Church	
2.	Planning Area/Site Number: 23/98/3	3. M-NCPPC Atlas Reference:
	Address: 3427 Olney-Laytonsville Road Olney, MD 20832	
5.	Classification Summary .	
	Category building Ownership private Public Acquisition N/A Status occupied Accessible vest restricted Present use religious	Previous Survey Recording <u>MNCPPC</u> Title and Date:Historic Sites Inventory 1976 FederalState_xCounty_x_Local
6.	Date: 1842, 1910, 1979 7. Orig	inal Owner:
8.	Apparent Condition	
	a. excellent b. altered	c. moved 1910
-	 In the second sec	

10. Significance: St. John's Episcopal Church is the oldest Episcopal Church building in continuous use in Montgomery County. It was established at Mechanicsburg, now Olney, Maryland in 1842, and is one of only two historic structures remaining at the crossroads. The Church was organized as a separate congregation within St. Bartholomew's Parish, Laytonsville, and at first shared its Rector with that Church and Christ Church of Prince George Parish in Rockville. The Church was established because the great distances between churches deprived many members of regular attendance.

It is known that work began on the Church in 1842 and was completed, paid for and consecrated in 1845, although church records 1842-1910 were destroyed by fire. In 1910 the Church building was moved from its location in the cemetery to its present site facing Route 108 (Olney-Laytonsville Road) with the entrance to the property on this road. At that time the building was enlarged, retaining the original frame building. At present, 1979, the Church building is again being enlarged but continues to retain the original building and the bell tower added in 1910.

Florence K. Wesp/Candy Reed - Arch. Description

12. Compiler: Gail Rothrock

13. Date Compiled: 10/79 14. Designation
15. Acreage: 1.24 acres

MARYLAND HISTORICAL TRUST

M: 23/98/3 Olney H.D. MAGI#

INVENTORY FORM FOR STATE HISTORIC SITES SURVEY

NAME	-	₩ * '		
HISTORIC				• •
St.	John's Episco	opal Church	•	•
AND/OR COMMON				•
LOCATION	•	en e		بر المراجع الم محمد المراجع ال
STREET & NUMBER	3427 Olney-La	aytonsville Road		
CITY_TOWN	Olney		CONGRESSIONAL DISTR	ICT
STATE	Maryland	•	COUNTY Montgomery	
CLASSIFIC	ATION			•
CATEGORY	OWNERSHIP	STATUS	PRES	ENTUSE
DISTRICT		-XDCCUPIED	AGRICULTURE	MUSEUM
CBUILDING(S)	SPRIVATE	_UNOCCUPIED	COMMERCIAL	PARK
STRUCTURE	BOTH	WORK IN PROGRESS	EDUCATIONAL	PRIVATE RESIDE
SITE	PUBLIC ACQUISIT	TION ACCESSIBLE	ENTERTAINMENT	XRELIGIOUS
OBJECT	IN PROCESS	- TYES: RESTRICTED	GOVERNMENT	SCIENTIFIC
	BEING CONSIDERED	YES: UNRESTRICTED	_INDUSTRIAL	TRANSPORTATI
Iouara or		NO	MILITARY	OTHER:
NAME	PROPERTY	NO	****	
NAME St. STREET & NUMBER	John's Church		_MIUTARY Telephone #: 77	
NAME St. STREET & NUMBER			Telephone #: 77	4-6999
NAME St. STREET & NUMBER - 3427 CITY. TOWN	John's Church Ölney-Laytonsv	ville Road	Telephone #: 77 STATE, Z	4-6999 1p code
NAME STREET & NUMBER - 3427 CITY. TOWN Olney	John's Church Ölney-Laytonst	Ville Road	Telephone #: 77 STATE, Z	4-6999
NAME STREET & NUMBER - 3427 CITY. TOWN Olney	John's Church Ölney-Laytonst	Ville Road	Telephone #: 77 STATE, Z Maryland	4-6999 1p code
NAME STREET & NUMBER 31427 GTY. TOWN 01net LOCATION	John's Church Ölney-Laytonsv	Ville Road	Telephone #: 77 STATE, Z Maryland Liber #: STS 1	4-6999 1p code
NAME STREET & NUMBER 3427 CITY. TOWN 01ne LOCATION COURTHOUSE.	John's Church Ölney-Laytonsv OF LEGAL DE	Ville Road SCRIPTION	Telephone #: 77 STATE, Z Maryland Liber #: STS 1 Folio #: ¹ 433	4-6999 1p code
NAME STREET & NUMBER 3427 CITY. TOWN 01ne LOCATION COURTHOUSE.	John's Church Ölney-Laytonsv OF LEGAL DE	Ville Road	Telephone #: 77 STATE, Z Maryland Liber #: STS 1 Folio #: ¹ 433	4-6999 1p code
NAME STREET & NUMBER - 3427 CITY. TOWN Olney LOCATION COURTHOUSE. REGISTRY OF DEEDS.	John's Church Ölney-Laytonsv OF LEGAL DE	Ville Road SCRIPTION	Telephone #: 77 STATE, Z Maryland Liber #: STS 1 Folio #: 433 STATE	4-6999 1p code 20832
NAME STREET & NUMBER 31427 CITY. TOWN 01net LOCATION COURTHOUSE. REGISTRY OF DEEDS. STREET & NUMBER CITY. TOWN	John's Church Ölney-Laytonsv V J OF LEGAL DE ETC Montgomery (Rockville	ville Road SCRIPTION County Courthouse	Telephone #: 77 STATE, Z Maryland Liber #: STS 1 Folio #: ¹ 433 STATE Maryland	4-6999 1p code
NAME STREET & NUMBER 31427 CITY. TOWN 01net LOCATION COURTHOUSE. REGISTRY OF DEEDS. STREET & NUMBER CITY. TOWN	John's Church Ölney-Laytonsv V J OF LEGAL DE ETC Montgomery (Rockville	Ville Road SCRIPTION	Telephone #: 77 STATE, Z Maryland Liber #: STS 1 Folio #: ¹ 433 STATE Maryland	4-6999 1p code 20832
NAME STREET & NUMBER 31427 GITY. TOWN 01net LOCATION COURTHOUSE. REGISTRY OF. DEEDS. STREET & NUMBER CITY. TOWN REPRESEN	John's Church Ölney-Laytonsv V J OF LEGAL DE ETC Montgomery (Rockville	ville Road SCRIPTION County Courthouse	Telephone #: 77 STATE, Z Maryland Liber #: STS 1 Folio #: ¹ 433 STATE Maryland	4-6999 1p code 20832
NAME STREET & NUMBER 31427 CITY. TOWN 01net LOCATION COURTHOUSE. REGISTRY OF DEEDS. STREET & NUMBER CITY. TOWN REPRESEN TITLE	John's Church Ölney-Laytonsv V I OF LEGAL DE FTC. Montgomery (Rockville TATION IN EX	ville Road SCRIPTION County Courthouse	Telephone #: 77 STATE, Z Maryland Liber #: STS 1 Folio #: 433 State Maryland S	4-6999 1p code 20832
NAME STREET & NUMBER 31427 CITY. TOWN 01net LOCATION COURTHOUSE. REGISTRY OF DEEDS. STREET & NUMBER CITY. TOWN REPRESEN TITLE	John's Church Ölney-Laytonsv V I OF LEGAL DE FTC. Montgomery (Rockville TATION IN EX	ville Road 	Telephone #: 77 STATE, Z Maryland Liber #: STS 1 Folio #: 433 State Maryland S	4-6999 1p code 20832 20850
NAME STREET & NUMBER 3427 CITY. TOWN Olney LOCATION COURTHOUSE. REGISTRY OF DEEDS. STREET & NUMBER CITY. TOWN REPRESEN TITLE M-I DATE DEPOSITORY FOR	John's Church Ölney-Laytonsv JOF LEGAL DE ETC Montgomery (Rockville TATION IN EX NCPPC Inventory 1976	ville Road vicinity of SCRIPTION County Courthouse KISTING SURVEYS y of Historical S FEDERAL	Telephone #: 77 STATE, Z Maryland Liber #: STS 1 Folio #: ¹ 433 State Maryland S ites	4-6999 1p code 20832 20850
NAME STREET & NUMBER - 3427 CITY. TOWN Olney LOCATION COURTHOUSE. REGISTRY OF DEEDS. STREET & NUMBER CITY. TOWN REPRESEN TITLE M-1 DATE DEPOSITORY FOR SURVEY RECORDS	John's Church Ölney-Laytonsv J OF LEGAL DE FTC Montgomery (Rockville TATION IN EX	ville Road vicinity of SCRIPTION County Courthouse KISTING SURVEYS y of Historical S FEDERAL	Telephone #: 77 STATE, Z Maryland Liber #: STS 1 Folio #: 433 State Maryland S ites Lites Lites	4-6999 1p code 20832 20850
NAME STREET & NUMBER 3427 CITY. TOWN Olney LOCATION COURTHOUSE. REGISTRY OF DEEDS. STREET & NUMBER CITY. TOWN REPRESEN TITLE M-I DATE DEPOSITORY FOR	John's Church Ölney-Laytonsv JOF LEGAL DE ETC Montgomery (Rockville TATION IN EX NCPPC Inventory 1976	ville Road vicinity of SCRIPTION County Courthouse KISTING SURVEYS y of Historical S FEDERAL	Telephone #: 77 STATE, Z Maryland Liber #: STS 1 Folio #: ¹ 433 State Maryland S ites	4-6999 1p code 20832 20850

'n.

.

8 SIGNIFICANCE

PERIOD	AR	EAS OF SIGNIFICANCE CH		
-PREHISTORIC	ARCHEOLOGY-PREHISTORIC.	-COMMUNITY PLANNING	LANDSCAPE ARCHITECTURE	ZRELIGION
	ARCHEOLOGY-HISTORIC	CONSERVATION	LAW ·	-SCIENCE
	AGRICULTURE	ECONOMICS	LITERATURE	SCULPTURE
1600-1699	ARCHITECTURE	EDUCATION	MILITARY	SOCIAL/HUMANITARIAN
_1700-1799	ART	ENGINEERING	_MUSIC	THEATER
X.1800-1899	COMMERCE	EXPLORATION/SETTLEMENT	PHILOSOPHY	_TRANSPORTATION
X .1900-	COMMUNICATIONS	LINDUSTRY	POUTICS/GOVERNMENT	OTHER (SPECIFY)
•	•	JNVENTION	• and the second	

SPECIFIC DATES 1842, 1910, 1979

BUILDER/ARCHITECT

STATEMENT OF SIGNIFICANCE

St. John's Episcopal Church is the oldest Episcopal Church building in continuous use in Montgomery County.¹ It was established at Mechanicsburg, now Olney, Maryland in 1842, and is one of only two historic structures remaining at that crossroads. The Church was organized as a separate congregation within St. Bartholomew's Parish, Laytonsville, and at first shared its Rector with that Church and Christ Church of Prince George Parish in Rockville. The Church was established because the great distances between churches deprived many members of regular attendance.

A Vestry was "elected and constituted -- under the law of said State proposed in 1802".² The Vestry of St. John's Church, Montgomery County, "a body Corporate duly incorporated" included Richard Holmes, William B. Magruder, Thomas J. Bowie, E. John Hall, Enoch B. Hutton, Remus Riggs, Ephraim Gaither and John M. Darby, landowners in the area.

Ephraim Gaither and John M. Darby, landowners in the area. Ignatus Waters and his wife Eliza gave 1.24 acres of land, part of a tract called "Charles and Benjamin". A right of way for use as a road from the northeast corner of the property to the Washington-Brookeville Turnpike, now Route 97 (Georgia Avenue) is a part of the tract and was the original entrance to the property. It is still kept open.

original entrance to the property. It is still kept open. It is known that work began on the Church in 1842 and was completed, paid for and consecrated in 1845 although church records 1842-1910 were destroyed by fire. In 1910 the Church building was moved from its location in the cemetery to its present site facing Route 108 (Olney-Laytonsville Road) with the entrance to the property on this road. At that time the building was enlarged, retaining the original frame building At present, 1979, the Church building is again being enlarged but continue to retain the original building and the bell tower added in 1910.

The Church grounds have been expanded over the years by land given or purchased so that there are approximately ten acres on which are located a parish hall, parish day school, and custodian's house in addition to the Church and cemetery.

FOOTNOTE:

- 1. Land Records of Montgomery County, Md., STS I/116 (May 9, 1845); St. John's Church Pamphlet -- 100th Anniversary.
- 2. Land Records, op. cit., STS 1/433 (January 23, 1840).
- 3. Ibid.

CONTINUE ON SEPARATE SHEET IF NECESSARY

H:23-98-2

9 MAJOR BIBLIOGRAPHICAL REFERENCES

Land Records of Montgomery County, Md. 100th and 125th Anniversary Pamphlets of St. John's Church. Official Records of St. John's Church.

CONTINUE ON SEPARATE SHEET IF NECESSARY

10 GEOGRAPHICAL DATA

ACREAGE OF NOMINATED PROPERTY _____ 1.24 acres

VERBAL BOUNDARY DESCRIPTION

STATE

STATE

Beginning to include the same at point on North edge of the County Road leading from Olney to Laytonsville, said point being at the end of sixteer feet on the second line of a conveyance of seventy-five and one-half acres of land -- and running thence, with said second line, North forty-four degress West, two hundred and forty-two and seventy-one hundredths feet to the end of the first line of School House lot, etc. -- Liber 212-451

LIST ALL STATES AND COUNTIES FOR PROPERTIES OVERLAPPING STATE OR COUNTY BOUNDARIES

	 	içi.		
			•	COUNTY
•		÷		
				COUNTY

11 FORM P	REPARED	BY	· .	•	Florence K. Wesp/
NAME / TITLE	Florence H Parish Sec	K. Wesp cretary &	Histo	orian	Candy Reed Architectural Description
ORGANIZATION		•	,,,,,,,,,,,,,,,,,,,,,,,,,,,,,,,,,,,,,,	·····	DATE
	SugarIoaf	Regional	Trail	Ls	October 1979
STREET & NUMB	الأبيد فيخصف البيانا الكوين بيريسا أخصب الترزين			فيستعبننا فالنهي وتهيدهم	TELEPHONE-
	Box 87			• ·	926-4510
CITY OR TOWN					STATE
•	Dickerson				Marvland 20753

The Maryland Historic Sites Inventory was officially created by an Act of the Maryland Legislature, to be found in the Annotated Code of Maryland, Article 41, Section 181 KA, 1974 Supplement.

The Survey and Inventory are being prepared for information and record purposes only and do not constitute any infringement of individual property rights.

RETURN TO: Maryland Historical Trust The Shaw House, 21 State Circle Annapolis, Maryland 21401 (301) 267-1438

PRELIMINARY DRAFT

AMENDMENT TO THE APPROVED AND ADOPTED MASTER PLAN FOR HISTORIC PRESERVATION IN MONTGOMERY COUNTY, MARYLAND

NORTHERN AND EASTERN MONTGOMERY COUNTY HISTORIC RESOURCES

Including sites located in the Olney, Sandy Spring, Aspen Hill, Norbeck and Burtonsville Areas

March 1986

An amendment to the 1980 Olney Master Plan, 1980 Sandy Spring/ Ashton Special Study Plan, 1970 Aspen Hill Master Plan, and the 1981 Eastern Montgomery County Master Plan; being also an amendment to the General Plan for the Physical Development of the Maryland-Washington Regional District and to the Master Plan of Highways within Montgomery County, Maryland.

THE MARYLAND-NATIONAL CAPITAL PARK AND PLANNING COMMISSION

8787 Georgia Avenue Silver Spring, MD 20910-3760 14741 Governor Oden Bowie Drive Upper Marlboro, MD 20772-3090

IMPLEMENTATION

Once designated on the <u>Master Plan for Historic Preserva-</u> <u>tion</u>, any substantial changes to the exterior of a resource or its environmental setting must be reviewed by the Historic Preservation Commission and a historic area work permit issued. The <u>Ordinance</u> also empowers the County's Department of Environmental Protection and the Historic Preservation Commission to prevent the demolition of historic buildings through neglect.

It is the intent of the Master Plan and <u>Ordinance</u> to provide a rational system for evaluating, protecting and enhancing Montgomery County's heritage for the benefit of present and future residents. The accompanying challenge is to weave protection for this heritage into the County's planning program so as to maximize community support for preservation and minimize infringement on private property rights.

THE AMENDMENT

The purpose of this Preliminary Draft Amendment is to consider the Montgomery County Historic Preservation Commission's recommendations that the following sites be designated on the <u>Master Plan for Historic Preservation</u> and protected under the County's Historic Preservation Ordinance, Chapter 24A of the Montgomery County Code. A copy of the Ordinance is provided in Appendix B of this document.

(NOTE: Unless otherwise specified in the Preservation Commission's nomination, the recommended environmental setting for each site is the entire parcel on which the resource is located as of the date it is designated on the Master Plan as defined in Section 24A-2 of the County's Preservation Ordinance. Where additional buildings of historical or architectural importance are associated with a site, these buildings are noted in the nomination as being part of the recommended setting.)

<u>Atlas # Site</u>

Location

15/55 Spencer/Carr House

2420 Spencerville

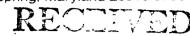
Dating from 1855 with a rear section added in the 1870's, this three-story house is distinguished by three over three windows on the third floor and a onestory porch with bracketed pillars on the front facade.

Significant as an example of the "Spencerville style", a local style characterized by a special grouping of architectural detail most notably half windows on the third story extending into the boxed cornice and roof line.

2

M: 23/98-3

THE MARYLAND-NATIONAL CAPITAL PARK AND PLANNING COMMISSION 8787 Georgia Avenue • Silver Spring, Maryland 20910-3760



March 21, 1986 MAR 24 1043

MARYLAND HISTORICAL TRUST

TO:

MEMORANDUM

Richard Ferrara, Director Department of Housing and Community Development John L. Menke, Director Department of Environmental Protection J. Rodney Little, Director State Historic Preservation Office Philip Cantelon, Chairperson

Historic Preservation Commission

FROM: Melissa C. Banach, Coordinator

SUBJECT: Preliminary Draft Amendment to the Master Plan for Historic Preservation: Northern and Eastern Montgomery County Resources

I am pleased to transmit to you this <u>Preliminary Draft</u> <u>Amendment to the Master Plan for Historic Preservation:</u>

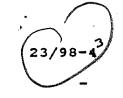
Northern and Eastern Montgomery County Resources.

This document contains the recommendations of the Montgomery County Historic Preservation Commission on approximately 80 historic sites located in the Olney, Sandy Spring, Aspen Hill, and Burtonsville areas of the County.

The Montgomery County Planning Board will hold a public hearing on this Preliminary Draft Amendment on Monday, April 21, 1986, at 7:30 P.M., in the Auditorium of the Montgomery Regional Office at 8787 Georgia Avenue, Silver Spring, Maryland.

Should you have any questions concerning this specific Preliminary Draft Amendment, please do not hesitate to contact Marty Reinhart at 495-4565.

MCB:MR:dws Attachment



St. John's Episcopal Church 3427 Olney-Laytonsville Rd.

One and one-half story wooden frame church dating from 1842 with fieldstone foundation, stucco exterior walls, stained glass lancet windows, and featuring a threestory bell tower which was added to the church in 1910.

- Oldest Episcopal Church building in continuous use in Montgomery County and one of only two structures remaining of Olney's historic crossroads.
- The recommended setting includes the cemetery associated with the church.
- 23/103 John D. Berry House 17201 Palomino Court
 - Built between 1866 and 1876 this two and one-half story frame farmhouse consists of four distinct wings and is illustrative of the evolution of rural vernacular architecture in Montgomery County.
 - The recommended setting incorporates a number of significant outbuildings including a stone carriage house, a frame bank barn and other smaller outbuildings.
- 23/106 Oakdale Emory United Georgia Avenue and Emory Grove Rd. Methodist Church
 - Constructed in 1914 -- One and one-half story frame church exhibiting elements of Shingle style architecture including wooden shingles on the gable ends which feature large, stained glass windows in a quatrefoil designs and a bell town with six sided, spire roof.
 - Seat of a congregation in continuous existence since 1801, the church is an unusual example of Shingle style architecture and important as a last vestige of the historic Oakdale community.
 - The two parsonage buildings on the church property are excluded from preservation as part of the setting.

23/107-1 Hyatt/Jones House 16644 Georgia Avenue

- Circa 1870's -- two-story frame house important as a superb and well maintained example of Gothic Revival architecture typical of that constructed in Montgomery County from the mid-nineteenth through the early twentieth centuries.

Historically, important as a last vestige of the historic community of Oakdale.

THE

MABYLAND-NATIONAL CAPITAL PARK AND PLANNING COMMISE D7D7 Georgia Annale • El lar Ephrig Mary and 200300

M:23-98-3

FOR ADDITIONAL INFORMATION

See correspondence dated

April 8. 1987

ACTION TAKEN

The following sites will be removed from the Locational Atlas.

23/1		23/28	23/96
23/2		23/32	23/98
23/3	-	23/43	\sim
23/4	~	23/44	*23/98-3
*23/5	A	*23/50	23/99
-		22/52	23/107-2
23/10		23/52	*23/110
*23/14		23/55	23/113
23/16		23/56	23/114
23/20		23/59 -	-
23/22		23/61	
23/25		23/74	23/116
		23/88	23/117

Ĭ.

MARYLAND HISTORICAL TRUST WORKSHEET

NOMINATION FORM for the NATIONAL REGISTER OF HISTORIC PLACES, NATIONAL PARKS SERVICE

	COMMON					
	AND/OR HISTORIC: St. John's E	piscopal C	Church			
2.	LOCATION		·			
ىلىغىت. 1	STREET AND NUMBER: 3427 Olney-L	aytonsvill	le Rd. (Rte	e. 108)		
	CITY OR TOWN: Olney					
	STATE		[ci	OUNTY:		
	Maryland	en en ser de la ser en ser En ser en ser		Mont	gomery	
3.	CLASSIFICATION					
شغب	CATEGORY (Chack One)		OWNERSHIP		STATUS	ACCESSI TO THE PI
	District Building Site Structure Object	Public Private Both	Public Acquisition In Proces Being Co	55	Occupied Unoccupied Preservation was in progress	Yes: Restric Unrestr No
	PRESENT USE (Check One or M	iore as Appropriate)		ariyin kanan dari mahaya manan kanan kanan sa darar	1	
	-		Pork] Transportation	Comman
	Educational Mi		Religious	-contractor mail	The second	
¥.,	OWNER OF PROPERTY		Scientific			
i .	OWNER OF PROPERTY					
š.	OWNER OF PROPERTY OWNER'S NAME: Vestry of St	. John's (Church			
	OWNER OF PROPERTY OWNER'S NAME: Vestry of St Street and Number:	. John's (Church	STATE:		
	OWNER OF PROPERTY OWNER'S NAME: Vestry of St Street and Number: 3427 Olney-L City or town: Olney	. John's (aytonsvil)	Church		ryland	
	OWNER OF PROPERTY OWNER'S NAME: Vestry of St Street and Number: 3427 Olney-L City or town: Olney LOCATION OF LEGAL DESC	. John's (aytonsvil)	Church		ryland	
	OWNER OF PROPERTY OWNER'S NAME: Vestry of St Street and Number: 3427 Olney-L City or town: Olney LOCATION OF LEGAL DESC COURTHOUSE, REGISTRY OF E	aytonsvil	Church le Road		ryland	
	OWNER OF PROPERTY OWNER'S NAME: Vestry of St STREET AND NUMBER: 3427 Olney-L City or town: Olney LOCATION OF LEGAL DESC COURTHOUSE, REGISTRY OF E Montgomery C	aytonsvil	Church le Road		ryland	
	OWNER OF PROPERTY OWNER'S NAME: Vestry of St Street and Number: 3427 Olney-L City or town: Olney LOCATION OF LEGAL DESC COURTHOUSE, REGISTRY OF E	aytonsvil	Church le Road		ryland	
	OWNER OF PROPERTY OWNER'S NAME: Vestry of St Street and Number: 3427 Olney-L City or town: Olney LOCATION OF LEGAL DESC COURTHOUSE, REGISTRY OF E MONTGOMERY C STREET AND NUMBER:	aytonsvil	Church le Road	Ma	ryland	
	OWNER OF PROPERTY OWNER'S NAME: Vestry of St Street and Number: 3427 Olney-L City or town: Olney LOCATION OF LEGAL DESC COURTHOUSE, REGISTRY OF E Montgomery C STREET AND NUMBER: CITY OR TOWN:	aytonsvil	Church le Road	Ma STATE		
	OWNER OF PROPERTY OWNER'S NAME: Vestry of St Street and Number: 3427 Olney-L City or town: Olney LOCATION OF LEGAL DESC COURTHOUSE, REGISTRY OF E Montgomery C STREET AND NUMBER: CITY OR TOWN: ROCKVILLE	aytonsvil Aytonsvil MPTION DEEDS. ETC. County Cour	Church le Road rthouse	STATE Ma	ryland	
	OWNER OF PROPERTY OWNER'S NAME: Vestry of St STREET AND NUMBER: 3427 Olney-L City or town: Olney LOCATION OF LEGAL DESC COURTHOUSE, REGISTRY OF E MONTGOMERY C STREET AND NUMBER: CITY OR TOWN: ROCKVILLE Title Reference of	aytonsvil Aytonsvil RIPTION DEEDS. ETC: County Cour of Current	Church le Road rthouse	STATE Ma	ryland	
	OWNER OF PROPERTY OWNER'S NAME: Vestry of St STREET AND NUMBER: 3427 Olney-L CITY OR TOWN: Olney LOCATION OF LEGAL DESC COURTHOUSE, REGISTRY OF E MONIGOMERY C STREET AND NUMBER: CITY OR TOWN: ROCKVILLE TITLE REFERENCE OF REPRESENTATION IN EXIST TITLE OF SURVEY:	aytonsvil Aytonsvil RIPTION DEEDS. ETC: County Cour of Current	Church le Road rthouse	STATE Ma	ryland	
	OWNER OF PROPERTY OWNER'S NAME: Vestry of St STREET AND NUMBER: 3427 Olney-L CITY OR TOWN: Olney LOCATION OF LEGAL DESC COURTHOUSE, REGISTRY OF E MONTGOMERY C STREET AND NUMBER: CITY OR TOWN: ROCKVILLE TITLE REFERENCE C REPRESENTATION IN EXIST TITLE OF SURVEY: NONE	aytonsvil Aytonsvil RIPTION DEEDS. ETC: County Cour of Current	Church le Road rthouse Deed (Boo	Ma state Ma k & Pg,	ryland #):	
	OWNER OF PROPERTY OWNER'S NAME: Vestry of St STREET AND NUMBER: 3427 Olney-L CITY OR TOWN: Olney LOCATION OF LEGAL DESC COURTHOUSE, REGISTRY OF E MONIGOMERY C STREET AND NUMBER: CITY OR TOWN: ROCKVILLE TITLE REFERENCE OF REPRESENTATION IN EXIST TITLE OF SURVEY:	aytonsvil aytonsvil RIPTION DEEDS, ETC: County Cour of Current ING SURVEYS	Church le Road rthouse	STATE Ma	ryland	
	OWNER OF PROPERTY OWNER'S NAME: Vestry of St STREET AND NUMBER: 3427 Olney-L CITY OR TOWN: Olney LOCATION OF LEGAL DESC COURTHOUSE, REGISTRY OF E MONTGOMERY C STREET AND NUMBER: CITY OR TOWN: ROCKVILLE TITLE REFERENCE OF REPRESENTATION IN EXIST TITLE OF SURVEY: NONE DATE OF SURVEY:	aytonsvil aytonsvil RIPTION DEEDS, ETC: County Cour of Current ING SURVEYS	Church le Road rthouse Deed (Boo	Ma state Ma k & Pg,	ryland #):	

M.23-98-3

ы S

m

Z

~ ~

RUCT

o x s

IPTION	
	(Check One).
	🗌 Excellent 📳 Good 🔲 Fair 🛄 Deteriorated 🔄 Ruins 🔲 Unexposed
DITION	(Check One) (Check One)
	Altered 🗌 Unclinered 🔲 Moved 🔯 Original Site

The building is a stuccoed frame structure with a central entrance tower flanked by gothic windows. The tower has a three story elevation with a double doorway with an arched, glazed tympanum, a round window above, and an open bell cote above the cornice. The sidewalls have five gothic windows with pilasters dividing the bays. The cornice returns into the gable end. The apse is a lower, rectangular addition on the north end.

On the interior, the church has a central aisle. The sanctuary is separated from the choir by three gothic arched openings.

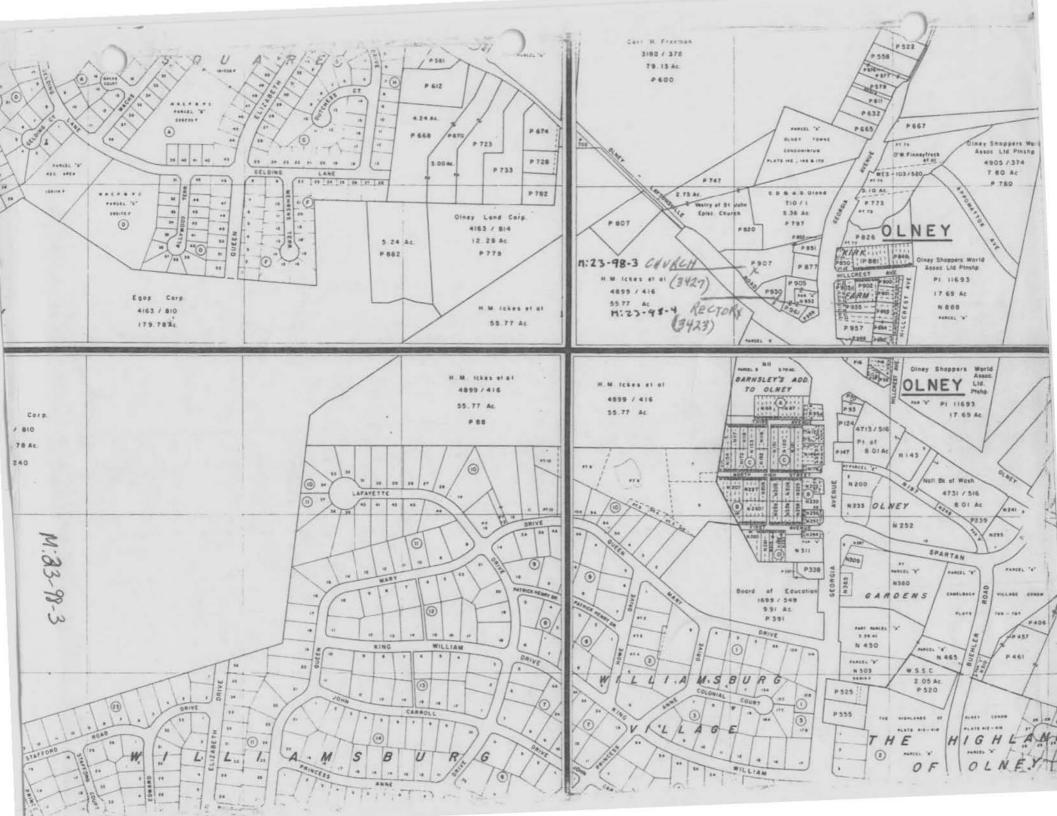
ERIOD (Check One or More as A Pre-Columbian 15th Century	16th Century	18th Century	20th Century
			L LVIII COILDLY
	17th Century	19th Century	
PECIFIC DATES (If Applicable		L850	
REAS OF SIGNIFICANCE (Chec			
Aboriginal	Education	Political	Urbon Planning
Prehistoric	Engineering	Religion/Phi-	Other (Specify)
Historic	Industry	losophy	
Agriculture	Invention	Science	
Architecture	Landscope	Sculpture	
	Architecture	Social/Human-	
Commerce	Literature	itorian	
Communications	Military	Theater	
Construction	Music	Transportation	
TATEMENT OF SIGNIFICANCE			
			n en ante a substant de la composition de la composition de la composition de la composition de la composition En la filma de la composition de la comp
		and the second secon	
			a har a she a bar a bar a bar
	ta periodo de la composición de la comp		
	$M_{\rm eff} = \sum_{i=1}^{n-1} \left(\frac{1}{2} \sum_{i=1}$		
	and the second		

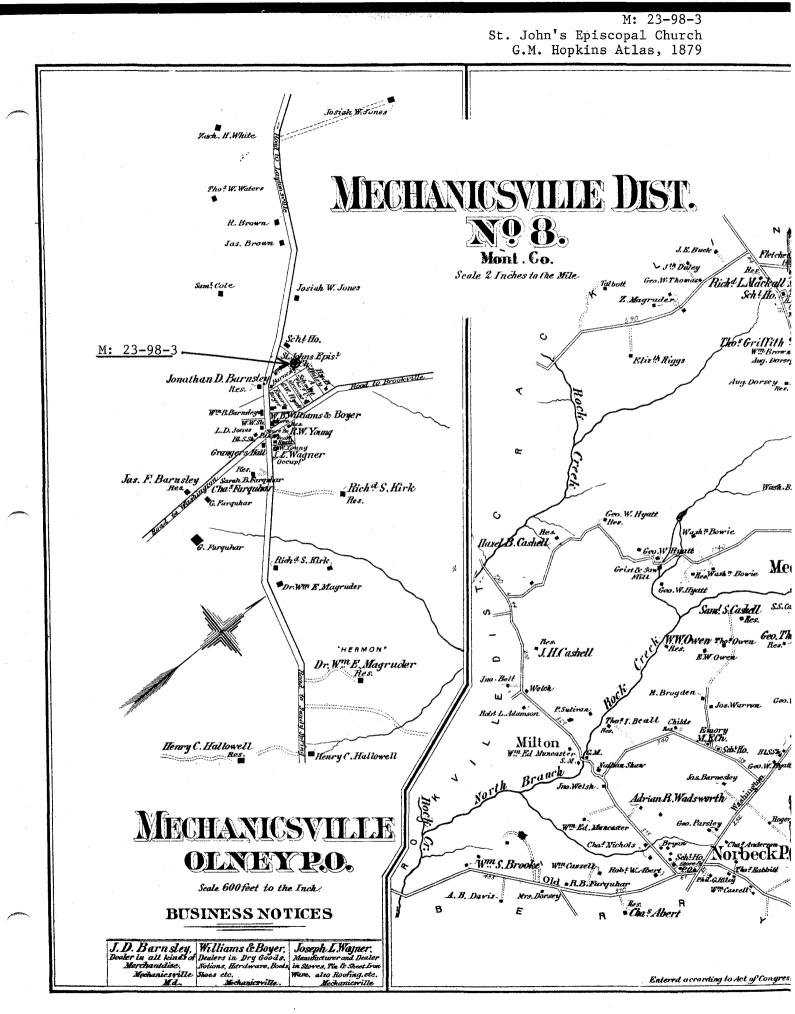
PS- 709

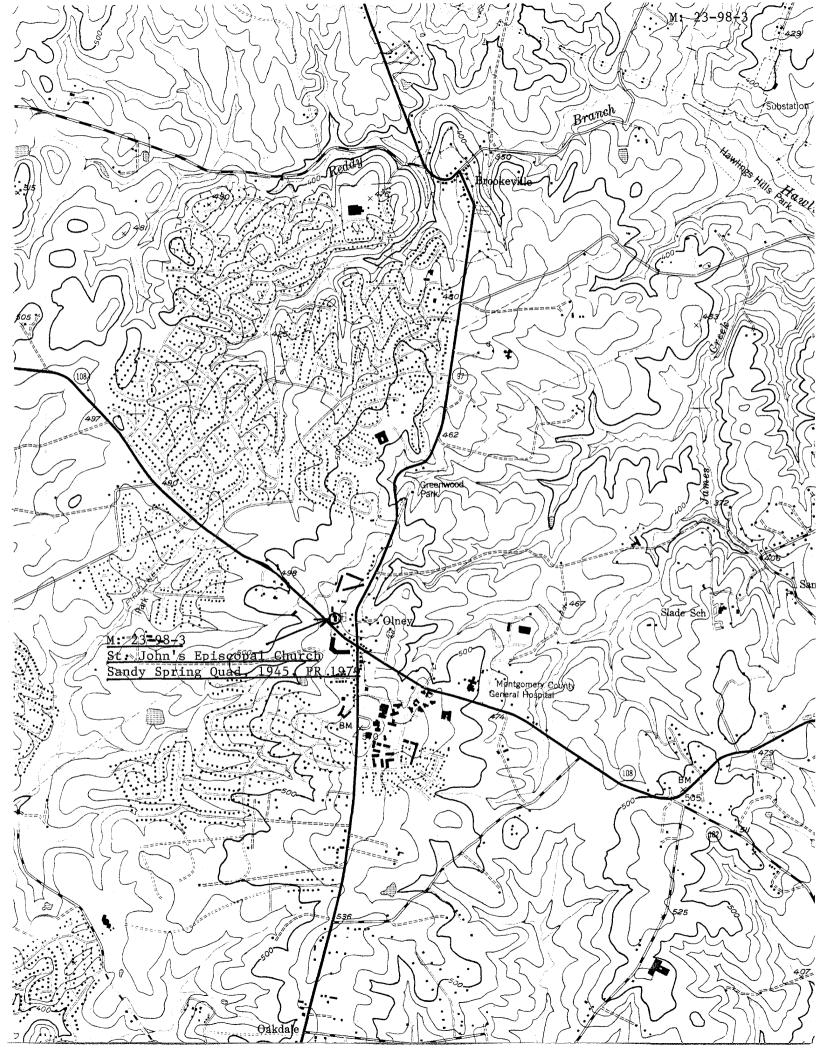
	and the second							
								n an George George
GEOGR	APHICAL DATA							
	ATITUDE AND LONGITU		0 R	LATITUDE DEFINING TH		POINTO	F A PROP	
GORNER	LATITUDE	LONGITUDE	ĸ	LATITUD		1	LONGITU	DE
NW	Degrees Minutes Seconds	Degrees Minutes Seconds	D	egrees Minutes	Seconds	Degrees	Minutes	Second
NE	° • •	• • •						
SE	G					L	. .	rime The second second
	O B B MATE ACREAGE OF NON	INATED PROPERTY						
	PREPARED BY							
NAME AN	ID TITLE:		an					
NAME AN Chris	stopher Owens	, Park Histori	an					74
name an Chris organiz MNCPI	stopher Owens		an			· •	e Ə Aug	74
Chris Organiz MNCPH STREET 8787	D TITLE: Stopher Owens Antion PC AND NUMBER: Georgia Avenu	, Park Histori	an			· •		74
Chris Organiz MNCPI STREET 8787 CITY OR	D TITLE: Stopher Owens Antion PC AND NUMBER: Georgia Avenu	, Park Histori	an		1	· •		74
Chris Organiz MNCPE STREET 8787 CITY OR Silve	Stopher Owens ATION PC AND NUMBER: Georgia Avenu Town: Pr Spring	, Park Histori ue	STA	Maryland		19		74
Chris ORGANIZ MNCPH STREET 8787 CITY OR Silve Silve	E Liaison Off	, Park Histori ue Ticer Review:	sta (Of	Maryland		19		74
Chris ORGANIZ MNCPH STREET 8787 CITY OR Silve Silve	E Liaison Off	, Park Histori ue Licer Review: of this propert	(Of ty i	Maryland		19		74
Chris ORGANIZ MNCPH STREET 8787 CITY OR Silve Stat	E Liaison Off	, Park Histori ue Licer Review: of this propert	(Of ty i	Maryland		19		74
Chris ORGANIZ MNCPH STREET 8787 CITY OR Silve Silve	E Liaison Off	, Park Histori ue Licer Review: of this propert	(Of ty i	Maryland		19		74
Chris ORGANIZ MNCPH STREET 8787 CITY OR Silve Stat	E Liaison Off	, Park Histori ue Licer Review: of this propert	(Of ty i	Maryland		19		74


SEE INSTRUCTION

5









NAME ST. JOHN'S EPISC. CH. LOCATION BL 108 OLNEY, Md. FACADE SE PHOTO TAKEN 8/19/74 MOWYER #23-98

-3



anen # 23/98/3 St. Juhn's EPiscopal Church RT 108 S LS. 9/80



Ohney # 23/98/3 St. John's Episcopal Church RT 108 5 L.S 9/80



Olney # 23/9813 Shin's Episcopal Church AT 108 5 LS 9/56