

FOR ADDITIONAL INFORMATION

See correspondence dated April 12, 1984

ACTION TAKEN

M: 18/8.....Boyds Historic District

The Final Draft Amendment to the Approved and Adopted Master Plan for Historic Preservation recommends the designation of a Historic District in Boyds, MD, and identifies individual Historic Sites within the Boyds area for protection and preservation.

THE MUDINATIONAL DAPITAL PARE AND PLANNING COMMISSION

•

.

11:18-8



.

~**-**.

and a second second

FOR ADDITIONAL INFORMATION

See correspondence dated May 26, 1983

ACTION TAKEN

M: 18-8 Boyds Historic District

Preliminary Draft Amendment to the Approved and Adopted Master Plan for Historic Preservation concerning the designation of a historic district in Boyds, MD

· . .

the statement of the second second

MARYLAND HISTORICAL TRUST WORKSHEET /603915627

NOMINATION FORM

for the

NATIONAL REGISTER OF HISTORIC PLACES, NATIONAL PARKS SERVICE

	AND/OR HISTORIC:													
· · · · · ·	Town of Boyd	<u>S</u>												
2.	LOCATION													
	STREET AND NUMBER:			· · -			<u> </u>							
	Barnesville Road (Rte, 117) and Boyds-Clarksburg Rd. (Rte, 1													
	CITY OR TOWN:													
	Boyds			·····										
	STATE		cou	COUNTY										
-	<u>Maryland</u>		Monto	lomery										
3.	CLASSIFICATION					ersi. T	na an an agus Tagairtí							
	CATEGORY (Check One)		OWNER	SHIP		STATUS		ACCESSIBLE TO THE PUBLIC						
	District Ruilding	D Public	Public Public Acquisition			Cccupied	Yes:	Yes:						
	Site Structure	2 Private] In Process		Unscopied	Rest							
	Dbject	- Both		Being Cons	idered	Preservation we	ork 🕅 Unre	stricted						
						in progress								
						1								
	PRESENT USE (Check One or)					· · · · · · · · · · · · · · · · · · ·								
		overnment	C Park			Transportation	Comm	onts						
		ndustrial		ote Residence		Other (Specify)	·							
		lilitary	$\Box \rightarrow$	- ous										
	Entertainment 🗌 M													
		useum	Scier											
4.	OWNER OF PROPERTY	icseum		ntific										
4.	OWNER OF PROPERTY	2												
4.	OWNER OF PROPERTY OWNER'S NAME: Various pr	2												
4	OWNER OF PROPERTY	2					9144							
4.	OWNER OF PROPERTY OWNER'S NAME: Various pr	2												
4	OWNER OF PROPERTY OWNER'S NAME: Various pr	2			STATE:									
C	OWNER OF PROPERTY OWNER'S NAME: Various pr STREET AND NUMBER:	ivate own												
C	OWNER OF PROPERTY OWNER'S NAME: Various pr Street and Number: City or town:	rivate own												
C	OWNER OF PROPERTY OWNER'S NAME: Various pr Street and Number: City or town: LOCATION OF LEGAL DESC COURTHOUSE, REGISTRY OF	CRIPTION DEEDS. ETC:	ers											
C	OWNER OF PROPERTY OWNER'S NAME: Various pr Street and Number: City of town: LOCATION OF LEGAL DESC	CRIPTION DEEDS. ETC:	ers											
C	OWNER OF PROPERTY OWNER'S NAME: Various pr street and number: City or town: LOCATION OF LEGAL DESC COURTHOUSE, REGISTRY OF Montgomery STREET AND NUMBER:	CRIPTION DEEDS. ETC:	ers		STATE:									
C	OWNER OF PROPERTY OWNER'S NAME: Various pr street and number: City or town: LOCATION OF LEGAL DESC COURTHOUSE, REGISTRY OF Montgomery STREET AND NUMBER: CITY OR TOWN:	CRIPTION DEEDS. ETC:	ers		STATE:									
C	OWNER OF PROPERTY OWNER'S NAME: Various pr street and number: City or town: LOCATION OF LEGAL DESC COURTHOUSE, REGISTRY OF Montgomery STREET AND NUMBER: CITY OR TOWN: Rockville	CRIPTION DEEDS. ETC: County C	ers Courth	ouse	STATE: STATE Mary	/land								
5.	OWNER OF PROPERTY OWNER'S NAME: Various pr Street and Number: City or town: LOCATION OF LEGAL DESC COURTHOUSE, REGISTRY OF Montgomery STREET AND NUMBER: CITY OR TOWN: Rock ville Title Reference	CRIPTION DEEDS. ETC: County C	ers Courth	ouse	STATE: STATE Mary	/land								
5.	OWNER OF PROPERTY OWNER'S NAME: Various pr Street and Number: City or town: LOCATION OF LEGAL DESC COURTHOUSE, REGISTRY OF Montgomery STREET AND NUMBER: CITY OR TOWN: Rock ville Title Reference REPRESENTATION IN EXIS	CRIPTION DEEDS. ETC: County C	ers Courth	ouse	STATE: STATE Mary	/land								
5.	OWNER OF PROPERTY OWNER'S NAME: Various pr Street and Number: City or town: LOCATION OF LEGAL DESC COURTHOUSE, REGISTRY OF Montgomery STREET AND NUMBER: CITY OR TOWN: Rock ville Title Reference REPRESENTATION IN EXIS TITLE OF SURVEY:	CRIPTION DEEDS. ETC: County C	ers Courth	ouse	STATE: STATE Mary	/land								
5.	OWNER OF PROPERTY OWNER'S NAME: Various pr Street and Number: City or town: LOCATION OF LEGAL DESC COURTHOUSE, REGISTRY OF Montgomery Street and Number: City or town: Rock ville Title Reference REPRESENTATION IN EXIS TITLE OF SURVEY: None	CRIPTION DEEDS. ETC: County C	ers Courth	ouse d (Book	STATE: STATE Mary & Pg.	/land ≇):								
5.	OWNER OF PROPERTY OWNER'S NAME: Various pr Street and Number: City or town: LOCATION OF LEGAL DESC COURTHOUSE, REGISTRY OF Montgomery Street and Number: City or town: Rock ville Title Reference REPRESENTATION IN EXIS TITLE OF SURVEY: None Date of SURVEY:	cription DEEDS. ETC: County C Of Curren TING SURVEYS	ers Courth	ouse d (Book	STATE: STATE Mary	/land								
5.	OWNER OF PROPERTY OWNER'S NAME: Various pr Street and Number: City or town: LOCATION OF LEGAL DESC COURTHOUSE, REGISTRY OF Montgomery Street and Number: City or town: Rock ville Title Reference REPRESENTATION IN EXIS TITLE OF SURVEY: None	cription DEEDS. ETC: County C Of Curren TING SURVEYS	ers Courth	ouse d (Book	STATE: STATE Mary & Pg.	/land ≇):								
5.	OWNER OF PROPERTY OWNER'S NAME: Various pr Street and Number: City or town: LOCATION OF LEGAL DESC COURTHOUSE, REGISTRY OF Montgomery Street and Number: City or town: Rock ville Title Reference REPRESENTATION IN EXIS TITLE OF SURVEY: None Date of SURVEY:	cription DEEDS. ETC: County C Of Curren TING SURVEYS	ers Courth	ouse d (Book	STATE: STATE Mary & Pg.	/land ≇):								
5.	OWNER OF PROPERTY OWNER'S NAME: Various pr Street and Number: City or town: LOCATION OF LEGAL DESC COURTHOUSE, REGISTRY OF Montgomery STREET AND NUMBER: CITY OR TOWN: ROCK VILLE Title Reference REPRESENTATION IN EXIS TITLE OF SURVEY: None Date of Survey: Depository for Survey R	cription DEEDS. ETC: County C Of Curren TING SURVEYS	ers Courth	ouse d (Book	STATE: STATE Mary & Pg.	/land ≇):								

A set of the set of the

112

1.10

15.27

ويراريها الدينية ويستقطعهم فالمدار التقطع فالما

the second s

3

.

Des Die ster albeite der seiter auf Die seiter auf der Beiter a mouther weat the weather and the second

	X Altere	ed .	Unaltered		Moved	Sa Original Site
CONDITION		(Check On	e)		(Che	ck One)
CONDITION	Excellent	[] (·o cod	🔀 Fair	[] Deteriorated		-Unexpessed
	1			(Check One)		14-14-14-14-14-14-14-14-14-14-14-14-14-1
ESCRIPTION						
						MIT

and the second second second second

The houses are late nineteenth century, frame structures with porches across the main facades. All have narrow chimney stacks, either internal at the gable end or near the center of the house. Most of the roofs are A-framed, although one house has a hipped roof with cross gables. Several houses have a forward-facing gable with a window. Several have the leg of the el facing forward, although most have a rear service el.

The houses are along Barnesville Road (Rte. 121) and on the south side of the railroad tracks, along White Grounds Road.

NAME AND ADDRESS OF TAXABLE ADDRESS

...

	ERIOD (Check One or More as	16th Century	18th Century	20th Century
	15th Contury	17th Century	19th Contury	
	PECIFIC DATES (Il Applicat	·····		
^	REAS OF SIGNIFICANCE (Ch Aboriginal	eck One or More as Appropria Education	Political	🗍 Urbon Planning
	Prehistoric	Engineering	Religion/Phi-	Other (Specify)
	Historic	Industry	losophy	
	Agriculture	Invention	Science	
	Architecture	Landscape	Sculpture	- <u></u>
	Commerce	Architecture	Social/Human- itarian	
	Communications	🔲 Military	Theater	
	Conservation	Music	Transportation	
5 1	TATEMENT OF SIGNIFICANCE			
	•			
s		2		
z				
0				
-				
H				
U				
>				
۲ ۲				
F				
S				
z				
-				
ш				
ш				
S I				
L				

a a secondaria de la constancia de la const

فتسطي الاسترادين

		L DATA						·····				- 17 - P.	
1		E AND LON	IGITU	DE COO	·····		1-	L L	ATITUDE	AND LON	GITUDE C	OORDINA	
	r	CTANGLE	LOCA			··· _·	O R	DEFI		E CENTER			ERTY
CORNER	<u> </u>	ATITUDE Minutes Sec	onde		ONGITU	DE Seconds			ATITUD		<u> </u>	ONGITUD	
NW	•	•		o		-		o	Minutes ,	Seconds •	Degrees	Minutes ,	Seconds #
NE	~ 0	•	•	•		•							
SE SW	•	•		0	-								
APPROX	IMATE AG	CREAGE OI	FNOM	INATED	PROPE	RTY:							
LIST AL	L STATE	S AND COU	INTIE	5 FOR P	ROPER	TIES OVE	RLA	APPING ST	ATE OR	COUNTY B	OUNDARI	ES	
LIST AL	LSTATE	S AND COU	IN TIE:	5 FOR P	ROPERI	TIES OVE		COUNTY	ATE OR	COUNTY B	OUNDARI	ES	
	L STATE	S AND COU	JN TI E:	5 FOR P	ROPERI	TIES OVE			ATE OR	COUNTY B	GUNDARII	ES	
STATE:	L STATE	S AND COU	IN TIES	5 FOR P	ROPERI			COUNTY	ATEOR	COUNTY B	OUNDARI	E 5	
STATE:	LSTATE	S AND COU	UN TIES	5 FOR P	ROPER			COUNTY COUNTY:	ATE OR	COUNTY B	OUNDARI	E 5	
STATE: STATE: STATE: STATE:	I PREPA	RED BY		S FOR P	ROPER			COUNTY:	ATE OR	COUNTY B	OUNDARI	ES	
STATE: STATE: STATE: STATE: I. FORM	PREPA	RED BY						COUNTY: COUNTY: COUNTY:		COUNTY B		E3	
STATE: STATE: STATE: STATE: I. FORM NAME A Chr Organi	PREPA ND TITLE is top zation	RED BY						COUNTY: COUNTY: COUNTY:		COUNTY B	DATE		
STATE: STATE: STATE: STATE: I. FORM NAME A Chr ORGANI M-N	I PREPA ND TITLE istop ZATION CPPC	RED BY						COUNTY: COUNTY: COUNTY:			DATE		4
STATE: STATE: STATE: STATE: STATE: NAME A Chr Organi M-N STREET	I PREPA ND TITLE IS TOP ZATION CPPC AND NUM	RED BY :: her Ow MBER:	vens	5, Pē				COUNTY: COUNTY: COUNTY:			DATE		4
STATE: STATE: STATE: STATE: I. FORM NAME A Chr ORGANI M-N STREET 878 CITY OF	PREPA ND TITLE IS top ZATION CPPC AND NUM 7 Geo	RED BY ther Ow MBER: Orgia A	vens	5, Pē			~ i	COUNTY: COUNTY: COUNTY: AN BTATE			DATE		4
STATE: STAEET STREET STA	PREPA ND TITLE is top ZATION CPPC AND NUM 7 Geo TOWN: Ver S	RED BY ther Ow MBER: orgia <i>F</i> pring	vens	s, Pa	ark H	liston	~ i	COUNTY: COUNTY: COUNTY: an state	1ary]	and	DATE 2		4
STATE: STAEET STREET STA	PREPA ND TITLE is top ZATION CPPC AND NUM 7 Geo TOWN: Ver S	RED BY ther Ow MBER: Orgia A	vens	s, Pa	ark H	liston	~ i	COUNTY: COUNTY: COUNTY: an state	1ary]	and	DATE 2		4
STATE: STATE: STATE: STATE: STATE: I. FORM NAME A Chr ORGANI M-N STREET 878 CITY OF SII 2. Stat	PREPA IS top ZATION CPPC AND NUM 7 Geo TOWN: Ver S te Lia	RED BY ther Ow MBER: orgia / pring aison	ven: Aver Off	s, Pa nue	ark H Rev.	liston	~ i	COUNTY: COUNTY: COUNTY: an STATE	1ary]	and	DATE 2		4
STATE: STATE: STATE: STATE: STATE: I. FORM NAME A Chr ORGANI M-N STREET 878 CITY OF SII 2. Stat	PREPA ND TITLE is top ZATION CPPC AND NUM 7 Geo TOWN: Ver S te Lia Signit	RED BY ther Ow MBER: orgia <i>F</i> pring	vens Aver Off	s, Pa nue icer f th	ark H Rev.	liston	ri (ty	COUNTY: COUNTY: COUNTY: COUNTY: an STATE V Officury STATE	1ary]	and	DATE 2		4
STATE: STATE: STATE: STATE: STATE: I. FORM NAME A Chr ORGANI M-N STREET 878 CITY OF SII 2. Stat	PREPA ND TITLE is top ZATION CPPC AND NUM 7 Geo TOWN: Ver S te Lia Signit	RED BY ther Ow MBER: Orgia A pring aison ficanc	vens Aver Off	s, Pa nue icer f th	ark H Rev.	iew: roper	ri (ty	COUNTY: COUNTY: COUNTY: COUNTY: an STATE V Officury STATE	1ary]	and	DATE 2		4
STATE: STATE: STATE: STATE: STATE: I. FORM NAME A Chr ORGANI M-N STREET 878 CITY OF SII 2. Stat	PREPA ND TITLE is top ZATION CPPC AND NUM 7 Geo TOWN: Ver S te Lia Signit	RED BY ther Ow MBER: Orgia A pring aison ficanc	vens Aver Off	s, Pa nue icer f th	ark H Rev.	iew: roper	ri (ty	COUNTY: COUNTY: COUNTY: COUNTY: an STATE V Officury STATE	1ary]	and	DATE 2		4
STATE: ST	PREPA ND TITLE is top ZATION CPPC AND NUM 7 Geo TOWN: Ver S te Lia Signit	RED BY her Ow MBER: orgia / pring aison ficanc ational	vens Aver Off	s, Pa nue icer f th	ark H Rev.	iew: roper	ri (ty	COUNTY: COUNTY: COUNTY: COUNTY: an STATE V Officury STATE	1ary]	and	DATE 2		4

and a straight of the second second second and the second second second second second second second second sec

and the second secon

SEE INSTRUCTIO

z z

t. F# 18-8

HISTORY WESTERN MARYLAND.

BEING A HISTORY OF

FREDERICK, MONTGOMERY, CARROLL, WASHINGTON, ALLEGANY, AND GARRETT

COUNTIES

FROM THE EARLIEST PERIOD TO THE PRESENT DAY:

INCLUDING

BIOGRAPHICAL SKETCHES

OF THEIR

REPRESENTATIVE MEN.

ΒY

J. THOMAS SCHARF, A.M.,

AUTHOR OF "CHRONICLES OF BALTIMORE," "HISTORY OF BALTIMORE CITY AND COUNTY," "HISTORY OF MARYLAND." MEMBER OF THE MARYLAND HISTORICAL SOCIETY AND ACADEMY OF SCIENCES; MEMBER OF THE HISTORICAL SOCIETY OF PENNSYLVANIA; HONGRARY MEMBER OF THE GFORGIA HISTORICAL SOCIETY; CORRESPONDING MEMBER OF THE HISTORICAL SOCIETIES OF NEW YORK, WISCONSIN, MINNESOTA, SOUTH CAROLINA, AND VIRGUNA; OTHE HISTORICAL AND PHILO-SOPHICAL SOCIETY OF OHIO; OF THE NEW ENGLAND HISTORIC-GENEALOGICAL SOCIETY, ETC., FTC.

IN TWO VOLUMES, ILLUSTRATED.

VOL. I.

Baltimore REGIONAL PUBLISHING COMPANY

1968

224

and any second second

Christian Church .--- This church was established in 1840, the congregation worshiping in the houses of the different members until the erection of their church in 1845. Among the founders of the church were Eli Wolfe, William Richards, Charlotte Richards, Lavina Wolf, Sarah Hyatt, and Sarah A. Price. The first elders of the church were Eli Wolfe and William Richards. The church edifice, which was erected in 1845, stood upon the cemeterv lot. In 1871, under the auspices of Rev. Alfred N. Gilbert, of Baltimore, they built a new two-story frame church, at a cost of three thousand dollars. The lot was donated by Jacob B. Thomas and wife, of Baltimore. On Aug. 20, 1871, the church was dedicated, and a reorganization effected with the following officers: Elder, Levi C. Ziegler; Deacons, Thomas Price, P. C. Dutrow, C. Harrison, Lutheran Norwood. The pastors of the church have been Neal McCollum, John P. Mitchell, and William H. Shell. At its reorganization the congregation numbered about forty members, and at present numbers thirty. The present officers are B. F. Hawkins, Thomas Price, Seymour Poole.

The cemetery of the Christian Church is situated in the outskirts of the town, on the old Frederick road, and contains the graves of

Jesse Hyatt, born Dec. 4, 1763, died Jan. 12, 1813.

Mary E., wife of E. G. Harris, born Aug. 29, 1846, died Sept. 8, 1876.

Eleanor Ann, wile of David A. Zeigler, born April 15, 1815, died Aug. 25, 1874.

Eli Wolfe, died June, 1871, aged 70.

Caroline Wolfe, died April, 1862, aged 60. George Wolfe, born Aug. 20, 1806, died Oct. 27, 1868.

Charlotte Richards, born March 29, 1796, died Aug. 22, 1868.

Susan Fowler, died March 26, 1836, aged 18.

The Methodist Episcopal Church South was established in 1865, by Rev. John P. Hall. It began with twenty members, and now numbers sixteen. The first steward of the church was William B. Lewis, and the present steward is W. W. Welsh, who is also Sunday-school superintendent. The building is a frame structure, and was erected in 1876-77, at a cost of twelve hundred dollars. The pastors in charge have been Rev. J. P. Hall, Robert Smith, Benjamin F. Ball, Rev. Mr. Tebbs, Mr. Mc-Donald, Wm. Wade, and Rev. Mr. Gover. Rev. Mr. Watts is the present pastor, and has been assisted by J. G. Greishen and John Miller.

Boyd's Station is on the Metropolitan Branch of the Baltimore and Ohio Railroad, seventy miles from Baltimore and thirty from Washington, D. C. As late as 1869 the site of the present flourishing town was still an unreclaimed waste. The former owner of the property on which the town is situated was Camden R. Nichols. The station takes its name from Capt. James A. Boyd, who, with James E. Williams and Mr. Lewis, have rapidly built up the place. The first house was built by James E. Williams. Capt. Boyd has expended over a hundred thousand dollars in improvements in the past few years. The location is very healthy, being over five hundred feet above the level of the sea. James E. Williams is postmaster, merchant, railroad and express agent, and F. P. Meigs, pomologist. Boyd Presbyterian church is a pretty frame structure, erected in 1876, of which Rev. James Henderson is pastor.

In the cemetery adjoining are only two tombstones:

William M. Williams, died Nov. 6, 1879, aged 34 years; and his wife, Florence M., died Sept. 20, 1879, aged 20 years.

Apiculture, Peach-Culture .-- The keeping and propagation of bees in the county is assuming considerable importance. It requires but small capital and a very limited amount of labor, while attended with little or no risk. Bee-keeping has become a science, and those who patiently learn its ways have no fear of being stung. Neither are whole swarms of these industrious little creatures destroyed in order to secure their treasures of sweetness. On the contrary, they have really become pets of those who take a loving care of them. To such perfection has the art of raising honey been brought that not a bee is saurificed in taking away the honey, while the comb is even saved. By a new and ingenious method, with a little machine, the fresh combs when taken from the hives are deftly unsealed and the honey extracted from the comb by the principle of suction, and the comb, perfectly uninjured, is returned to the hive to be filled again in a few days by the same bees. This honey is the purest known in the market, and is put up in sealed glasses. The feeding and keeping of bees is very easily learned, and is said by those employed in it to be a most delightful business. Two hundred and fifty dollars will stock a yard of bees that will with proper care annually yield one thousand dollars. Mahlon T. Lewis, of Clarkesburg, and Capt. F. P. Meigs, of Boyd's Station, are extensively engaged in the business.

Owing to the destruction of peach-trees by insects on the Peninsula, the peach, like the tobacco-plant, must continually seek new land, since soil that has been planted in peach-trees cannot be successfully replanted until it has been allowed a rest of many yours. This is eventuating in the transfer from the Fasteria Shore of the peach-culture to the uplands of Monigomery and adjoining counties.

Damascus.-This village is seven miles from

N#18-8

121

- ○、日本は、1995年までし、第一で、Aにおりますがあった。 第二日本は、1997年まで、1995年までは、第二日本におりますがあった。 第二日本は、1997年まで、1997年までは、1997年まで、1997年までは、1998年までは、1997年までは、1997年までは、1997年までは、1997年まで、1997年まで、1997年までは、1997年までは、1

いたななななどの変形などを必要

T MONTGOMERY COUNTY.

LLSVILLE.

e, on the Metropolitan Railroad, and three 1 under clean cultivation. Soil sandy, and at, Corn, and Hay. Churches and Schools ht and Blacksmith Shop. Population, 50.

Griffith, P.
Hemstone, A. T
Trail, Richard
Veirs, J. M.
Webster, George
Whiting,

THESDA,

etown Pike, five miles from Georgetown, nowles' Station on the Metropolitan Raili thirty dollars to one hundred and twenty. cts-Wheat, 25 to 50 bushels, Corn. 17 f tons per acre. Presbyterian Church and 5.

> Dunlap, George Gingel, James M. Gingel, Joseph Gleghorn, John Hudleston, Geo. and Wm. Jones, L. C. Keizer, Cyrus Keizer, Eli Kisner, C. Kisner, Henry Lawrence, David Lester, R. C. Offutt, H. L. Owens, Z. Powell, James Pyles, Henry Renshaw, Henry Renshaw, Thomas Renshaw, William Spates, Frank Spates, George Spates, Robert Tolbert, Theophilus Wallis, Edwin Watkins, E. P. Watkins, Spencer Williams, John C. Williams, Lewis Willson, John N Willson, Michael

DIRECTORY OF MONTGOMERY COUNTY.

BOYD'S,

On the Metropolitan Branch, Baltimore and Ohio Railroad, seventy miles from Baltimore, and thirty miles from Washington, is one of the handsomest points on the Metropolitan Railroad, and is being rapidly improved. This is in a great measure due to Captain James Λ . Boyd and Messrs. Williams and Lewis. Captain Boyd has expended over one hundred thousand dollars in improvements in the past few years. Location very health, being five hundred feet above the level of the sea. Business, crops, and land good, with a clay soil, ranging in price from ten dollars to one hundred dollars per acre. Produces 15 to 35 bushels Wheat, 45 bushels Oats, 100 bushels Potatoes, 60 bushels Corn, and 1000 pounds of Tobacco to the acre. Liberal inducements and well improved lands; excellent water-power, suitable for extensive manufacturing pur-poses. Presbyterian Church, Rev. James S. Henderson, Pastor. White and Colored Public Schools. Population, 100.

Postmaster.	Burdette, Basil
Williams, James E.	Burdette, R. H.
Blacksmith.	Burdette, Wm. 1 Carlin, John
Howard, James	Carlin, John T.
Merchants.	Dade, Alex.
Williams & Lewis.	Dade, Robert
Millers.	Gott, Benj. C.
Darby, John W. & Son. Davis, R. P. Waters, Dr. W. Dairies. Boyd, James A. Burdette, Basil Burdette, R. H. Farmers. Beall, J. H. Boyd, James A. Brewer, D. N.	Grant, Robert N Knott, Frances Knott, John W. McAtee, James McAtee, James McAtee, John S Thompson, Bak White, Joseph C White, R. T. Williams & Lew Pomologist. Meigs, F. P.

Burdette, R. H. Burdette, Wm. M. Carlin, John Carlin, John T. Dade, Alex. Dade, Robert Gott, Benj. C. Grant, Robert N. Kuoii, Francez Knott, John W. McAtee, James W. McAtee, John S. Thompson, Baker White, Joseph C. White, R. T. Williams & Lewis. ologist. Meigs, F. P.

BRIGHTON.

Four miles East of Brookeville, near the Patuxent River, contains several Stores and Post Office, and is noted for the superior quality of Sweet Corn and Fruits. Land under fine tillage and very productive; rated at twenty to sixty dollars per acre. Population, 150.

Merchants.

Pierce, E. & Co. Fruit Packer. Stabler, Henry

Insurance Agent. Hartshorne, Isaac

M:18-X

Master Plan Historic District Addresses July 18, 1990

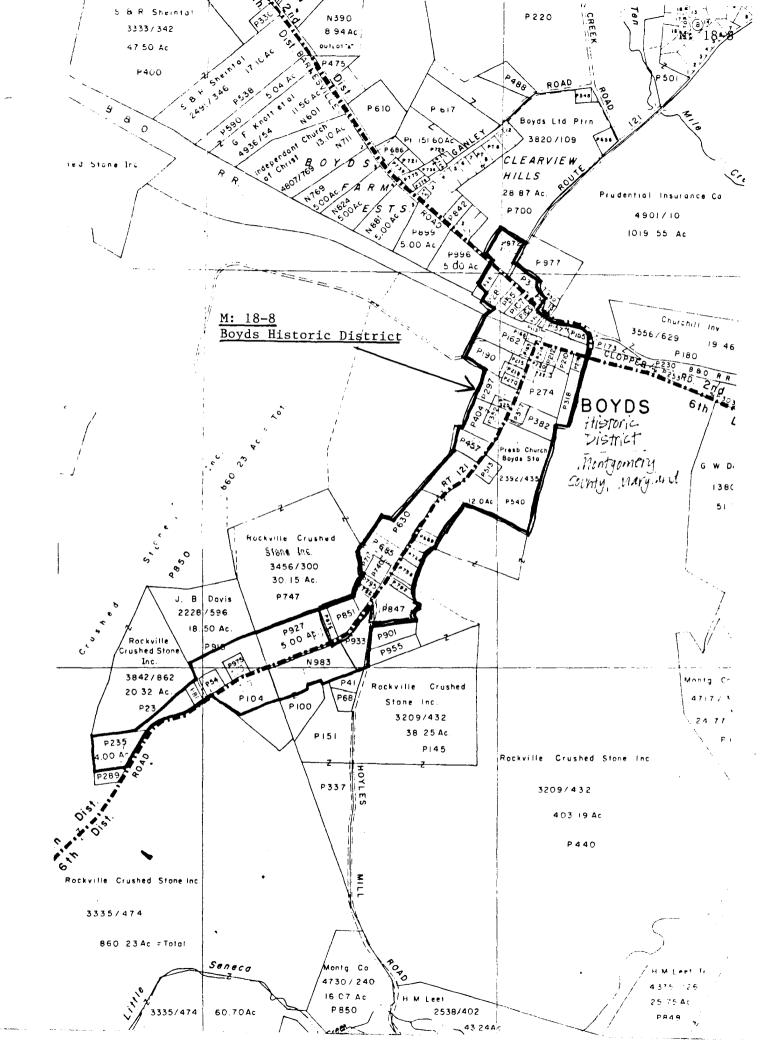
SITE # HISTORIC DISTRICT & ADDRESS 18/8 **Boyds Historic District** Boyds, MD 20841 15100 Barnesville Rd. Hoyles Mill 15110 Barnesville Rd. Boyds Market 15114 Barnesville Rd. 15115 Barnesville Rd. 15120 Barnesville Rd. 15121 Barnesville Rd. 15130 Barnesville Rd. 15131 Barnesville Rd. 15140 Barnesville Rd. 15200 Barnesville Rd. 15215 Barnesville Rd. David Maughlin House 15004 Clopper Rd. 15010 Clopper Rd. 15016 Clopper Rd. 15020 Clopper Rd. Mahlon T. Lewis House (See 19927 18-8-3 15030 Clopper Rd. White Grounds Rd.) Coates House/William Gibbs House $s^{5-11-\delta}$ 15465 Hoyles Mill Rd. 18-11-1 19510 White Grounds Rd. Boyds Negro School** St. Mark's M.E. Church 19-11-13e1419610 White Grounds Rd. 19620 White Grounds Rd. 8-11-4 19625 White Grounds Rd. Duffin-Hebron House 3-11-319635 White Grounds Rd. Duffin House 18-11-17 19701 White Grounds Rd. **Diggens House** 19735 White Grounds Rd. 19800 White Grounds Rd. 19810 White Grounds Rd. 15-5-5 19900 White Grounds Rd. William Williams House 18-8-2 19901 White Grounds Rd. Old Boyds Presbyterian Church 19901 White Grounds Rd. New Boyds Presbyterian Church 19901 White Grounds Rd. Boyds Christian Education Bldg (4 lots total for address) 19904 White Grounds Rd. 19910 White Grounds Rd. 15-5-19916 White Grounds Rd. Smith Hoyle House 19920 White Grounds Rd. 18-8-6 19921 White Grounds Rd. Rev. T. Davis Richards House 19924 White Grounds Rd. NS-S-4 19925 White Grounds Rd. Caroline Rine House Mahlon T. Lewis House (See 15030 (x-x-3 19927 White Grounds Rd. Clopper Rd.) 19934 White Grounds Rd. 19940 White Grounds Rd.

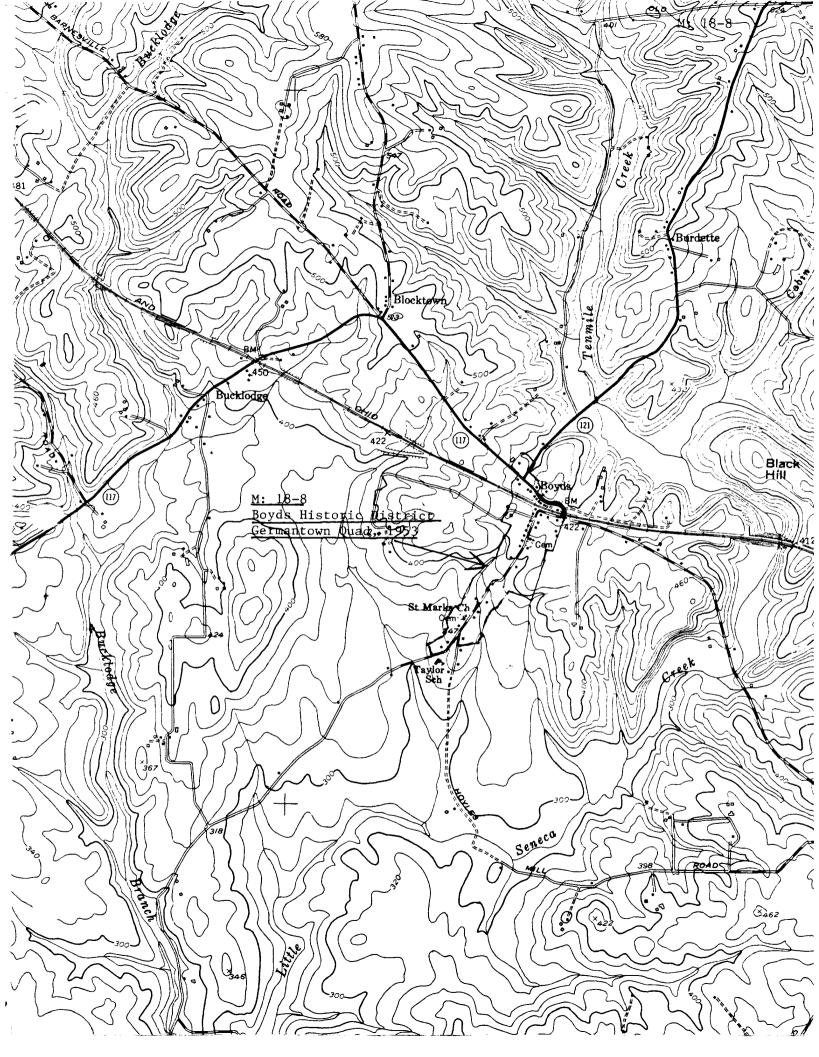
** = Individual Site located within Historic District V = Vacant lot

د ده د بومودی ورزی و

SITE NAME/MULTIPLE LOTS (IF APPLICABLE)

	MIR-8 2/13/85-7	
		<u> </u>
		/
- [ACCONDUCTORY RESOURCES 1850-1835 BECONDUNT RESOURCES 1850-1835 ACCONDUNT RESOURCES 1856- ACCONDUCTORY RESOURCES 1856- ACCO	•
5107	BOYDS MASTER PLAN District	







M: 18-8 BOYDS H.D. DIGGENS HOUSE 19701 WHITE GROUND ROAD

CLARE GAVICCELI

2.27-2002 custom but



M: 18-8 BOYDS H.D 19810 NHITE GROUND ROAD

005 EA010ANX0N NNN- 3 8068

CLARE CAVICCHI 003 custom bu 52 2-27-2002



MIB-8 BOYDS HISTORIC DISTRICT 19916 WHITE GROUND ROAD

007 BA010ANXON NNN- 3 8068

CLARE CAVICELII 2.27.2002

custom bu



M: 18-8 BOYDS HISTOPIC DISNEICT HOYLES MILL BARNESVILLE ROAD 009 BARNESVILLE ROAD

227-2002 custom bu




M:18-8 BOYDS H.D. NEGRO JCHOOL WHITE GROUMDS ROAD

002 BA010ANX0N NNN- 2 8065

CLARE CAVICOHI


2-27-2002

201 custom bu



M1/8-8 Boyds 71) Ronald L Andrews

16 Apr 81



11:18-8

Boyds HT) Ronald L. Andorus

16 Apr '81



M:18.8

Boyds HD

Ronald L. Andrews

14 Apr 81

15



M:18-8

Bayds H)

Renald L Andoreus

16 Apr 81

2



M: 18.8 Boynes H/D Ronald L. Andrews

16 Hor 81



M: 18-8 Boyds H.D. Ronald & Andrews

16 stpr 191



M: #18-8

NAME

LOCATION SSIDE RAILT AT RAILI BOYDS, Hd.

ACADE E

PHOTO TAKEN 5/2/74 MOWYER



m; #18-8

NAME MAUGHLIN HOUSE LOCATION NON CORNER RH. 117 + 121 BOYDS, Hol FACADE SE PHOTO TAKEN 5/2/74 M.OWYER



NAME M. LEWIS HOUSE ?

LOCATION SE CORNER RH. 121 + CLOPPERS Rd. BOYDS, Hd.

M: #18-8

FACADE N

PHOTO TAKEN 5/2/74 MFS




M: #18-8

NAME BOYDS, Hd.

LOCATION BHIT NOF RR + E OF BA121

FACADE NW

PHOTO TAKEN 5/2/74 MFD



m: #18-8

NAME BOYDS PBY. CHURCH LOCATION RH 121 SOF RR TRACKS BOYDS, MCL FACADE S PHOTO TAKEN 5/2/74 M DWYER



11: #18-8

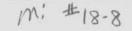
NAME MAIN ST. (Rt. 121) BOYDS, Md.

LOCATION S OF RR TRACKS

FACADE SE

PHOTO TAKEN 5/2/74 MF.D





NAME BOYDS, Md LOCATION CLOPPER Rd. AT RR BRIDGE

FACADE LOOKING E

PHOTO TAKEN 5/2/74 MFD



M: 18-8 podq - 2000



M: 18-8 Facade E Boyda 142 - :