M: 23-08 Gaither-Howard Houses Montgomery County, MD

The house known as the Gaither/Howard house, originally built in 1790, is located on a 75-acre parcel of land in the Patuxent River State Park on the North side of Damascus Road in rural northern Montgomery County. The property includes a primary residence, two oubuildings, a second stone residence, and a cemetery. The buildings are in severe runious condition. Beale Gaither, in 1790, was the builder of the 1-1/2 story, stone dwelling. The Gaither-Howard house came to include a 2-1/2 story, I-house addition, a 2-1/2 story, one-room frame extension and a one-story, one-room frame extension. Enoch George Howard, a freed black, after whom the property is also named, purchased it from the Gaither family in 1862. The Howard family retained ownership for 98 years. The property provides an illustration of the evolution of rural domestic building in Montgomery County and provides a historical link to two notable families in the county. Due to the severe deterioration, the Gaither-Howard houses and their outbuildings do not meet the Criteria in the Maryland Inventory of Historic Properties.

Not for publication Maryland codeMD code20833
N/A
N/A
7)
ildings tes ructures jects tal gister? NoX

Gaither/How	ventory of Historic Pr vard Houses County, Maryland	operties	Page 2	<u>M-23-08</u>
======================================	n or Use			
Historic Fu Cat: <u>I</u>	unctions (Enter categor DOMESTIC AGRICULTURE FUNERARY	ies from in Sub: <u>Two</u> <u>Two</u>	structions)	ngs
	nctions (Enter categori /ACANT/NOT IN USE			
	al Classification (Ent			
founda roof walls	(Enter categories from ation <u>Stone:Fieldstone</u> <u>Gable: Tin</u> <u>Stone: Fieldstone, Wo</u>	od: Clapboa		

Narrative Description (Describe the historic and current condition of the property.)

See Continuation Sheet No. <u>7-1</u>

Maryland Inventory of Historic Properties Gaither/Howard Houses Montgomery County, Maryland Inventory No. <u>M-23-08</u> Page 3

8. Statement of Significance

Applicable National Register Criteria (Mark "x" in one or more boxes for the criteria qualifying the property for National Register listing)

- _____ A Property is associated with events that have made a significant contribution to the broad patterns of our history.
- <u>X</u> B Property is associated with the lives of persons significant in our past.
- <u>X</u> C Property embodies the distinctive characteristics of a type, period, or method of construction or represents the work of a master, or possesses high artistic values, or represents a significant and distinguishable entity whose components lack individual distinction.
- _____ D Property has yielded, or is likely to yield information important in prehistory or history.

Criteria Considerations (Mark "X" in all the boxes that apply.)

- ____ A owned by a religious institution or used for religious purposes.
- _____ B removed from its original location.
- ____ C a birthplace or a grave.
- <u>X</u> D a cemetery.
- ____ E a reconstructed building, object, or structure.
- ____ F a commemorative property.
- ____ G less than 50 years of age or achieved significance within the past 50 years.

Maryland Inventory of Historic Properties Gaither/Howard Houses Montgomery County, Maryland

Inventory No. <u>M-23-08</u> Page 4

Areas of Significance (Enter categories from instructions) <u>ARCHITECTURE</u> <u>ETHNIC HERITAGE: Black</u> <u>AGRICULTURE</u>
Period of Significance <u>1790-1862</u> <u>1862-1960</u>
Significant Dates <u>1790</u> <u>1862</u>
Significant Person (Complete if Criterion B is marked above) Enoch George Howard, Beale Gaither
Cultural Affiliation
Architect/Builder
Narrative Statement of Significance (Explain the significance of

Narrative Statement of Significance (Explain the significance of the property.)

See Continuation Sheet No. <u>8-1</u>

Maryland Inventory of Historic Properties Gaither/Howard Houses Montgomery County, Maryland Inventory No. <u>M-23-08</u> Page 5

9. Major Bibliographical References

(Cite the books, articles, legal records, and other sources used in preparing this form.)

_____. Sergeant Murphy: Story of a Civil War Veteran. (Original copy housed in the Department of Natural Resources file for the Gaither-Howard House.)

Allen G. Noble and Richard K. Cleek, The Old Barn Book: A field guide to North American Barns and other Farm Structures. New Brunswick, NJ: Rutgers University Press, 1995.

Annals of Sandy Spring, Vols. I-V, Sandy Spring, MD.: Privately Printed.

Boyd, T.H.S., *History of Montgomery County*, 1879. Reprint. Baltimore, MD: Clearfield Comp., 1989.

Coleman, Peg. "As Slavery Flourishes, George Howard Wins Freedom and Land." *County Courier*. February 25, 1981. p A1 and A10.

Coleman, Margaret Marshall and Anne Dennis Lewis. *Montgomery County: A Pictorial History*. Norfolk, VA: The Donning Company. 1984.

Farqhuar, Roger Brooke. Old Homes and History of Montgomery County, MD. Silver Spring, MD., 1952, 1962.

Fly, Everett L. and La Barbara Wigfall. Northeastern Montgomery County Black Oral History Study. Np: 1983.

Hill-Talley, Barbara. "Howard -Holland Family Celebrates the Past & Present." The African American Times. July/August 1996, p A9.

MacMaster, Richard K. and Ray Eldon Hiebert. A Grateful Remembrance: The Story of Montgomery County, Maryland, 1776-1976. Rockville, MD.: Montgomery County Historical Society, 1976.

Montgomery County Historical Society, Rockville, MD., Vertical Files.

Montgomery County Land Records, Montgomery County, Maryland.

Mutual Assurance Society Records, Montgomery County Historical Society.

Maryland Inventory of Historic Properties Inventory No. <u>M-23-08</u> Gaither/Howard Houses Page 6 Montgomery County, Maryland

Nesbitt, Martha C. and Mary Reading Miller. *Chronicles of Sandy* Spring Friends Meeting and Environs. Sandy Spring, MD., 1987.

Noble, Allen G. and Richard K. Cleek. The Old Barn Book: A Field Guide to North American Barns and other Farm Structures. New Brunswick, NJ: Rutgers University Press, 1995.

Sandy Spring Museum, Sandy Spring, Maryland, Vertical Files.

Genealogical Abstracts, Montgomery County Sentinel 1855-1899.

Maps and Drawings and Photographs

Hopkins, G.M., comp. Atlas of Fifteen Miles around Washington, including the County of Montgomery, Maryland, 1879. Reprint. Rockville, MD.: Montgomery County Historical Society, 1975.

Martenet, Simon L. Martenet and Bond's Map of Montgomery County, 1865.

Maryland Inventory of Historic Properties Inventory No. <u>M-23-08</u> Gaither/Howard Houses Page 7 Montgomery County, Maryland

10. Geographical Data

Acreage of Property _____75.60 acres

Verbal Boundary Description (Describe the boundaries of the property.)

The Gaither-Howard House occupies Parcel # 150 on Montgomery County Tax Map HW.

Boundary Justification (Explain why the boundaries were selected.)

This parcel is part of a larger parcel of land that was associated with the property since the 18th century.

11. Form Prepared By
name/titleKimberly Williams/Michele Naru, Architectural Historians
organization M-NCPPC date_3-14-99
street & number_8787 Georgia Avenue telephone 301/563-3403
city or town_Silver Spring state MD_zip code 20910
12. Property Owner
12. Property Owner
12. Property Owner
13. Property Owner
14. Property Owner
15. State MD_zip code 20812
15. Street & number_580 Taylor Avenue telephone 410-260-8192
15. State MD_zip code 20833

MARYLAND INVENTORY OF HISTORIC	PROPERTIES
CONTINUATION SHEET	Inventory No. <u>M-23-08</u>
Section <u>7</u> Page <u>1</u>	Gaither-Howard Houses
	name of property
	Montgomery County, MD
	county and state

The house known as the Gaither/Howard House, originally built in 1790,¹ is located on a 75-acre parcel of land in the Patuxent River State Park. The property includes a primary residence, two oubuildings, a second stone residence with a single outbuilding, and a cemetery. The buildings are in severe runious condition.

ARCHITECTURAL DESCRIPTION

The primary residence--a 2-1/2 story stone I-house with a frame extension and a stone/frame rear ell--was built in four parts. The original section of the house, now the mid-section of the rear ell, was built in 1790 as a 1-1/2 story stone dwelling with a stone chimney. The house was enlarged by the addition of the stone Ihouse, now forming the main block. A frame, 2-1/2 story extension to the I-house was probably added in conjunction with the frame extension to the rear ell.

Exterior Description:

I-House:

Set upon a stone foundation, the 2-1/2 story stone structure is covered with a gable roof. The roof, sheathed with wood shingles and covered with standing seam metal, features one brick interior end chimney. A five-bay porch extends across the front elevation of the house.

The principal (south) elevation consists of an early 19th century stone structure and a mid-19th century frame extension. The stone structure includes the west, three bays, while the extension includes the east, three bays. The three-bay, west section consists of a central passage and flanking windows on the first story and three, symmetrical windows on the second story.

The three-bay, frame extension has a central entry and flanking windows on the first story and a single window located in the center bay of the second story. A brick chimney, located between these two blocks, was originally an interior end chimney for the stone structure. A single-story shed roof porch extends across the entire south elevation. It is set upon a stone foundation and has seven square columns.

The north elevation of the stone I-house addition contains a sideentry in the east bay of the first story and two, symmetrically-

¹From date stone which was located on the North gable of the original, 1-1/2 story dwelling, read B.G. 1790.

MARYLAND INVENTORY OF HISTORIC	PROPERTIES
CONTINUATION SHEET	Inventory No. <u>M 23-08</u>
	<u>Gaither/Howard Houses</u>
Section <u>7</u> Page <u>2</u>	name of property
	Montgomery County, MD
	county and state

placed windows in the second story. A single-story shed-roof porch extends across the north elevation of the stone structure. It is set upon a stone foundation and has three square columns.

The north elevation of the three-bay, frame extension's first and second story each have a window in the central bay.

The west elevation of the stone, I-house addition is one-room deep. The first and second story each have windows located in the rear bay. The third story has a small window located in the front bay.

The east elevation of the stone I-house addition is only slightly visible on the third story, where part of a small window is visible in the gable. The rest of the east elevation is covered by the addition of the frame extension. The east elevation of the frame extension is one-room deep. The first and second story each have windows located in the rear bay. The third story has a small window located in the front bay.

Rear ell:

The 1-1/2 story rear ell consists of the original 1790 stone structure and a mid-19th century one-story frame extension. The two-bay stone structure is set upon a stone foundation and is covered with a gable roof. The roof, sheathed in wood shingles and covered in standing seam metal, features a large stone exterior end chimney. The one-bay frame extension is clad with board and batten and is covered with a simple shed roof. The roof is sheathed with standing seam metal. This extension was probably added around the same time that the frame extension to this I-house was built.

The west elevation of the stone dwelling includes the inside, two bays of the ell, while the extension includes the one end bay. The first and second floor of the original dwelling's west elevation consists of one window in the back bay. The frame extension has a single window is centrally placed on this facade. The massive chimney, located between these two blocks, was originally an exterior end chimney for the 1-1/2 story stone dwelling.

The first floor of the stone structure's east elevation is not visible due to a one-story shed roof porch that extends across the elevation. This porch is in ruins, blocking the view of this floor. The second floor of the stone structure's east elevation has a single centrally placed window.

MARYLAND INVENTORY OF HISTORIC PROP	PERTIES
CONTINUATION SHEET	Inventory No. <u>M 23-08</u>
	<u>Gaither/Howard Houses</u>
Section <u>7</u> Page <u>3</u>	name of property
_	Montgomery County, MD
	county and state
=======================================	=======================================

Second Stone Dwelling (Howard House #2):

Howard House #2 is located NE of the Gaither/Howard House. This house is in very ruinous condition. The following is a description completed in 1979 by Bridget Deale:

This stone house is two stories with a single-story ell projecting from the rear (west) facade. A two-story frame section has been annexed to the north gable end. The main section has a three-bay east facade with a central doorway opening into the south room. A one-story screened porch spans this facade. Interior brick chimneys are located in both gable walls. The ell, which appears to have been constructed at the same time, has a two-bay south facade with a semi-external stone chimney on the west gable end.

In plan, the main section has two rooms on the first floor. Although mantels have been grossly vandalized, the pressed tin ceiling with a fleur-de-lis tin cornice still remains in the south room. This room also contained a boxed, corner staircase to the second floor. The second floor plan has an L-shaped hall, running along the south and west walls with three small rooms opening from it. The partition walls are frame, with vertical board sheathing. On both floors the major walls are plastered.

The rear ell is a single room with a large hearth with a wooden lintel spanning the opening; the present shelf is supported by brackets. The corner cupboard and the boxed staircase on the opposite wall both have narrow vertical beaded board sheathing. In the loft, there are small windows very close to the floor on the north and south walls. Window frames on both floors are beaded boards.

To the west of the kitchen wing, a second summer kitchen exists. This area, which is essentially a screened porch is accessible from both the main kitchen and the outside.

The frame addition to the north is two stories tall, one room up and one room down. It does not connect with the stone section on either floor. The frame section has been covered with asbestos shingles.

All three sections have standing seam tin roofs.

MARYLAND INVENTORY OF HISTORIC	PROPERTIES
CONTINUATION SHEET	Inventory No. <u>M 23-08</u>
	<u>Gaither/Howard Houses</u>
Section <u>7</u> Page <u>4</u>	name of property
	Montgomery County, MD
	county and state
=======================================	

Outbuildings for the Gaither-Howard House:

Outbuilding #2: This outbuilding is located to the north of the main house. The structure is in severe ruinous condition. It is thought that this building might have been a corn crib at one time, but the severe deterioration of the structure makes it difficult to determine.

Outbuilding #3: This outbuilding is located north of outbuilding #2. The only remaining portion of this structure is the stone foundation.

Outbuilding for the Howard House #2:

Outbuilding #1: This outbuilding is located west of the house. The structure is a simple frame outbuilding sheathed in vertical wood plank siding and covered with a gable roof sheathed in metal. The two openings are located in the gable end measuring 5' by 3'.

<u>Cemetery:</u>

The burial plot for the Howard house lies north of the Gaither Howard house.

The site has been maintained over the years. The tombstones are in good condition and a contemporary wood and wire fence has been placed to protect it from the cultivated fields that surround the site.

Tombstones read as follows:

- 1. Greenbury W. Jr., born Oct. 18, 1883, Died Mar. 10, 1915
- 2. Herbert R. Howard, born July 11, 1892, Died May 15, 1943
- 3. E. George Howard, born in Montgomery Co., Md Oct 11, 1814, Died January 14, 1895, peace, peace, rest.
- 4. Harriet E., beloved wife of George Howard, born June 12 A.D. 1818, died Dec. 22. 1882.
- 5. George S. Howard, 1876-1961
- 6. Laura E. Howard, 1880-1969
- 7. Hattie H. Brown, 1873-1965

MARYLAND INVENTORY OF HISTO	RIC PROPERTIES
CONTINUATION SHEET	Inventory No. <u>M-23-08</u>
Section <u>8</u> Page <u>1</u>	Gaither-Howard House
	name of property
	<u>Montgomery County, MD</u>
	county and state

STATEMENT OF SIGNIFICANCE

The Gaither-Howard houses are located in the Patuxent River State Park on the north side of Damascus Road in rural northern Montgomery County. Beale Gaither, in 1790, was the builder of the 1-1/2 story, stone dwelling. The Gaither-Howard house came to include a 2-1/2 story, I-house addition, a 2-1/2 story, one-room frame extension and a one-story, one-room frame extension.² Enoch George Howard, a freed black, after whom the property is also named, purchased it from the Gaither family in 1862. The Howard family retained ownership for 98 years. The property provides an illustration of the evolution of rural domestic building in Montgomery County and provides a historical link to two notable families in the county. Due to the severe deterioration, the Gaither-Howard houses and their outbuildings do not meet the Criteria of the Maryland Inventory of Historic Properties.

<u>Historic Context:</u>

This parcel of land was the original land tract called patented by Benjamin Gaither, as "Gaither's Forest."³ The original stone house was built in 1790 by Beale Gaither. Mr. Gaither is listed in the 1783 tax assessment as a farmer and owning property on a tract of land known as Mount Calvary. Beale Gaither died in 1839 and left his estate to his nephew Samuel R. Gaither. "To my nephew Samuel R. Gaither, I leave my dwelling plantation...and I give and devise my dwelling plantation...to my brother Frederick...after the death of my nephew Samuel R."⁴ Samuel R. Gaither did not die until August 17, 1860---but for whatever reason, Frederick Gaither obtained his brother's estate.⁵

Frederick Gaither died in 1843 and he left his estate to his "daughter Maria, wife of Samuel R. Gaither, the farm willed by Beale Gaither to him the Samuel R. in the event of his death..." After his death and that of his wife, the property was to be equally divided among the "daughters of my daughters Martha and Elizabeth Griffith and Rebecca Warfield and daughters of my son

²It is unclear when these additions and extensions were added.

³Referred in Montgomery County Courthouse Records, Deed Book EBP 36 Folio 234

⁴Montgomery County Courthouse, Will Book W Liber 154

⁵1855-1899 Sentinel, p137-138.

MARYLAND INVENTORY OF HISTORIC PROPE	ERTIES
CONTINUATION SHEET	Inventory No. <u>M23-08</u>
Section <u>8</u> Page <u>2</u>	Gaither-Howard House
	name of property
	Montgomery County, MD
	county and state

Perry..."6

In 1857, a slave and field foreman of the Gaither Family, Enoch George Howard bought freedom for himself and his wife Harriet, with \$3,000 of his savings, obtained from selling produce he cultivated from a small plot of land given to him by his original owner Beale Gaither.⁷

In March of 1860, Harriet, Enoch George Howard's wife, bought their five children from Samuel R. Gaither, (Greenbury, John, Mary, Alice, Maria, and Martha).⁸

In August of 1862, Enoch George Howard purchased the Gaither-Howard house and 289.5 acres from Frederick Gaither's grandchildren.⁹ Enoch George Howard prospered as a farmer and landowner, acquiring a total of 600 acres of land during his lifetime.¹⁰

In 1885, Enoch George Howard sold the house and 289.5 acres of land to his son, Greenbury. "Being part of the same land conveyed by Maria G. Griffith and others to George..."¹¹

(It is thought that this is when Greenbury Howard built Howard House #2.)

On January 14, 1895, Enoch George Howard died. The *Montgomery County Sentinel* stated upon his death that "he was an old and highly respected citizen." He had given land to found Howard Chapel (M23-11) and to establish a black school (built prior to 1879)¹² which was located on the east side of Howard Chapel Road

⁶Montgomery County Courthouse, Will Book Y Liber 253

⁷Coleman, Margaret Marshall and Anne Dennis Lewis. *Montgomery County a Pictorial History*. Norfolk, VA: Donning Company Publishers. 1984. p51.

⁸Montgomery County Courthouse, Deed Book JGH 8 Folio 36

⁹Montgomery County Courthouse, Deed Book JGH 8 Folio 671

¹⁰Coleman, p 51.

¹¹Montgomery County Courthouse, Deed Book EBP 36 Folio 234

 12 School is shown on the Hopkins's Map of 1879 as School No. 2, p 23.

MARYLAND INVENTORY OF HISTORIC	PROPERTIES		
CONTINUATION SHEET	Inventory No. <u>M23-08</u>		
Section <u>8</u> Page <u>3</u>	Gaither-Howard House		
	name of property		
	Montgomery County, MD		
	county and state		

south of the church.¹³

Enoch George Howard's estate was divided equally among his five children, (Greenbury, John, Mary Alice, Maria and Martha).¹⁴ In the next seven years, Greenbury Howard bought his sister Maria and Martha's portion of the estate.¹⁵

In 1927, Greenbury Howard died. He left his 300-acre estate to be divided between his wife, Mary M. Howard (100 acres), his sons, George Samuel and Daniel H. (199.5 acres), and a 1/2-acre of land to be used as a family burial ground.¹⁶ This is the present-day cemetery located on the site.

On January 19, 1960, Mary M. Howard and her sons sold their property and the 299.5 acres to Thomas Blair and Mary Virginia Middleton.¹⁷ Nine years later, Mr. Blair and Mrs. Middleton sold 200 acres of the 299.5 acres to the Maryland Department of Natural Resources(present owners) to be part of the Patuxent River State Park.¹⁸

¹³Sentinel, p 189.

14

Montgomery	County	Courthouse,	Will	Book	GCD Folio 227.
¹⁵ Montgomery	County	Courthouse,	Deed	Book	TD 2 Folio 222.
¹⁶ Montgomery	County	Courthouse,	Will	Book	PEW 9 Folio 79.
¹⁷ Montgomery	County	Courthouse,	Deed	Book	2859 Folio 206.
¹⁸ Montgomerv	County	Courthouse,	Deed	Book	3825 Folio 745.

Inventory No. <u>M-23-08</u> <u>Gaither/Howard House</u> name of property <u>Montgomery County, MD</u> county and state

HISTORIC CONTEXT:

Geographic Organization: Piedmont

Chronological/Development Period (s): Agricultural-Industrial Transition, 1815-1870 Industrial/Urban Dominance, 1870-1930 Modern Period, 1930-Present

Prehistoric/Historic Period Theme (s):

RESOURCE TYPE(S)

Category: Building, Site

Historic Environment: Rural

Historic Function (s): Architecture, Landscape Architecture and Community Planning; Social/Education/Cultural; Agriculture

Known Design Source: Unknown

Inventory No. M-23-08 Gaither/Howard House name of property Montgomery County, MD county and state

________ Chain of Title:

1790

Beale Gaither built the Gaither-Howard House (Date stone which was located on the north gable, read B.G. 1790)

1839

Beale Gaither died

March 26, 1839 Beale Gaither to Samuel R. Gaither and Frederick Gaither.

> Will States "to my nephew Samuel R. Gaither, I leave my dwelling plantation ...and I give and devise my dwelling plantation...to my brother Frederick ...after the death of my nephew Samuel R." (Will Book W Liber 154)

Frederick Gaither died. 1843

> Frederick Gaither to Maria G. Griffith, Martha Jane Griffith, Kate Ann Warfield, Maria G. Warfield, Deborah Jane Crowder.

> > Frederick devised to his "daughter Maria, Wife of Samuel R. Gaither, the farm willed by Beale Gaither to him the said Samuel R. In the event of his death..." After the death of himself and his wife the property was to be equally divided among the "daughters of my daughters Martha and Elizabeth Griffith and Rebecca Warfield and daughters of my son Perry..." (Book Y Liber 253)

Samuel Riggs Gaither died. (Sentinel, p137-138)

Maria G. Griffith, Martha J. Griffith, Kate Ann and Augustus Warfield, Maria G. and Israel G. Warfield, and Deborah Jane and Alexander N. Warfield to George Howard. 289.5 acres (Deed Book JGH 8 Folio 671)

December 22, 1882

Harriet E. Howard died. (From tombstone located in the cemetery plot at the Gaither-Howard House)

August 1, 1843

August 17, 1860

August 5, 1862

1895

1927

Inventory No. <u>M-23-08</u> <u>Gaither/Howard House</u> name of property <u>Montgomery County, MD</u> county and state

1885 Enoch George Howard sold the land he received from Maria G. Griffith et al, to his son, Greenbury. (Deed Book EBP 36 Folio 234)

Howard House #2 erected by Greenbury.

January 14, 1895 Enoch George Howard died. (From tombstone located in the cemetery plot at the Gaither Howard House).

> Estate is divided equally among his 5 children: Greenbury, John, Mary Alice, Maria and Martha. (Will Book GCD Folio 227)

January 1, 1898 Martha E. and John H. Murphy sold their portion of the division of the Howard estate to Martha's brother Greenbury Howard.

For \$408.75 the parcel of land known as lot 3. (Deed Book TD 2 Folio 222)

June 31, 1902 Maria and Jacob Oliver sell Maria's portion of the estate to her brother Greenbury Howard.

The parcel of land known as lot 1.

Greenbury Howard Died. (From tombstone located at the cemetery plot at the Gaither-Howard House)

August 29, 1927 Greenbury Howard to George S. Howard and Daniel H. Howard. The 300<u>+</u> acre estate of Greenbury Howard was divided as follows:

Gaither House property)

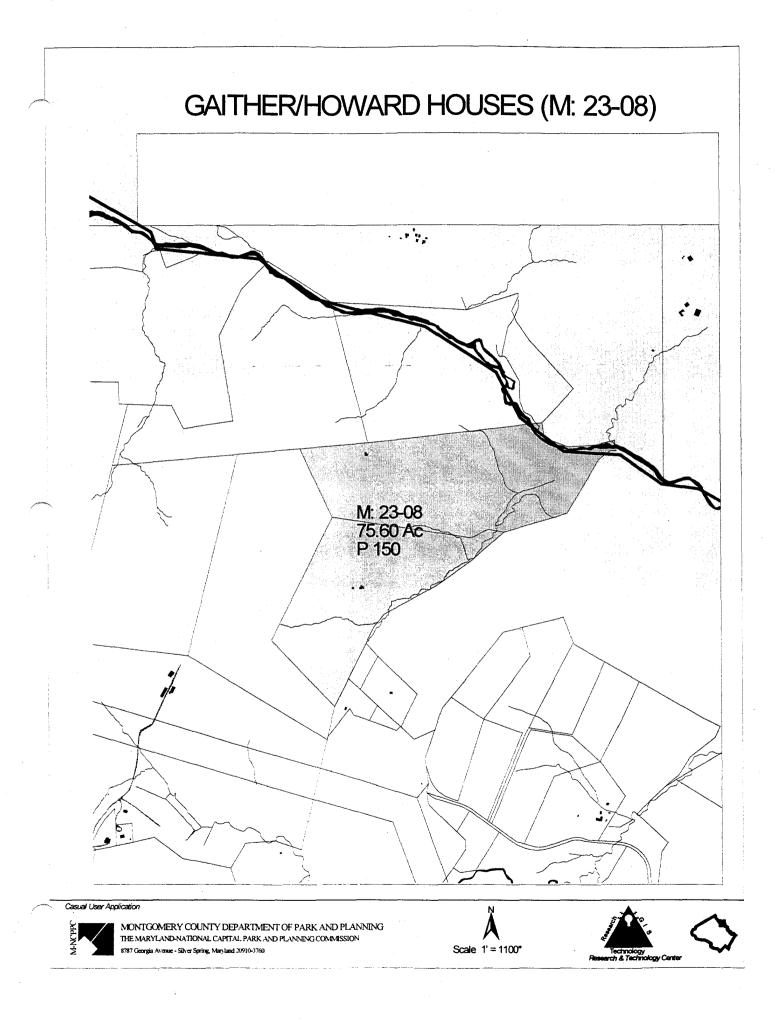
His wife received the farm of 100 acres (Will Book PEW 9 Folio 79)
 His sons, George Samuel and Daniel H. purchased for \$2,000 the remaining parcel of land.
 His sons, George Samuel and Daniel H. were left in trust 1/2 acre of land to

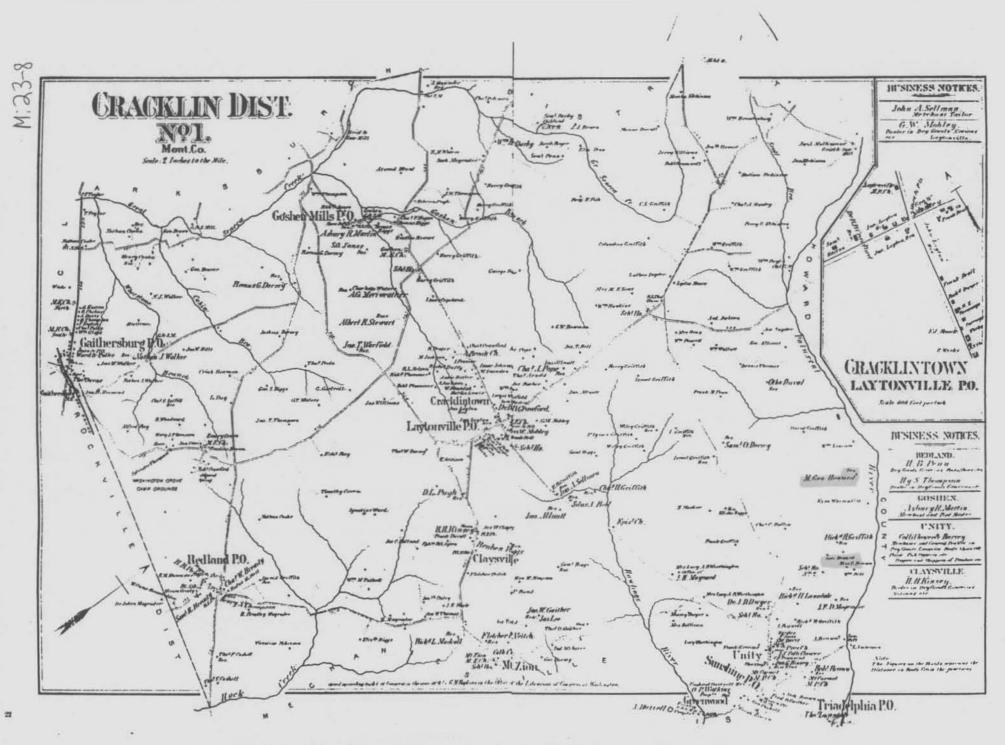
be used as a family burial ground. (The present day cemetery on the Howard-

Inventory No. <u>M-23-08</u> <u>Gaither/Howard House</u> name of property <u>Montgomery County, MD</u> county and state

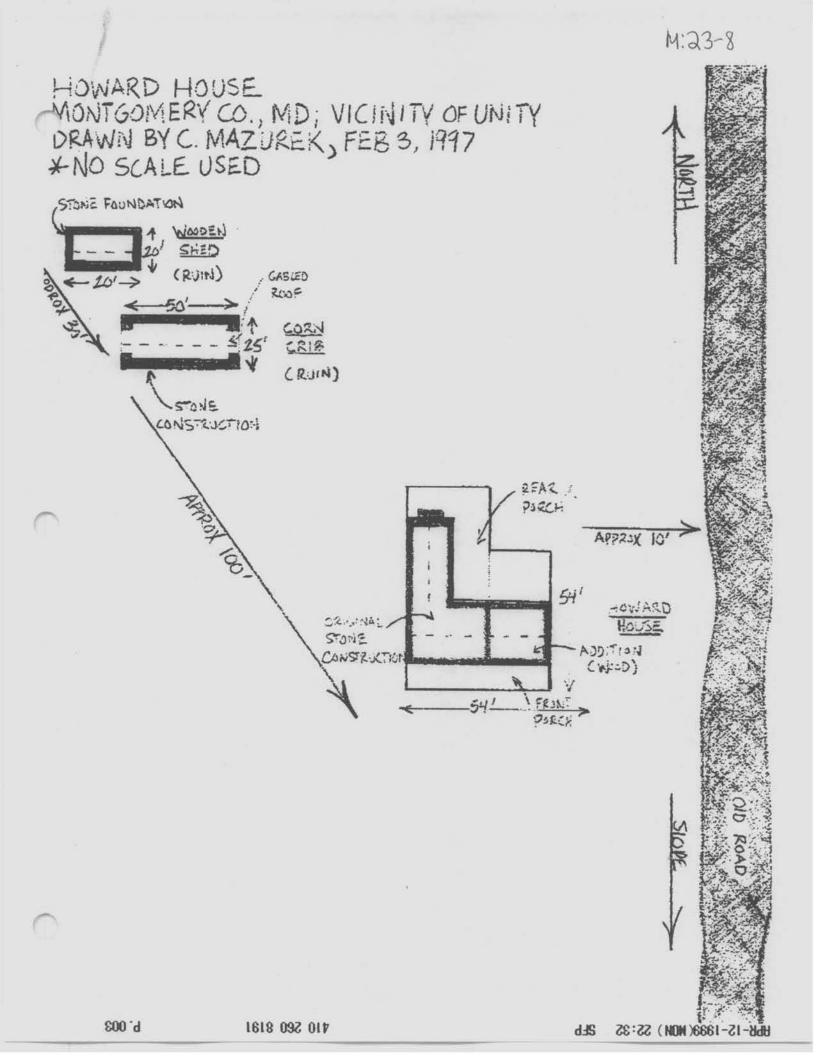
January 19, 1960 George Samuel Howard, Laura E. Howard, Daniel H. Howard and Mary M. Howard to Thomas Blair and Mary Virginia Middleton. 299.5 acres. (Deed Book 2859 Folio 206)

January 20, 1969 Thomas Blair and Mary Virginia Middleton to Maryland Department of Natural Resources. 200 acres <u>+</u> (Deed Book 3825 Folio 745)

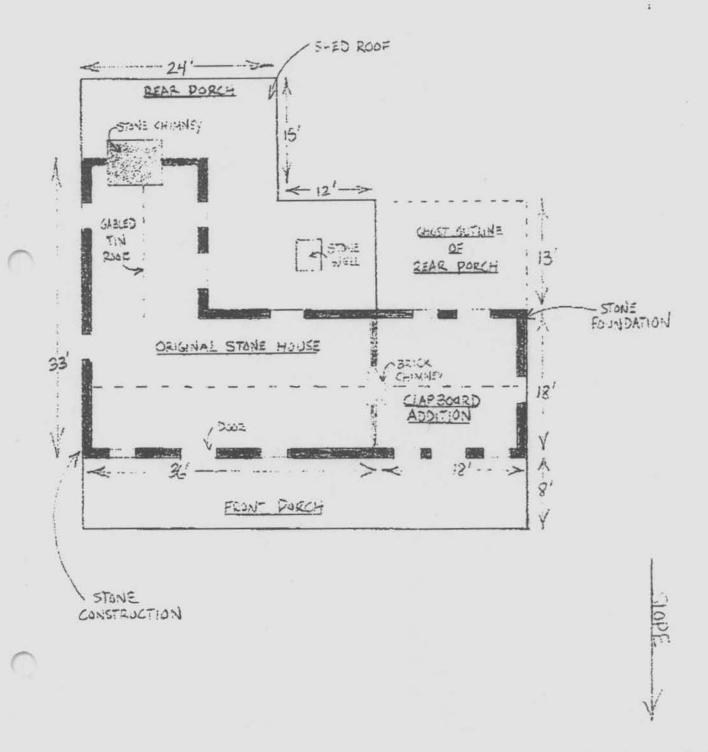




Hopkins, G.M., comp. Atlas of Fifteen Miles around Washington, including the County of Montgomery, Maryland, 1879. Reprint. Rockvil MD.: Montgomery County Historical Society, 1975.



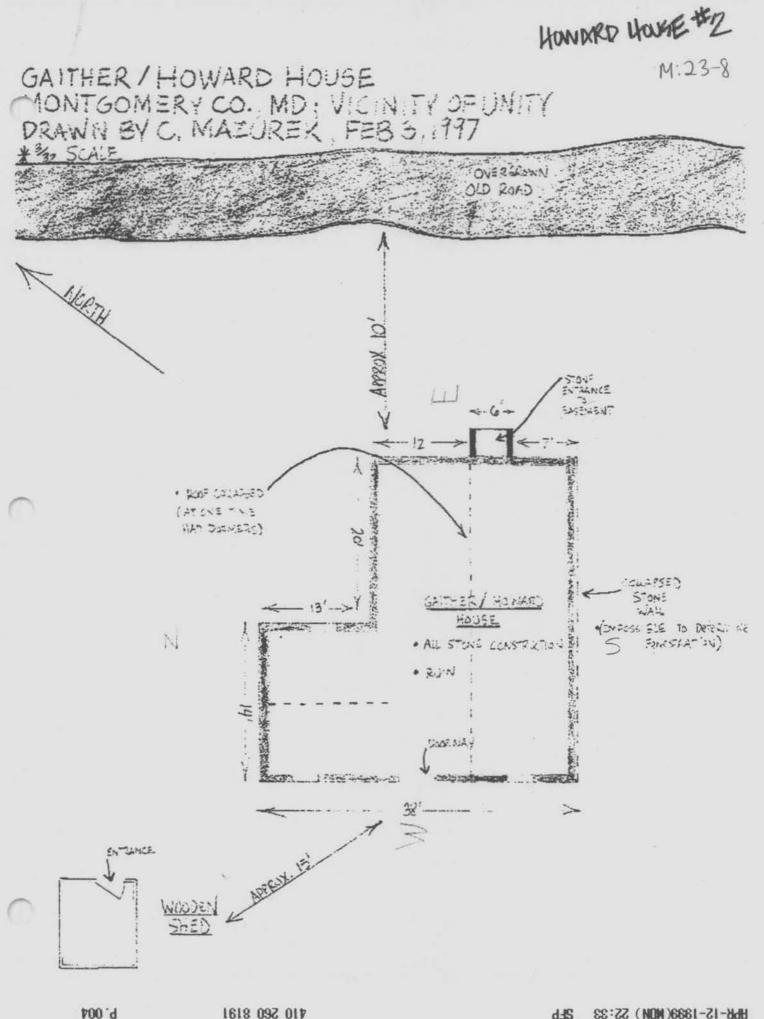
HOWARD HOUSE MONTGOMERY CO., MD; VICINITY OF UNITY DRAWN BY C. MAZUREK, FEB 3, 1997 *332 SCALE, GROSS MEASUREMENTS (OTHER FEATURES APPROXIMATED)



1618 092 017

M:23-8

NOR IL




10 260 8191

HPR-12-1999(MDN) 22:33 ddS






Mi 23-08 GATTHER-HOWARD HOUSE MONTGOMERT CO., MD MICHELE NARU 3-16-00 MARYLANDSHPO SOUTH ELEVATION OF 11



23-08 GATTHER-HOWARD HOUSE MONTGOMERY CO., MD MICHELE NARU 3-16-00 MARTUAND SHPO EAST ELEVATION 20F11




p. 23-08 GATTHER - HOWARD HOUSE MONTGOMERT CO., MD MICHAE NARU 3-16-00 MARTLAND SHOO NORTH ELEVATION 30F11



Mi 23-08 GATTHER-HOWARD HOUSE MONTGOMERY CO., MD MICHERENARU 3-16-09 MARTLAND SHPO WEST ELEVATION 40F11




23-08 HOWARD HOUSE +2 @ GAITHOR - HOWARD HOUSE MONTGOMERY CO., MD MICHELE NARU 3-110-00 MARTLAND SHPO WEST ELEVATION 50F11



23-08

HOWARD HOUSE #2@GAITHER-HOWARD HOUSE Mantigament co., MD MICHELE NARU 3-16-00 MARTUAND SHPO WEST ELEVATION, LOOKING THROUGH HOUSE TO EAST ELEVATION 100F11



23-08 GAITHER-HOWARD HOUSE Mattgamer co., MD MICHER NARU 3-16-00 MARTLAND SHPO WOODEN SHED; LOCATED NW OF HOWARD HOUSE #2 70F1



HOWARD COMETER T @ GMTHER HOWARD HOUSE MONTGOMERY CO., MD MICHELE NARU 3-16-99 MARTLAND SHPO CEMETERY LOCATED NORTH OF HOUSE # 2 80F11

12-08



23-08 HOWARD CEMETER @ GAITHER - HOWARD HOUSE Mantgamery co., MD MICHELE NARU 3-14-00 MARTLAND SHPO TOMBSTONE @ CEMETERY, LOCATED NORTH OF HOUSE #2 90F1



23-08 HOWARD CEMETER T & GATTHER - HOWARD HOUSE Margamer co., MD MICHELE NARU 3-10-00 MARTLAND GATPO CEMETERT, ENOCH GEORGE HOWARD + HARRIET HOWARD'S TOMBOTONES 10 OF 11



23-08

- HOWARD CEMETER T @ GAITHER HOWARD HOUSE MONTGOMERT CO., MD
- MICHELE NARU
- 3-16-99
- MARTLAND SHPO
- CENETERY, GREENBURT HOWARD'S TOMBOTONE (SON OF ENOCH GEORGE + HARRIET HOWARD) 11 OF 11

M; #23-8

16057417901 see revised forms

MARYLAND HISTORICAL TRUST WORKSHEET

NOMINATION FORM

for the NATIONAL REGISTER OF HISTORIC PLACES, NATIONAL PARKS SERVICE

	AND/OR HISTORIC:		an any an any an and an and an and an			
	Howard Ho	ouses		1		
2.	LOCATION			•		
	STREET AND NUMBER:					
	Damascus	Road				·
	CITY OR TOWN:			e de la composición d		
	Laytonsv	ille				
	STATE			COUNTY		
E	Maryland			Mont	qomery	
3.	CLASSIFICATION	r				
	CATEGORY (Check One)		OWNERSHIP		STATUS	ACCESSIBL TO THE PUB
	🗋 District 👹 Building	D Public	Public Acquisit	ion:	Occupied	Yest
	Site Structure	Private	🗌 🗌 İn Pro	Cess	Unoccupied	Restricted
	Object	Both	🗌 Being	Considered	Preservation wor	
					in progress	
	PRESENT USE (Check One or M	lore as Appropriete,)			
	Agricultural Go	overnment	Pork	Allana I	Transportation	Comments
			Private Reside		Cother (Specify)	
	Educational Mi		Religious		Ruins	
	Eniertainment Mu					and the second se
		soum	Scientific			
12)seum	Scientific	anna An an	1997 - Maria Barra and Santa a 1997 - Santa Santa and	
4	OWNER OF PROPERTY	Jeoun	Scientific			
4.	OWNER OF PROPERTY				Maruland a	s part o
.	OWNER OF PROPERTY			tate of	Maryland a	s part o
4	OWNER OF PROPERTY OWNER'S NAME: 1 house is proba Street and Number:	ably owned	by the S			
4.	OWNER OF PROPERTY OWNER'S NAME: 1 house is proba	ably owned	by the S			
4	OWNER OF PROPERTY OWNER'S NAME: 1 house is proba STREET AND NUMBER: the Patuxent City or town:	ably owned River Sta	by the S	The ot		
	OWNER OF PROPERTY OWNER'S NAME: 1 house is proba STREET AND NUMBER: the Patuxent CITY OR TOWN: Middleton Far LOCATION OF LEGAL DESC	ably owned River Sta cm tract RIPTION	by the S	The ot		
	OWNER OF PROPERTY OWNER'S NAME: 1 house is proba street and number: the Patuxent City or town: Middleton Far LOCATION OF LEGAL DESC COURTHOUSE, REGISTRY OF D	ably owned River Sta cm tract RIPTION DEEDS. ETC:	l by the S te Park.	The ot		
	OWNER OF PROPERTY OWNER'S NAME: 1 house is proba STREET AND NUMBER: the Patuxent City or town: Middleton Far LOCATION OF LEGAL DESC COURTHOUSE, REGISTRY OF C Montgomery Co	ably owned River Sta cm tract RIPTION DEEDS. ETC:	l by the S te Park.	The ot		
	OWNER OF PROPERTY OWNER'S NAME: 1 house is proba street and number: the Patuxent City or town: Middleton Far LOCATION OF LEGAL DESC COURTHOUSE, REGISTRY OF D	ably owned River Sta cm tract RIPTION DEEDS. ETC:	l by the S te Park.	The ot		
	OWNER OF PROPERTY OWNER'S NAME: 1 house is proba street and number: the Patuxent City or town: Middleton Far LOCATION OF LEGAL DESC COURTHOUSE, REGISTRY OF C Montgomery Co	ably owned River Sta cm tract RIPTION DEEDS. ETC:	l by the S te Park.	The ot		
	OWNER CF PROPERTY OWNER'S NAME: 1 house is proba street and number: the Patuxent City or town: Middleton Fan LOCATION OF LEGAL DESC COURTHOUSE, REGISTRY OF T Montgomery Co STREET AND NUMBER: CITY OR TOWN:	ably owned River Sta cm tract RIPTION DEEDS. ETC:	l by the S te Park.	The ot STATE:	<u>her is on t</u>	
	OWNER OF PROPERTY OWNER'S NAME: 1 house is proba STREET AND NUMBER: the Patuxent City or town: Middleton Far LOCATION OF LEGAL DESC COURTHOUSE, REGISTRY OF T Montgomery Co STREET AND NUMBER: CITY OR TOWN: ROCKVILLE	ably owned River Sta cm tract RIPTION DEEDS. ETC: Dunty Cour	l by the S te Park.	The ot STATE: STATE Mar	<u>her is on t</u>	
	OWNER OF PROPERTY OWNER'S NAME: 1 house is proba street and number: the Patuxent City or town: Middleton Far LOCATION OF LEGAL DESC COURTHOUSE, REGISTRY OF F Montgomery Co STREET AND NUMBER: CITY OR TOWN: ROCKVILLE Title Reference of	ably owned River Sta cm tract RIPTION DEEDS. ETC: DUNTY COUR OF CURRENT	l by the S te Park.	The ot STATE: STATE Mar	<u>her is on t</u>	
	OWNER OF PROPERTY OWNER'S NAME: 1 house is proba street and number: the Patuxent City or town: Middleton Far LOCATION OF LEGAL DESC COURTHOUSE, REGISTRY OF C Montgomery CC STREET AND NUMBER: CITY OR TOWN: ROCKVILLE Title Reference C REPRESENTATION IN EXIST	ably owned River Sta cm tract RIPTION DEEDS. ETC: DUNTY COUR OF CURRENT	l by the S te Park.	The ot STATE: STATE Mar	<u>her is on t</u>	
	OWNER OF PROPERTY OWNER'S NAME: 1 house is proba street and number: the Patuxent City or town: Middleton Far LOCATION OF LEGAL DESC COURTHOUSE, REGISTRY OF D Montgomery CC STREET AND NUMBER: CITY OR TOWN: ROCKVILLE Title Reference C REPRESENTATION IN EXIST TITLE OF SURVEY:	ably owned River Sta cm tract RIPTION DEEDS. ETC: DUNTY COUR OF CURRENT	l by the S te Park.	The ot STATE: STATE Mar	<u>her is on t</u>	
	OWNER OF PROPERTY OWNER'S NAME: 1 house is proba STREET AND NUMBER: the Patuxent City or town: Middleton Far LOCATION OF LEGAL DESC COURTHOUSE, REGISTRY OF T MONTGOMERY CO STREET AND NUMBER: CITY OR TOWN: ROCKVILLE Title Reference O REPRESENTATION IN EXIST TITLE OF SURVEY: NODE	ably owned River Sta cm tract RIPTION DEEDS. ETC: DUNTY COUR OF CURRENT	l by the S te Park. thouse	The ot STATE: STATE Mar Dok & Pg	her is on t yland . #):	he
	OWNER OF PROPERTY OWNER'S NAME: 1 house is proba street and number: the Patuxent City or town: Middleton Far LOCATION OF LEGAL DESC COURTHOUSE, REGISTRY OF T MONTGOMERY CO STREET AND NUMBER: CITY OR TOWN: ROCKVILLE Title Reference O REPRESENTATION IN EXIST TITLE OF SURVEY: NODE DATE OF SURVEY:	ably owned River Sta m tract RIPTION DEEDS. ETC: Dunty Cour of Current ING SURVEYS	l by the S te Park.	The ot STATE: STATE Mar	her is on t yland . #):	
	OWNER OF PROPERTY OWNER'S NAME: 1 house is proba STREET AND NUMBER: the Patuxent City or town: Middleton Far LOCATION OF LEGAL DESC COURTHOUSE, REGISTRY OF T MONTGOMERY CO STREET AND NUMBER: CITY OR TOWN: ROCKVILLE Title Reference O REPRESENTATION IN EXIST TITLE OF SURVEY: NODE	ably owned River Sta m tract RIPTION DEEDS. ETC: Dunty Cour of Current ING SURVEYS	l by the S te Park. thouse	The ot STATE: STATE Mar Dok & Pg	her is on t yland . #):	he
	OWNER OF PROPERTY OWNER'S NAME: 1 house is proba street and number: the Patuxent City or town: Middleton Far LOCATION OF LEGAL DESC COURTHOUSE, REGISTRY OF T MONTGOMERY CO STREET AND NUMBER: CITY OR TOWN: ROCKVILLE Title Reference O REPRESENTATION IN EXIST TITLE OF SURVEY: NODE DATE OF SURVEY:	ably owned River Sta m tract RIPTION DEEDS. ETC: Dunty Cour of Current ING SURVEYS	l by the S te Park. thouse	The ot STATE: STATE Mar Dok & Pg	her is on t yland . #):	he
	OWNER OF PROPERTY OWNER'S NAME: 1 house is proba STREET AND NUMBER: the Patuxent City or town: Middleton Far LOCATION OF LEGAL DESC COURTHOUSE, REGISTRY OF F Montgomery CC STREET AND NUMBER: CITY OR TOWN: ROCKVILLE Title Reference C REPRESENTATION IN EXIST TITLE OF SURVEY: NODE DATE OF SURVEY: DEPOSITORY FOR SURVEY RE	ably owned River Sta m tract RIPTION DEEDS. ETC: Dunty Cour of Current ING SURVEYS	l by the S te Park. thouse	The ot STATE: STATE Mar Dok & Pg	her is on t yland . #):	he

M:23-8

	(Check One)				
COMPLETION	Excellent	Good Fair	Deteriorated	Ruins	Unexposed
CONDITION		(Check One)		(Che	ck One)
	Alte	red 🗍 Uncitere	d	Moved	Original Site

The houses are both of stone construction. The north structure is probably older. It is two stories with a three bay main (south) facade. The central doorway is flanked by large windows; on the second floor are two smaller windows. To the north is a story and a half stone ell with dormer windows on both slopes of the roof. In plan, the house has two rooms on the main floor. The doorway is in the east room and the boxed stairs rise between the two rooms; triangular treads at the beginning of the straight run give access to the stairs from both rooms. The walls are plastered, with split lath over the studding. The chair rail is a beaded board capped by an ogee moulding. Door and window jambs are splayed and panelled. The second floor has a hallway with rooms opening on either side and with a doorway to the loft of the rear wing, The hall partition walls are vertical beaded boards with applied quarter round mouldings around the door openings. The hall has an alcove at the south end, where the stairs rise to the attic. The attic has rafter joists mortised, tenoned, and pegged at the ridge with collars half-lapped and nailed over pairs of rafters. At the lower end, a nailer supports the rafters.

The rear wing is a single room with a fireplace on the north wall. The opening has a stone lining. On either side of the fireplace are cabinets with moulded surrounds. The room is plastered over sawn lath. There is no direct access of the loft above.

The south house is two stories with a story and a half stone ell and a two-story frame section on the east end. The main section has a three bay south facade with a central doorway opening into the west room. At either end there are flush gable chimneys with brick stacks. The fireplaces in the two rooms of this section are both small. The west room has a boxed corner staircase to the second floor. The second floor plan has an L-shaped hall, running along the west and north walls, with three rooms opening off of it. The partition walls are frame, with vertical board sheathing. On both floors, the major walls are plastered

The ell has a two bay, west facade and a semi-external stone chimney on the north end. It is a single room on each floor. The ground floor has a large fireplace with a wooden lintel spanning the opening; the present shelf is supported by brackets. The corner cupboard west of the fireplace and the boxed staircase on the opposite wall both have narrow vertical beaded board sheathing. In the loft, there are small windows very close to the floor on the east and west walls. Window frames on both floors are beaded boards. EEINSTRUCTI

Ó

Z

5

The frame addition on the east end is two stories with one room on each floor. It is of fairly recent construction with sawn members throughout. It does not interconnect with the stone section on either floor.

There is a porch across the south facade and one across the rear facade that also jogs around the ell. The well housing sits on the rear porch.

M:23-8

2	ck One or More as Ap	propriate)		
	Pra-Columbian	16th Century	18th Century	20th Century
	15th Century	17th Century	19th Century	
PECIFIC DA	TE(5) (If Applicable	and Known)		
REAS OF SIG	NIFICANCE (Check	One or More as Appropria	nte)	
Abor i	ginal	Education	Political	Urban Planning
	Prehistoric	Engineering	Religion/Phi.	Other (Specify)
	Historic	Industry *	lesophy	
	griculture	[] Invention	Science	
	rchitecture	Landscope		
A	1	Architecture	Social/Human-	
	ommerce	Literature	itorian	
	ommunications	Military	Theater	
□ c	onservation	Music	Transportation	

L. Car

* STRUCTIONS

A . .

0. GEOGRAPHICAL DATA DEFINING A DECAMPLE CONTINUE CONSTRUCT DEFINING A DECAMPLE LOCATING THE PROPERTY CONCEPTION CONSTRUCT CONTREM Minutes Second NE 0 0 NE 0 0 0 NE 0 0 0 SE 0 0 0 1 0 ACREAGE OF NOMINATED PROPERTY INFORMETICS SCOREGE AND NOMETICS STREET AND NOMETICS STREET AND NOMETICS ST	
LATITUDE AND LONGITUDE COORDINATES DEFINING A RECTANGLE LOCATING THE PROPERTY OF LESS THAN TEN ACRES CORNER LATITUDE LATI	<u></u>
LATITUDE AND LONGITUDE COORDINATES DEFINING A RECTANGLE LOCATING THE PROPERTY CORMER LATITUDE LONGITUDE Degrees Minutes Seconds NE SE 0 APPROXIMATE ACREASE OF NOMINATED PROPERTY: Acreage Justification: I FORM PREPARED BY NAME AND TITLE: Christopher Owens, Park Historian OF AND TITLE: Christopher Owens, Park Historian OF AND TITLE: Christopher Owens, Park Historian STREET AND NUMBER: 2787 Georgia Avenue CITY OR TOWN: Significance of this property is:	
LATITUDE AND LONGITUDE COORDINATES DEFINING A RECTANGLE LOCATING THE PROPERTY CORMER LATITUDE LONGITUDE Degrees Minutes Seconds NE SE 0 APPROXIMATE ACREASE OF NOMINATED PROPERTY: Acreage Justification: I FORM PREPARED BY NAME AND TITLE: Christopher Owens, Park Historian OF AND TITLE: Christopher Owens, Park Historian OF AND TITLE: Christopher Owens, Park Historian STREET AND NUMBER: 2787 Georgia Avenue CITY OR TOWN: Significance of this property is:	
LATITUDE AND LONGITUDE COORDINATES DEFINING A RECTANGLE LOCATING THE PROPERTY CORMER LATITUDE LONGITUDE Degrees Minutes Seconds NE SE 0 APPROXIMATE ACREASE OF NOMINATED PROPERTY: Acreage Justification: I FORM PREPARED BY NAME AND TITLE: Christopher Owens, Park Historian OF AND TITLE: Christopher Owens, Park Historian OF AND TITLE: Christopher Owens, Park Historian STREET AND NUMBER: 2787 Georgia Avenue CITY OR TOWN: Significance of this property is:	
LATITUDE AND LONGITUDE COORDINATES DEFINING A RECTANGLE LOCATING THE PROPERTY CORNER LATITUDE LONGITUDE CONSISTUDE NE SE CONSISTUDE NE CONSISTUDE CONSISTOR CONSIST	
LATITUDE AND LONGITUDE COORDINATES DEFINING A RECTANGLE LOCATING THE PROPERTY CORMER LATITUDE LONGITUDE Degrees Minutes Seconds NE SE 0 APPROXIMATE ACREASE OF NOMINATED PROPERTY: Acreage Justification: I FORM PREPARED BY NAME AND TITLE: Christopher Owens, Park Historian OF AND TITLE: Christopher Owens, Park Historian OF AND TITLE: Christopher Owens, Park Historian STREET AND NUMBER: 2787 Georgia Avenue CITY OR TOWN: Significance of this property is:	
LATITUDE AND LONGITUDE COORDINATES DEFINING A RECTANGLE LOCATING THE PROPERTY CORMER LATITUDE LONGITUDE Degrees Minutes Seconds NE SE 0 APPROXIMATE ACREASE OF NOMINATED PROPERTY: Acreage Justification: I FORM PREPARED BY NAME AND TITLE: Christopher Owens, Park Historian OF AND TITLE: Christopher Owens, Park Historian OF AND TITLE: Christopher Owens, Park Historian STREET AND NUMBER: 2787 Georgia Avenue CITY OR TOWN: Significance of this property is:	
LATITUDE AND LONGITUDE COORDINATES DEFINING A RECTANGLE LOCATING THE PROPERTY CORNER LATITUDE LONGITUDE CONSISTUDE NE SE CONSISTUDE NE CONSISTUDE CONSISTOR CONSIST	
LATITUDE AND LONGITUDE COORDINATES DEFINING A RECTANGLE LOCATING THE PROPERTY CORMER LATITUDE LONGITUDE Degrees Minutes Seconds NE SE 0 APPROXIMATE ACREASE OF NOMINATED PROPERTY: Acreage Justification: I FORM PREPARED BY NAME AND TITLE: Christopher Owens, Park Historian OF AND TITLE: Christopher Owens, Park Historian OF AND TITLE: Christopher Owens, Park Historian STREET AND NUMBER: 2787 Georgia Avenue CITY OR TOWN: Significance of this property is:	
OEFINING A RECTANGLE LOCATING THE PROPERTY OF LESS THAN THE POINT OF A PROPERTY CORNER LATITUDE LONGITUDE Degrees Minutes Seconds 0 NE 0 SE 0 SE 0 APPROXIMATE ACREAGE OF NOMINATED PROPERTY: Acreage Justification: Acreage Justification: I. FORM PREPARED BY NAME AND TITLE: Christopher Owens, Park Historian OHEANIZATION DATE MME AND TITLE: 7 Nov 74 STREET AN NUMBER: State S787 Georgia Avenue City of Town: Significance of this property is:	
OF LEST TAN TEN ACRES OF LEST TAN TEN ACRES OF LEST TAN TEN ACRES Degrees Minutes Seconds O LATITUDE NE O O O SE O O O ACreage Justification: Acreage Justification: I. FORM PREPARED BY NAME AND TITLE: Christopher Owens, Park Historian OF Case of Town: Silver Spring Significance of this property is:	
NW Degrees Minutes Seconds Degrees Minutes Seconds Degrees Minutes Seconds NE 0 0 0 0 SE 0 0 0 0 APPROXIMATE ACREAGE OF NOMINATED PROPERTY: Acreage Justification: Degrees Minutes Seconds Degrees Minutes Seconds I. FORM PREPARED BY 0 0 0 0 0 NMME AND STILE: Christopher Owens, Park Historian 0 0 0 OFAMIZATION DATE 0 0 0 M-NCPPC 7 Nov 74 0 0 0 STREET AND NUMBER: 8787 Georgia Avenue 0 0 0 City or Town: State Liaison Officer Review: (Office Use Only) Significance of this property is: 0	
NW 0 0 0 SE 0 0 0 APPROXIMATE ACREAGE OF NOMINATED PROPERTY: Acreage Justification: Acreage Justification: I. FORM PREPARED BY NAME AND TITLE: Christopher Owens, Park Historian: DreamZation M-NCPPC STREET AND NUMBER: 8737 Georgia Avenue City or Town: Silver Spring Maryland 2: State Liaison Officer Review: (Office Use Only) Significance of this property is:	
SE • • • APPROXIMATE ACREAGE OF NOMINATED PROPERTY: Acreage Justification: Acreage Justification: • • I. FORM PREPARED BY • • NAME AND TITLE: • • Christopher Owens, Park Historian • • ORGANIZATION • • M-NCEPC 7 Nov 74 • STREET AND NUMBER: \$TATE • Silver Spring • Maryland 2: State Liaison Officer Review: (Office Use Only) • Significance of this property is: • •	#CON0 7
SW 0 APPROXIMATE ACREAGE OF NOMINATED PROPERTY: Acreage Justification: 1. FORM PREPARED BY NAME AND TITLE: Christopher Owens, Park Historian DEGANIZATION M-NCPPC THEET AND NUMBER: 8787 Georgia Avenue CITY OR TOWN: STATE Silver Spring Maryland 2: State Liaison Officer Review: (Office Use Only) Significance of this property is:	
APPROXIMATE ACREAGE OF NOMINATED PROPERTY: Acreage Justification: I. FORM PREPARED BY NAME AND TITLE: Christopher Owens, Park Historian ORGANIZATION M-NCPPC STREET AND NUMBER: 8787 Georgia Avenue CITY OR TOWN: Silver Spring Maryland 2. State Liaison Officer Review: (Office Use Only) Significance of this property is:	
Acreage Justification: Acreage Justification: FORM PREPARED BY NAME AND TITLE: Christopher Owens, Park Historian M-NCPPC M-NCPPC T Nov 74 STATE 7 Nov 74 State Liaison Officer Review: (Office Use Only) Significance of this property is:	-
I. FORM PREPARED BY NAME AND TITLE: Christopher Owens, Park Historian OPGANIZATION M-NCPPC 3TREET AND NUMBERS: 8787 Georgia Avenue Citty off Town: Silver Spring State Liaison Officer Review: (Office Use Only) Significance of this property is:	
I. FORM PREPARED BY NAME AND TITLE: Christopher Owens, Park Historian ORGANIZATION M-NCPPC STREET AND NUMBER: 8787 Georgia Avenue CITY OR TOWN: Silver Spring State Liaison Officer Review: (Office Use Only) Significance of this property is:	
I. FORM PREPARED BY NAME AND TITLE: Christopher Owens, Park Historian ORGANIZATION M-NCPPC STREET AND NUMBER: 8787 Georgia Avenue CITY OR TOWN: Silver Spring State Liaison Officer Review: (Office Use Only) Significance of this property is:	
1. FORM PREPARED BY NAME AND TITLE: Christopher Owens, Park Historian ORGANIZATION M-NCPPC STREET AND NUMBER: 8787 Georgia Avenue CITY OR TOWN: Silver Spring State Liaison Officer Review: (Office Use Only) Significance of this property is:	
1. FORM PREPARED BY NAME AND TITLE: Christopher Owens, Park Historian ORGANIZATION M-NCPPC STREET AND NUMBER: 8787 Georgia Avenue CITY OR TOWN: Silver Spring State Liaison Officer Review: (Office Use Only) Significance of this property is:	
1. FORM PREPARED BY NAME AND TITLE: Christopher Owens, Park Historian ORGANIZATION M-NCPPC STREET AND NUMBER: 8787 Georgia Avenue CITY OR TOWN: Silver Spring State Liaison Officer Review: (Office Use Only) Significance of this property is:	
1. FORM PREPARED BY NAME AND TITLE: Christopher Owens, Park Historian ORGANIZATION M-NCPPC STREET AND NUMBER: 8787 Georgia Avenue CITY OR TOWN: Silver Spring State Liaison Officer Review: (Office Use Only) Significance of this property is:	
1. FORM PREPARED BY NAME AND TITLE: Christopher Owens, Park Historian ORGANIZATION M-NCPPC STREET AND NUMBER: 8787 Georgia Avenue CITY OR TOWN: Silver Spring State Liaison Officer Review: (Office Use Only) Significance of this property is:	
1. FORM PREPARED BY NAME AND TITLE: Christopher Owens, Park Historian ORGANIZATION M-NCPPC STREET AND NUMBER: 8787 Georgia Avenue CITY OR TOWN: Silver Spring State Liaison Officer Review: (Office Use Only) Significance of this property is:	
1. FORM PREPARED BY NAME AND TITLE: Christopher Owens, Park Historian ORGANIZATION M-NCPPC STREET AND NUMBER: 8787 Georgia Avenue CITY OR TOWN: Silver Spring State Liaison Officer Review: (Office Use Only) Significance of this property is:	
1. FORM PREPARED BY NAME AND TITLE: Christopher Owens, Park Historian ORGANIZATION M-NCPPC STREET AND NUMBER: 8787 Georgia Avenue CITY OR TOWN: Silver Spring State Liaison Officer Review: (Office Use Only) Significance of this property is:	
1. FORM PREPARED BY NAME AND TITLE: Christopher Owens, Park Historian ORGANIZATION M-NCPPC STREET AND NUMBER: 8787 Georgia Avenue CITY OR TOWN: Silver Spring State Liaison Officer Review: (Office Use Only) Significance of this property is:	
I. FORM PREPARED BY NAME AND TITLE: Christopher Owens, Park Historian ORGANIZATION M-NCPPC STREET AND NUMBER: 8787 Georgia Avenue CITY OR TOWN: Silver Spring State Liaison Officer Review: (Office Use Only) Significance of this property is:	
I. FORM PREPARED BY NAME AND TITLE: Christopher Owens, Park Historian ORGANIZATION M-NCPPC STREET AND NUMBER: 8787 Georgia Avenue CITY OR TOWN: Silver Spring State Liaison Officer Review: (Office Use Only) Significance of this property is:	<u>t</u>
I. FORM PREPARED BY NAME AND TITLE: Christopher Owens, Park Historian ORGANIZATION M-NCPPC STREET AND NUMBER: 8787 Georgia Avenue CITY OR TOWN: Silver Spring State Liaison Officer Review: (Office Use Only) Significance of this property is:	
NAME AND TITLE: Christopher Owens, Park Historian ORGANIZATION M-NCPPC STREET AND NUMBER: 8787 Georgia Avenue CITY OR TOWN: Silver Spring State Liaison Officer Review: (Office Use Only) Significance of this property is:	
Christopher Owens, Park Historian a contraction Date ORGANIZATION Date M-NCPPC 7 Nov 74 STREET AND NUMBER: 8787 Georgia Avenue CITY OR TOWN: STATE Silver Spring Maryland 2. State Liaison Officer Review: (Office Use Only) Significance of this property is:	
ORGANIZATION DATE M-NCPPC 7 Nov 74 STREET AND NUMBER: 8787 Georgia Avenue CITY OR TOWN: STATE Silver Spring Maryland 2. State Liaison Officer Review: (Office Use Only) Significance of this property is:	.×.
STREET AND NUMBER: 8787 Georgia Avenue CITY OR TOWN: Silver Spring Aryland 2. State Liaison Officer Review: (Office Use Only) Significance of this property is:	642)
8787 Georgia Avenue CITY OR TOWN: Silver Spring Maryland 2 State Liaison Officer Review: Office Use Only) Significance of this property is:	
CITY OR TOWN: STATE Silver Spring Maryland 2. State Liaison Officer Review: (Office Use Only) Significance of this property is:	
Silver Spring Maryland 2. State Liaison Officer Review: (Office Use Only) Significance of this property is:	-
2. State Liaison Officer Review: (Office Use Only) Significance of this property is:	
Significance of this property is:	R.M. G. Star and Printers
Significance of this property is:	
National State Local	
	, j

M:23-8

SEE INSTRUCTIONS

M:23-8

THE MARYLAND-NATIONAL CAPITAL PARK AND PLANNING COMMISSION E227 Georgia Allande • Eaver Spring, Mary and 20310 Strut.

FOR ADDITIONAL INFORMATION

See correspondence dated

82 5

ACTION TAKEN

Planning Board voted unanimously to confirm the Historic Preservation Commission's recommendation not to place the 24 sites on the Master Plan and not to keep them on the Locational Atlas.

24 Sites Removed From Historical Atlas on April 29, 1982

	SITE	INDEX NO.	DEP CASE NO.
1.	Moxley Log Cabins	10/2	10-1-60, 10-1-57, 10-1-58
2.	Mary Day House	10/9	10-2-181
3.	Glaze Log House	10/22	10-2-222
4.	Middleton King Farm	10/25	14-2-94
5.	Thomas Hilton Farm	11/8	10-2-29
6.	Sellman Station	12/14	7-1-366
7.	William T. Poole House	12/16	7-1-315
8.	McKendree Bowman Farm	14/1	10-6-135
9.	Abandoned Log House	14/19	10-3-24
10.	Sylvester Burns House	14/23	10-3-29
11.	William Soper House	14/30	10-3-17
12.	A Mullinix Log House	15/11	10-4-286
13.	Etchinson Log House	15/18	11-3-148 .
14.	Caleb Carr House	15/68	13-2-4
15.	Ashton Acres Farm	15/69	12-2-17A
16.	James Dawson Farm	18/22	18-2-93
17.	Americus Dawson Farm	18/27	9-3-44
18.	Brownstown School	18/29	
19.	Caven/Sabine Farm	22/5	11-2-228A
20.	Cooke's Range/Pope Farm	22/22	11-2-223
21.	Howard Log Cabin	23/8	11-4-85
22.	Jones/Claggett Farm	24/14	9-4-154
23.	Travilah Town Hall	25/10	9-2-223
24.	Mills House	24/15	

M:23-8



#23-8

NAME

LOCATION HOWARD PROP. N OF DAMASCUS Zd. UNITY, Md. FACADE SW PHOTO TAKEN 11/7/74 MDWYER



#23-8

NAME

LOCATION HOWARD PROP. (NEAR RIVER) N OF DAMASCUS Rd. UNITY, Md. FACADE NE

PHOTO TAKEN 11/7/74 MOWVER



#23-8

NAME

LOCATION PATUKENT STATE PARK N. OF DAMASCUS Rd UNITY, Md.

FACADE SW

PHOTO TAKEN 1/1/14 MOUVER