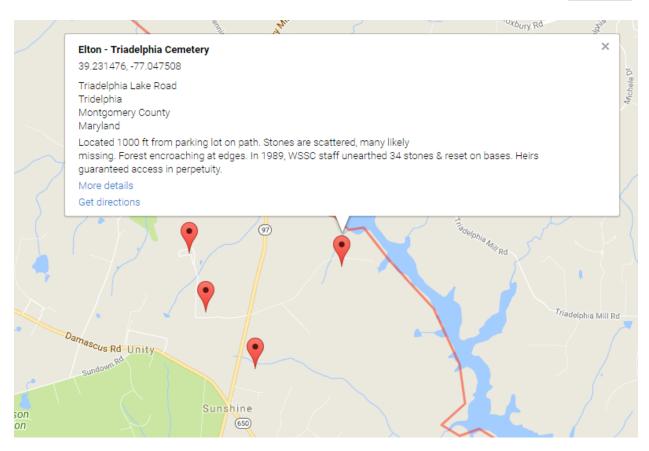
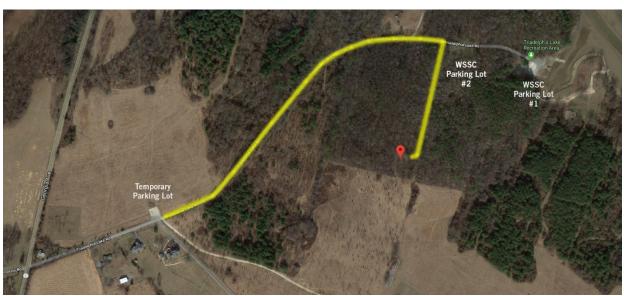


MONTGOMERY COUNTY CEMETERY INVE	NTORY REVISITED			
BURIAL SITE INFORMATION				
Name: Triadelphia Cemetery	Inventory ID: 175			
Alternate name:				
Address: In the vicinity of Triadelphia Lake Rd near WSSC Parking Lot #2, Brookeville (see map)				
Website:				
GPS coordinates: Latitude: 39.231476 Longitude: -77.047508				
FindaGrave: https://www.findagrave.com/cemetery/80926				
BURIAL SITE TYPE				
Category: Religious Community Family African American Other:				
BURIAL SITE EVALUATION				
Setting/location description: 🛛 Rural 🔲 Urban 🔲 Suburban 🖾 Wooded	☐ Other:			
General condition (See conditions sheet): Excellent Good Fair	☐ Poor ☐ None			
Is there a formal entrance? ☐ Yes ☐ No Accessibility: ☐	Inaccessible			
Is cemetery active (recent burials)? Yes No Is there a cemetery sign: Yes No				
Is cemetery being maintained? Yes Minimal No (If yes, note care)	aker's name below)			
Are there visible markers? ✓ Yes ✓ No Approximate number of burials/visible markers: 22	Date ranges: 1815–1899			
Description: (markers, materials, arrangement, landscaping/vegetation, fence, paths and roads, etc.)				
.25-acre cemetery located deep in the WSSC-owned forest (requires moderate hiking ability)				
4 distinct areas of burial in the four corners. Possibly unmarked burials in				
Granite and marble grave markers (some from Lough in Frederick). 3 have	ve no etched information at all.			
BURIAL SITE CONTACT				
Name: Washington Suburban Sanitation Commission (WSSC)				
Relationship to burial site: Owner Advocacy contact				
Address:	Phone:			
City: State:	ZIP Code:			
BURIAL SITE SURVEYOR				
Name: Glenn Wallace Survey Date: 10/7/2018	Time spent: 60 min			
Address:	Phone:			
Email:				
Photographer: Glenn Wallace				
COMMENTS				
Suggestions for follow-up:				
• It seems that a neighboring farmer is cutting the grass. Should be checked regularly.				
• Ground probing or GPR in the middle to detect fallen stones or human remains.				
• The wooden cemetery sign that was there in 2000 is now gone. Should be replaced with a metal sign. Safety issues, invasive vegetation removal, fence removal/restoration, signage, trash, erosion, vandalism:				
• If possible, park in Parking Lot 2. Facing south, go to far right of the lot a				
Anything of significance about this cemetery?	ind wark .23-mile into woods. (see map)			
Burial location of workers and their family members from the former Trial				
in 1809, was flooded in 1943, and destroyed to make way for the Triadelphia Reservoir. SOURCES				
Cite sources used and resources available:				
https://mht.maryland.gov/secure/medusa/PDF/Montgomery/M;%2023-38.pdf				
• https://www.hmdb.org/marker.asp?marker=362				
• https://www.youtube.com/watch?v=32KZk9gkRao				

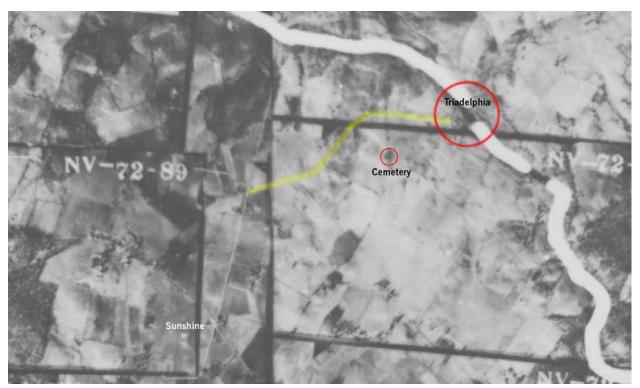






If possible, park in WSSC Parking Lot #2, now covered in grass. (If the security gate is down, park at the temporary parking lot and walk ½-mile along the road to WSSC Parking Lot #2) Continue walking 1/4-mile south through the woods along the pathway marked in yellow above to get to the cemetery. (DO NOT CUT DIRECTLY THROUGH THE WOODS)





Location of Triadelphia in 1938, now under the reservoir.



Montgomery County Cemetery Inventory Photograph Log

Cemetery Name: Triadelphia Cemetery		Inventory ID: 175	
Photographer: Glenn Wallace Date: 10/7/2		Date: 10/7/2018	
Time	Photo No.	Description and direction you are facing	
3:50 pm	1	Entrance to Parking Lot 2 from Triadelphia Lake Road, facing east	
I	2	Entrance to path from Parking Lot 2 to the immediate right, facing south	
I	3	Initial view to cemetery from path, facing southwest	
I	4	Panoramic from south to west to north at cemetery entrance	
I	5	Panoramic from west to north to east	
I	6	Panoramic from east to north to west	
4:05 pm	7	Mr. Robert Hines who helps keep this cemetery maintained	



1. Entrance to Parking Lot 2 from Triadelphia Lake Road, facing east





2. Entrance to path from Parking Lot 2 to the immediate right, facing south



3. Initial view to cemetery from path, facing southwest





4. Panoramic from south to west to north at cemetery entrance



5. Panoramic from west to north to east



6. Panoramic from east to north to west





7. Mr. Robert Hines who helps keep this cemetery maintained