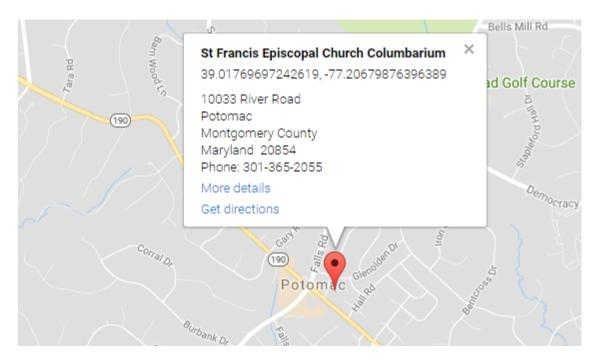
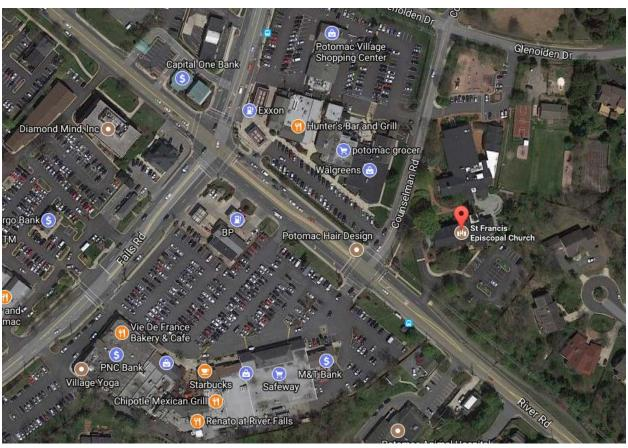


MONTGOMERY COUNTY CEMETERY INVENTORY REVISITED						
BURIAL SITE INFORMATION						
Name: St. Francis Episcopal Church Colu	mbarium		Inventory ID: 195			
Alternate name:			, ,			
Address: 10033 River Road, Potomac						
Website: https://stfrancispotomac.org/						
GPS coordinates: Latitude: 39.017678		Longitude: -77.20678	1			
FindaGrave: https://www.findagrave.com/cemetery/2302097						
BURIAL SITE TYPE						
Category: Religious Community Family African American Other:						
BURIAL SITE EVALUATION						
Setting/location description: Rural	Urban Subur	ban 🗌 Wooded 🔲	Other:			
General condition (See conditions sheet):	Excellent	Good	Poor None			
	No	Accessibility: Inacc	cessible 🛛 By foot 🖾 By car			
Is cemetery active (recent burials)? Yes No Is there a cemetery sign: Yes No						
Is cemetery being maintained? X Yes	Minimal No	(If yes, note caretaker's				
Are there visible markers? ☑ Yes ☐ No	Approximate nu burials/visible m		Date ranges: 1965-2019			
Description: (markers, materials, arrangement, landscaping/vegetation, fence, paths and roads, etc.)						
Stone-walled garden located behind church with nameplates on wall cap stones						
	BURIAL SIT	TE CONTACT				
Name: St. Francis Episcopal Church						
Relationship to burial site: Owner		Advocacy contact: Fr.	Mark Michael, Minister			
Address: 10033 River Road			Phone: 301-365-2055			
City: Potomac	State: MD		ZIP Code: 20854			
	BURIAL SIT	E SURVEYOR				
Name: Jeff Miller	Survey Date: 3/2	5/2018	Time spent:			
Address:			Phone:			
Email:	Email:					
Photographer: Jeff Miller						
COMMENTS						
Suggestions for follow-up:						
· N/A						
Safety issues, invasive vegetation removal, fence removal/restoration, signage, trash, erosion, vandalism:						
· N/A						
Anything of significance about this cemetery?						
• N/A						
SOURCES						
Cite sources used and resources available:						









Montgomery County Cemetery Inventory Photograph Log

Cemetery Name: St. Francis Episcopal Church Columbarium		Inventory ID: 195		
Photographer: Jeff Miller		Date: 3/25/2018		
Time	Photo No.	Description and direction you are facing (Ex: detail of wall around Carr plot facing North)		
5:10 pm	1	Approach from driveway, facing north-east		
5:10 pm	2	Breezeway entrance to columbarium garden, facing north-east		
5:10 pm	3	Center of columbarium garden from breezeway, facing north-east		
5:10 pm	4	Panoramic from west to north to east		
5:10 pm	5	Panoramic from east to south to west		
5:10 pm	6	Half-wall columbarium, niches under cap stones, facing south		
5:10 pm	7	Half-wall columbarium, niches under cap stones, facing north		
5:10 pm	8	Half-round columbarium, niches under cap stones, facing north		
5:10 pm	9	Typical cap stone over inurnment niches		




1. Approach from driveway, facing north-east





2. Breezeway entrance to columbarium garden, facing north-east



3. Center of columbarium garden from breezeway, facing north-east



4. Panoramic from west to north to east





5. Panoramic from east to south to west



6. Half-wall columbarium, niches under cap stones, facing south



7. Half-wall columbarium, niches under cap stones, facing north





8. Half-round columbarium, niches under cap stones, facing north



9. Typical cap stone over inurnment niches