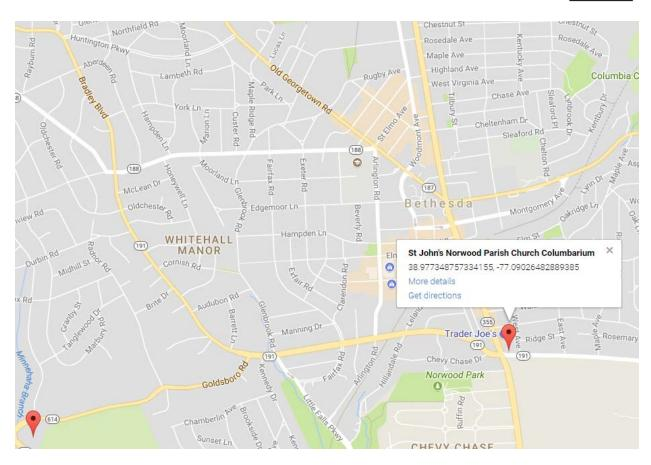


MONTGOMERY COUNTY CEMETERY INVENTORY REVISITED						
BURIAL SITE INFORMATION						
Name: St. John's Norwood Parish Church Memorial Garden and Columbarium Inventory ID: 197						
Alternate name:						
Address: 6701 Wisconsin Avenue, Chevy Chase						
Website: <a href="https://stjohnsnorwood.org/worship/life-events/">https://stjohnsnorwood.org/worship/life-events/</a>						
GPS coordinates: Latitude: 38.977652		Longitude: -77.09054	5			
FindaGrave: https://www.findagrave.com/cemetery/2530019						
BURIAL SITE TYPE						
Category: Religious Community Family African American Other:						
BURIAL SITE EVALUATION						
Setting/location description:   Rural   U	rban 🗌 Suburb	oan 🗌 Wooded 🔲 (	Other:			
General condition (See conditions sheet):   Excellent   Good   Fair   Poor   None						
Is there a formal entrance?   Yes   No	O	Accessibility:   Inaccessible   By foot   By car				
Is cemetery active (recent burials)? Xes	☐ No	Is there a cemetery sig	n: 🗌 Yes 🛛 <b>No</b>			
Is cemetery being maintained? X Yes	/linimal	(If yes, note caretaker's	name below)			
Are there visible markers? ☑ Yes ☐ No	Approximate nur burials/visible ma		Date ranges: <b>1977–2018</b>			
Description: (markers, materials, arrangement,	landscaping/veget	ation, fence, paths and	roads, etc.)			
The memorial garden and columbarium are on north side of the church building, to the left of the entrance.						
The space includes a memorial fountain,	memorial garde	n dedication plaques,	and columbarium niches.			
Four columbarium sections are installed in	in the brick wall	on the south side of	the garden, each with name plaques.			
Each niche can hold up to four urns.						
	BURIAL SIT	E CONTACT				
Name: St. John's Norwood Parish Church						
Relationship to burial site: Owner		Advocacy contact: Karen Berry, Director of Church Operations				
Address: 6701 Wisconsin Ave.			Phone: <b>301-654-7767</b>			
City: Chevy Chase	State: MD		ZIP Code: <b>20815</b>			
	<b>BURIAL SITE</b>	SURVEYOR				
Name: David Kathan	Survey Date: 5/2	25/2018	Time spent: 15 min			
Address: 4920 Dorset Ave., Chevy Chase, N	1D 20185		Phone: <b>301-461-7252</b>			
Email: dkathan@gmail.com						
Photographer: David Kathan						
	COMM	MENTS				
Suggestions for follow-up:						
N/A						
Safety issues, invasive vegetation removal, fence removal/restoration, signage, trash, erosion, vandalism:						
N/A						
Anything of significance about this cemetery?						
N/A						
SOURCES						
Cite sources used and resources available:						









## Montgomery County Cemetery Inventory Photograph Log

Cemetery Name: St. John's Norwood Parish Church Memorial Garden and Columbarium		Inventory ID: 197		
Photographer: David Kathan		Date: 5/25/2018		
Time & Date	Photo No.	Description and direction you are facing		
2:30 pm	1	St. John's Norwood Parish Church, taken from the corner of Wisconsin Avenue and Bradley Lane		
	2	Entrance to memorial garden, facing north-east		
	3	Photo of memorial garden, facing east, while standing at the western end		
	4	Panoramic from west to north to east		
	5	Panoramic from east to south to west		
	6	Memorial Plaque #1 on northern wall		
	7	Seat on northern side with memorial plaque		
	8	Memorial plaque #2 on northern wall		
	9	Memorial plaque #3 on northern wall		
İ	10	Memorial plaque #4 on northern wall.		
	11	Memorial plaque on eastern wall, under portico.		
	12	Vault group #1 on southern brick wall		
	13	Vault group #2 on southern brick wall		
2:45 pm	14	Vault group #3 on southern brick wall		



1. St. John's Norwood Parish Church, taken from the corner of Wisconsin and Bradley





2. Entrance to memorial garden, facing north-east



3. Photo of memorial garden, facing east, while standing at the western end





4. Panoramic from west to north to east



5. Panoramic from east to south to west

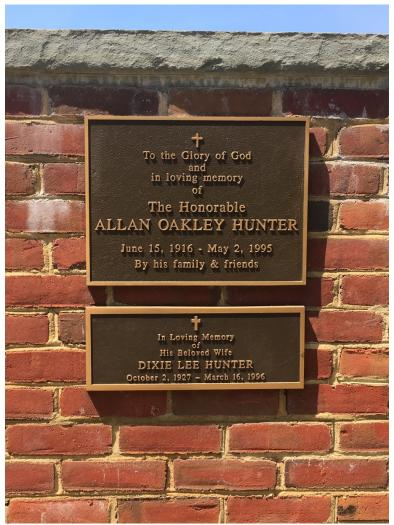


6. Memorial Plaque #1 on northern wall





7. Seat on northern side with memorial plaque



8. Memorial plaque #2 on northern wall





9. Memorial plaque #3 on northern wall



10. Memorial plaque #4 on northern wall






11. Memorial plaque on eastern wall, under portico



12. Vault group #1 on southern brick wall







14. Vault group #3 on southern brick wall