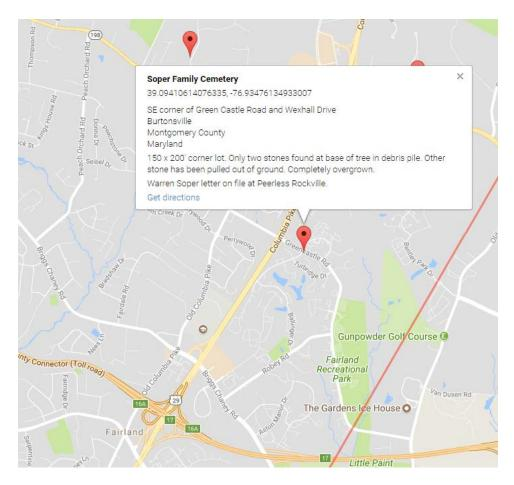
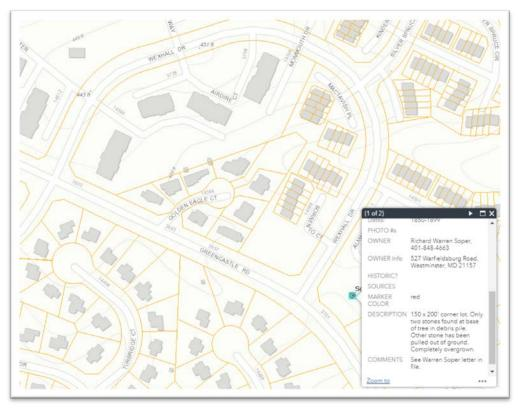


MONTGOMERY COUNTY CEMETERY INVENTORY REVISITED				
BURIAL SITE INFORMATION				
Name: Soper Family Cemetery	Inventory ID: 198			
Alternate name:				
Address: Northeast corner of the second intersection of Wexhall Drive along Greencastle Road, Burtonsville				
Website:				
GPS coordinates: Latitude: 39.093471 Longitude: -76.9	31757			
FindaGrave: https://www.findagrave.com/cemetery/2661664/soper-family-cemetery	4			
BURIAL SITE TYPE				
Category: Religious Community Family African American Other:				
BURIAL SITE EVALUATION				
Setting/location description: 🗌 Rural 🔲 Urban 🛛 Suburban 🖾 Wooded 🔲 Other:				
General condition (See conditions sheet):	Poor 🗌 None			
Is there a formal entrance? Yes No Accessibility:	Inaccessible 🗌 By foot 🛛 By car			
Is cemetery active (recent burials)? Yes No Is there a cemetery sign: Yes No				
Is cemetery being maintained? 🗌 Yes 🗌 Minimal 🖾 No (If yes, note caretaker's name below)				
Are there visible markers? Xes No Approximate number of burials/visible markers: 5	Date ranges: 1867-1899			
Description: (markers, materials, arrangement, landscaping/vegetation, fence, paths	and roads, etc.)			
Located in wooded corner lot with heavy traffic, townhouses on adjoining property, and in close proximity to a school				
Historic granite marker in center of burial area				
• 2 wooden crosses have been added since last inventory in 2004. Deterior	ation has started.			
BURIAL SITE CONTACT				
Name: Silverwood Homeowners Association, Inc.				
Relationship to burial site: Owner on deed Advocacy contact	::			
Address: 14990 London Lane	Phone: 410-848-4753			
City: Bowie State: MD	ZIP Code: 20715			
BURIAL SITE SURVEYOR				
Name: Tina Simmons and Dennis Green Survey Date: 2/20–2/26/2018	Time spent:			
Address:	Phone:			
Email:				
Photographer: Tina Simmons				
COMMENTS				
Suggestions for follow-up:				
Periodic monitoring to watch for vandalism				
Safety issues, invasive vegetation removal, fence removal/restoration, signage, trash, erosion, vandalism:				
Trash and sanitation issues in and near the site				
Greenbrier is present				
Anything of significance about this cemetery?				
Henry Soper (1847-1867) served in the Union Army in the Civil War				
SOURCES				
Cite sources used and resources available:				
Wooden sign nailed to tree: "For info. on cemetary contact Richard Soper 410-848-4757". Richard Soper died in 2004.				
• US Census (1860, 1870, 1880) list James P. and Amelia A. living in the 5 th District of Berrys, Montgomery Co., MD				









Montgomery County Cemetery Inventory Photograph Log

Cemetery Name: Soper Family Cemetery		Inventory ID: 198	
Photographer: Tina Simmons		Date: 2/20/2018	
Time	Photo No.	Description and direction you are facing (Ex: detail of wall around Carr plot facing North)	
3:26 pm	1	View of cemetery from Greencastle Rd, facing north-east	
3:20 pm	2	Entrance to cemetery from corner of Greencastle and Wexhall, facing north	
3:25 pm	3	Center of cemetery, facing southwest	
3:22 pm	4	Center of cemetery, facing south toward Greencastle Rd	
3:22 pm	5	Center of cemetery, facing south toward Greencastle Rd	
11:49 am	6	Historic Soper Cemetery marker in middle of cemetery	
11:53 am	7	Wooden marker for "Henry" 1847-1867 "Civil War"	
	8	Wooden sign mounted on tree	
	9	Historic marker and 2 concrete markers with initials and dates	
	10	Wooden marker for James P and Annie	





1. View of cemetery from Greencastle Rd, facing north



2. Entrance to cemetery from corner of Greencastle and Wexhall, facing north





3. Center of cemetery, facing southwest




4. Center of cemetery, facing south toward Greencastle Rd





5. Center of cemetery, facing south toward Greencastle Rd



6. Historic Soper Cemetery marker in middle of cemetery





7. Wooden marker for "Henry" 1947-1967 "Civil"?



8. Wooden sign mounted on tree





9. Historic marker and 2 concrete markers with initials and dates



10. Wooden marker for James P and Annie