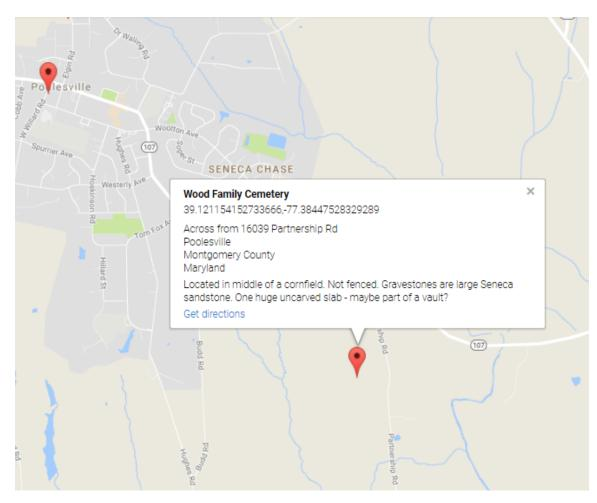


| MONTGOMERY COUNTY CEMETERY INVENTORY REVISITED | | | | | |
|--|----------------------------------|---------------------------|-----------------------------------|--|--|
| | BURIAL SITE | INFORMATION | | | |
| Name: Wood Family Cemetery | | | Inventory ID: 220 | | |
| Alternate name: | | | - | | |
| Address: Directly west of 16039 Partne | rship Road, Pooles | ville | | | |
| Website: | | | | | |
| GPS coordinates: Latitude: 39.121154 | | Longitude: -77.38447 | 5 | | |
| FindaGrave: https://www.findagrave.com/c | emetery/2675895 | | | | |
| BURIAL SITE TYPE | | | | | |
| Category: Religious Communit | y 🛛 Family | ☐ African American | Other: | | |
| | BURIAL SITE | EVALUATION | | | |
| Setting/location description: Rural | ☐ Urban ☐ Subur | ban 🗌 Wooded 🔲 | Other: | | |
| General condition (See conditions sheet): | ☐ Excellent ☐ (| Good 🗌 Fair 🛛 | Poor None | | |
| Is there a formal entrance? \(\subseteq \text{Yes} \) | No | Accessibility: Inacc | essible 🛛 By foot 🔲 By car | | |
| Is cemetery active (recent burials)? Yes | S ⊠ No | Is there a cemetery sig | ıjn: ☐ Yes 🛛 No | | |
| Is cemetery being maintained? Yes | Minimal No | (If yes, note caretaker) | s name below) | | |
| Are there visible markers? ☐ Yes ☐ No | Approximate nu burials/visible m | | Date ranges: 1830–1855 | | |
| Description: (markers, materials, arrangement | ent, landscaping/vege | etation, fence, paths and | roads, etc.) | | |
| Small, unprotected cemetery in center of farm field | | | | | |
| • 1,300-foot walk from pull-off parking | on west side of Pa | rtnership Road | | | |
| • All stones are Seneca sandstone, including one large slab (8'x4'x8") which may be a vault slab | | | | | |
| | | | | | |
| BURIAL SITE CONTACT | | | | | |
| Name: Betty Casey | | | | | |
| Relationship to burial site: Owner | | Advocacy contact: | | | |
| Address: | | | Phone: | | |
| City: | State: | | ZIP Code: | | |
| | BURIAL SIT | E SURVEYOR | | | |
| Name: Glenn Wallace | Survey Date: 11/1 | 10/2018 | Time spent: 15 min | | |
| Address: | | | Phone: | | |
| Email: mococems@gmail.com | | | | | |
| Photographer: Glenn Wallace | | | | | |
| | COM | MENTS | | | |
| Suggestions for follow-up: | | | | | |
| Other possible graves at this site, including Charles Worth Wood. | | | | | |
| Some fencing would be recommended or a large tree to protect site. | | | | | |
| Safety issues, invasive vegetation removal, fence removal/restoration, signage, trash, erosion, vandalism: | | | | | |
| N/A | | | | | |
| | | | | | |
| Anything of significance about this cemetery? | | | | | |
| N/A | | | | | |
| | | | | | |
| SOURCES | | | | | |
| Cite sources used and resources available: | | | | | |
| N/A | | | | | |
| | | | | | |









Montgomery County Cemetery Inventory Photograph Log

| Cemetery Name: Wood Family Cemetery | | | Inventory ID: 220 | |
|-------------------------------------|-----------|---|-------------------|--|
| Photographer: Glenn Wallace | | Date: 11/10/2018 | | |
| Time | Photo No. | Description and direction you are facing | | |
| 9:15 am | 1 | Approach to cemetery from parking pull-off, facing west | | |
| 1 | 2 | Continued approach to cemetery, facing south-west | | |
| - | 3 | Continued approach to cemetery, facing south-west | | |
| I | 4 | Initial view of cemetery, facing south | | |
| I | 5 | Cemetery, facing east | | |
| 1 | 6 | Cemetery, facing north | | |
| I | 7 | Seneca sandstone grave marker | | |
| I | 8 | Seneca sandstone grave marker | | |
| I | 9 | Seneca sandstone grave marker | | |
| 9:25 am | 10 | Panoramic from south to west to north | | |



1. Approach to cemetery from parking pull-off, facing west





2. Continued approach to cemetery, facing south-west



3. Continued approach to cemetery, facing south-west





4. Initial view of cemetery, facing south




5. Cemetery, facing east






6. Cemetery, facing north



7. Seneca sandstone grave marker



8. Seneca sandstone grave marker





9. Seneca sandstone grave marker



10. Panoramic from south to west to north