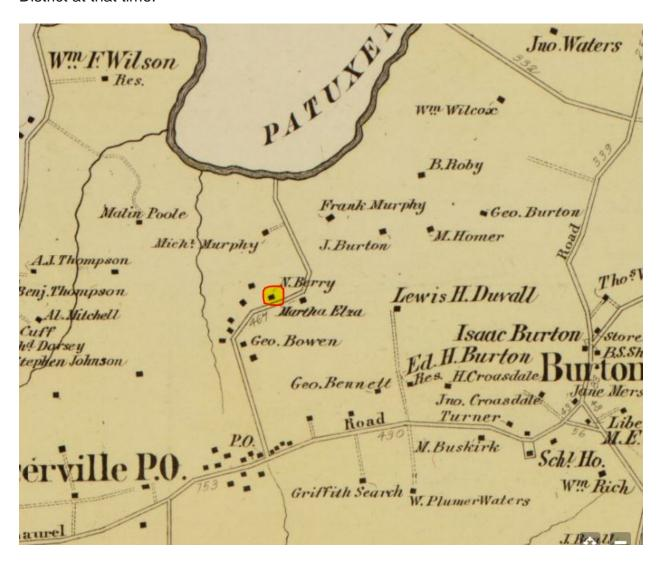


MONTGOMERY COUNTY CEMETERY INVENTORY REVISITED				
BURIAL SITE INFORMATION				
Name: (Unknown) Family Cemetery		Inventory ID: 248		
Alternate name: Possibly Franklin Family Cemetery				
Address: Across from 16425 Batson Road, Spencerville				
Website:				
GPS coordinates: Latitude: 39.125603	Longitude: -76.96208	4		
FindaGrave: https://www.findagrave.com/cemetery/2675054				
BURIAL SITE TYPE				
Category: Religious Community African American Other:				
BURIAL SITE EVALUATION				
Setting/location description:   Rural  Urban  Su	burban 🛛 Wooded 🗌	Other:		
General condition (See conditions sheet): Excellent Good Fair Poor None				
Is there a formal entrance?   Yes   No	Accessibility:  Inacc	cessible 🛛 <b>By foot</b> 🗌 By car		
Is cemetery active (recent burials)?  Yes  No	Is there a cemetery sign	Is there a cemetery sign:   Yes   No		
s cemetery being maintained?  Yes  Minimal  (If yes, note caretaker's name below)				
Are there visible markers? ☑ Yes ☐ No Approximate burials/visible	number of e markers: <b>1 or 2</b>	Date ranges:		
Description: (markers, materials, arrangement, landscaping/vegetation, fence, paths and roads, etc.)				
• Fieldstone with initials "M.E.F." on one side and "188	3" date on back.			
Possibly additional fieldstones under leaves				
BURIAL	SITE CONTACT			
Name: Connie Lucas				
Relationship to burial site: Owner	Advocacy contact:			
Address:		Phone:		
City: State:	State: ZIP Code:			
BURIAL SITE SURVEYOR				
Name: <b>Tina Simmons &amp; Dennis Green</b> Survey Date:	2/12/2018	Time spent:		
Email:	Email: Photographer: <b>Tina Simmons</b>			
СО	MMENTS			
Suggestions for follow-up:				
Safety issues, invasive vegetation removal, fence removal/restoration, signage, trash, erosion, vandalism:				
Leaf debris, fallen tree branches, trash in general area				
Anything of significance about this cemetery?				
"For Sale" sign and zoning exception sign on property				
SOURCES				
Cite sources used and resources available:				
https://www.montgomerycountymd.gov/boa/Resources/Files/pdf/opinions/2004/s-2480.pdf				

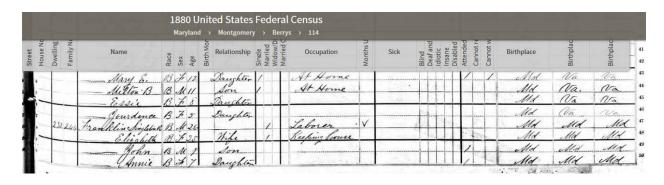


## **RESEARCH**

An 1879 map of Montgomery County shows the area on Batson Road within the Berry's District at that time.




The names of the residents on that street in the 1880 Census shows that the family's name who lived next to Newton Berry was FRANKLIN.





There's Singleton (father), Elizabeth (mother), John (son), and Annie (daughter). They are a black family.

A few houses down from them is James FRANKLIN and his wife, MARY E. FRANKLIN. This might have been Singleton's parents.



The gravestone marked "M.E.F." might be Mary Elizabeth Franklin (1851-?). She does not appear after the 1880 US Census.

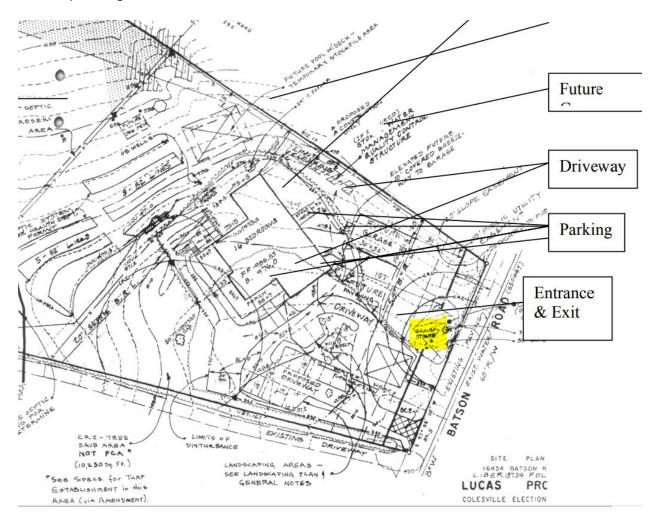
Currently, there is a realtor sign posted, along with a sign for rezoning and potential business property.



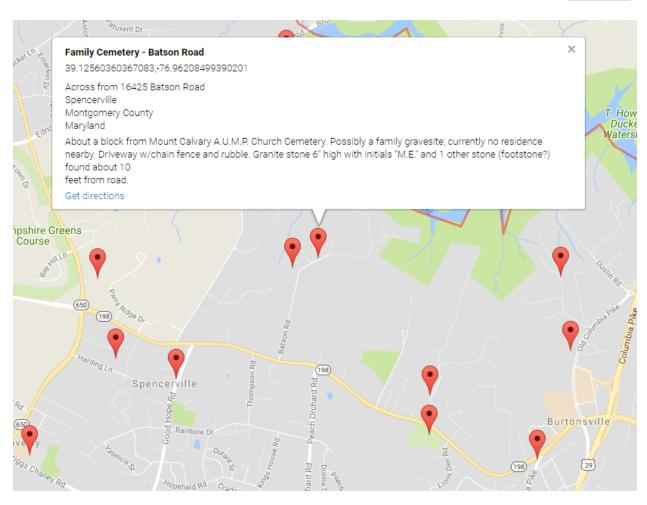




A recent developer released documents showing a potential adult-care facility. On their site map, the graves are shown.











## Montgomery County Cemetery Inventory Photograph Log

Cemetery Name: Unknown Family Cemetery		Inventory ID: 248	
Photographer: Tina Simmons		Date: 2/12/2018	
Time	Photo No.	<b>Description and direction you are facing</b> (Ex: detail of wall around Carr plot facing North)	
2:24 pm	1	From Batson Road, facing north	
2:26 pm	2	Panoramic from east to south to west	
2:30 pm	3	Side 1 of gravestone	
2:31 pm	4	Side 2 of gravestone	



1. From Batson Road, facing north





2. Panoramic from east to south to west



3. Side 1 of gravestone





4. Side 2 of gravestone