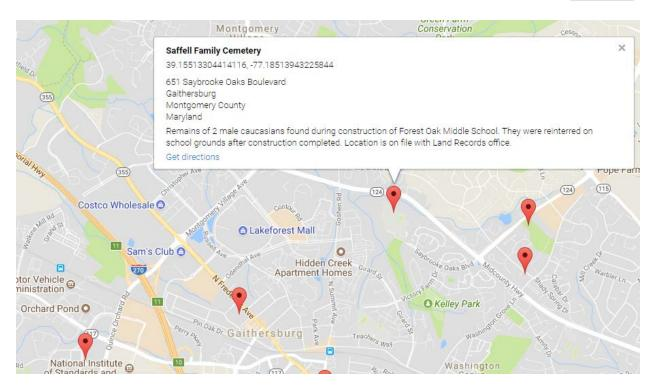


MONTGOMERY COUNTY CEMETERY INVENTORY REVISITED					
BURIAL SITE INFORMATION					
Name: Saffell Family Cemetery		Inventory ID: 270			
Alternate name:		-			
Address: 651 Saybrooke Oaks Boulevar	d, Gaithersburg – Forest Oak Middle Sch	ool			
Website:					
GPS coordinates: Latitude: 39.154014 Longitude: -77.185003					
FindaGrave: https://www.findagrave.com/cemetery/2672720/saffell-family-cemetery					
BURIAL SITE TYPE					
Category: Religious Community Family African American Other:					
BURIAL SITE EVALUATION					
Setting/location description: Rural Urban Suburban Wooded Other:					
General condition (See conditions sheet): Excellent Good Fair Poor None					
Is there a formal entrance? Yes	No Accessibility: ☐ Inacc	cessible 🛛 By foot 🔲 By car			
Is cemetery active (recent burials)? Yes No Is there a cemetery sign: Yes No					
Is cemetery being maintained? 🛛 Yes 🗌 Minimal 🗋 No (If yes, note caretaker's name below)					
Are there visible markers? Yes No	Approximate number of burials/visible markers: 0	Date ranges:			
Description: (markers, materials, arrangement, landscaping/vegetation, fence, paths and roads, etc.)					
10'x10' gated metal fence enclosure I	ocated in a courtyard in the back of the	school.			
Skulls of two unidentified male Cauca	sian males were found very near this lo	cation during construction in 2000.			
Maintained by the school staff.					
No markers or signage has been prov	ided.				
BURIAL SITE CONTACT					
Name: Forest Oak Middle School					
Relationship to burial site: Owner	Advocacy contact: Sa	ndra Keating, Admin. Secretary			
Address: 651 Saybrooke Oaks Blvd.		Phone: 301-670-8242			
City: Gaithersburg	State: MD	ZIP Code: 20877			
	BURIAL SITE SURVEYOR				
Name: Katherine Rogers	Survey Date: 8/6/2018	Time spent: 10 min.			
Address:		Phone:			
Email:					
Photographer: Jacklyn Rogers					
	COMMENTS				
Suggestions for follow-up:					
N/A					
Safety issues, invasive vegetation removal, f	ence removal/restoration, signage, trash, eros	sion, vandalism:			
Permission should be gained from the front office before visiting.					
Anything of significance about this cemetery	?				
Skulls were determined to be from cir	ca 1900.				
Remaining bones were not found due to excavation process during construction.					
Charles Saffell, Revolutionary War Patriot and musician, died in 1837					
SOURCES					
Cite sources used and resources available:					
https://archive.org/stream/historyofmontgom00boyd/historyofmontgom00boyd_djvu.txt					










History

Charles Saffell, a revolutionary soldier and pensioner, who lived on a farm five miles north of Rockville, near Gaithersburg, and died in 1837, at the age of ninety. At the beginning of the revolution, he lived with his father, a French musician, in Prince George's County. From that County he marched to Annapolis and joined the Regiment of the Maryland Flying Camp, under the command of General Rezin Beall, and sailing to the head of [?] River, he marched north to New York in the company commanded by John Hawkins Lowe. Charles was a drummer, fifer and bugler at the battles of Long Island, Fort Washington, Brandywine, Germantown and Monmouth, in his latter days he was an Auctioneer, and in that capacity visited all parts of the County. As a violinist, he amused himself in his feeble old age, and often reproduced the melodies of the Revolution in a peculiar style, now forever lost.



Saffell farm highlighted in yellow. Burial area circled in red.




Montgomery County Cemetery Inventory Photograph Log

Cemetery Name: Saffell Family Cemetery		Inventory ID: 270	
Photographer: Jacklyn Rogers		Date: 8/6/2018	
Time	Photo No.	Description and direction you are facing	
11:40 am	1	Approach to school	
11:45 am	2	Gated fenced enclosure where the two skulls were buried.	



1. Approach to school





2. Gated fenced enclosure where the two skulls were buried.