

MONTGOMERY COUNTY PLANNING DEPARTMENT

THE MARYLAND-NATIONAL CAPITAL PARK AND PLANNING COMMISSION

Montgomery County Burial Sites Inventory

Historic Preservation ID Number	NAME			
HP-294	Boswell Family Cemetery			
Description				
Family cemetery along Ashton Ro	oad. Includes at leas	st 12 small unmodifi	ed fieldstone mar	kers.
Community Religious	Family	African Am	erican	
Other Site Type				
Number of Burials at least 12	Visible Markers?	Formal Entrance	Cemetery Sign	Active
Earliest Date	Latest Date	Is the Site Ext Yes	tant?	
la tha Lagatian Consitius?			Constituti	
Is the Location Sensitive?	Sensitivity Conta	act	Sensitivi	ty Reason
	GIS Data Source		Loca	ation Confidenc
Yes	NRIFSD Survey, field	d visit	Кпо	wn
Public Display Scale	Is the	ere a Restriction on	Sharing Information	on?
GIS Source Date GIS Source	Datum Boundary Type			
10/15/18				
Horizontal Accuracy	Master Plan H	listoric Number	MP Property	Туре
Confirmed by Planning Board	Confirmation Date	Site Survey [Date	Revision Date
				5/29/2019

Data Originator

Montgomery Preservation, Inc.

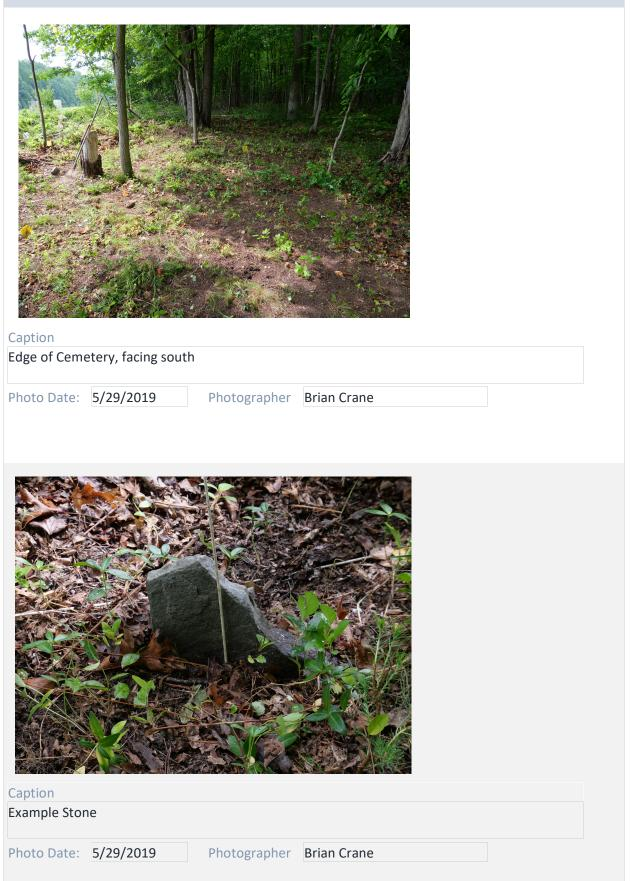
Notes

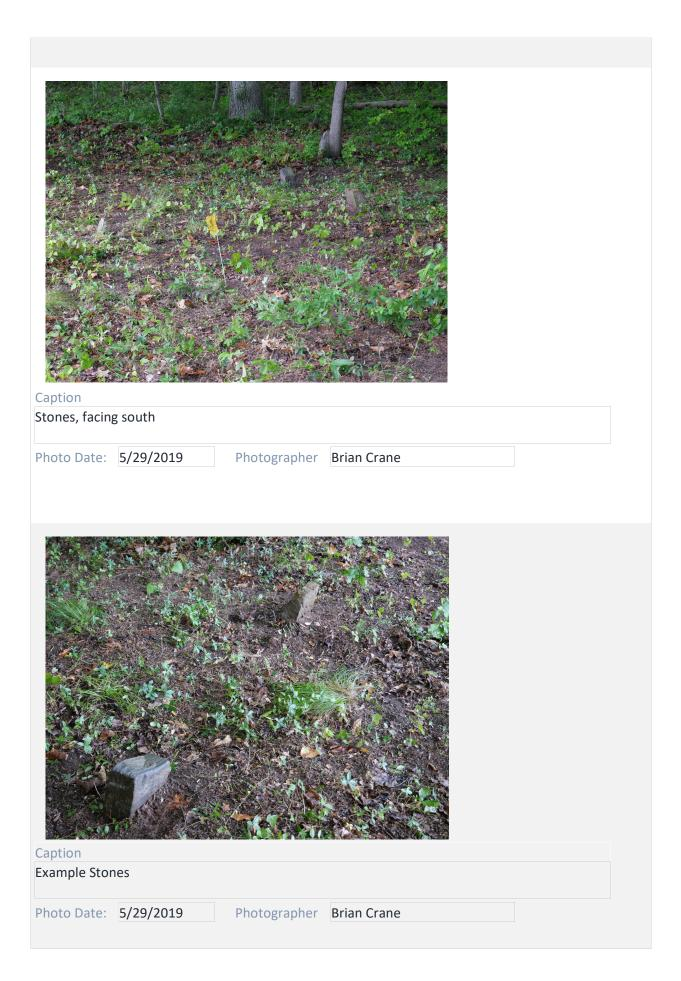
Vistited with owner/descendant on 5/28/19

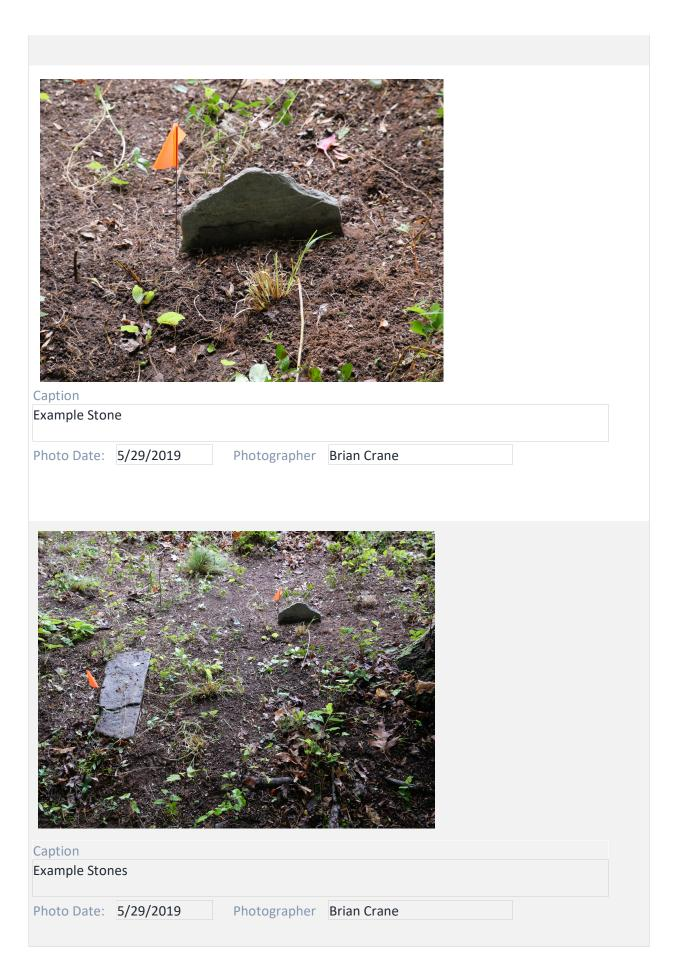
Volunteer Forms and External Web Links (Montgomery Planning is not responsible for content, Links provided for informational purposes only)

2006 Survey Summary	https://mcatlas.org/filetransfer/HistoricPreservation/MCCI_Summaries_2004/MCCI _Summary_ID_294.pdf
Montgomery	
Preservation. Inc.:	
FindaGrave.com:	
Maryland Tombstone	
Transcription Project:	
Other_website:	

Images







Additional Information

Background