ACHS SUMMARY FORM

9	37	277	TEA
1.	Name:	Far	View

- 2. Planning Area/Site Number: 23/71 3. M-NCPPC Atlas Reference: Map 9
- 4. Address: 21450 New Hampshire Avenue, Brookeville
- 5. Classification Summary

Category	building	Previous Survey Recording M-NCPPC	
Ownership_	private	Title and Date: 1976 Inventory of	
	isition N/A	Historical Sites	
Status	occupied		
Accessible_	no	Federal State X County X Local	
Present use	agriculture. pr	ivate residence	

6. Date: c. 1800

- 7. Original Owner: Basil and John Griffith
- 8. Apparent Condition

b. altered c. original site

9. Description: This six bay by one bay, two-and-a-half story house is located at the end of a tree-lined drive, facing west. Constructed of uncoursed rubblestone, the house was built in north and south three bay sections. The north section has corner quoins. There are nine-over-six double-hung windows at the second level. The house has a gable roof. The north section has black asbestos shingles, the south section has black raised seam metal covering. The north interior end chimney is stone, the south interior end chimney is brick.

East of this house is a two bay by one bay, two story stone house. It has a north board and batten door and six-over-six double-hung windows. The gable roof has black asbestos shingles. There are two other outbuildings, both barns, built of fieldstone. The stone barn has the date "1836",

engraved in the stone.

10. Significance: Far View is an example of a late 18th century stone farmhouse. Its plain solid appearance and beautiful view make it an attractive and significant house. A cellar under the house includes a solid room reportedly used for confinement of unruly slaves.

The land was originally surveyed as "Gartrell's Adventure". Basil Griffith married a Gartrell, and inherited the property. Reputedly the house was built before 1800 for Basil Griffith by the Gaither Builders. Basil and John Griffith owned the place until 1889 when John Griffith died, and ownership passed to his grandson, James T. Holland. He owned the farm from 1889-1898 when he sold it to Frances Marian Brown. She left the place to her son, James H. Brown and his wife, who was a descendant of the Gartrell family. In 1946 the house was sold to William P. Bundy who sold it to the present owner in 1970.

- Candy Reed 1. Researcher and date researched: Ina Hanel-5/79 Arch. Description

 - 12. Compiler: Gail Rothrock 13. Date Compiled: 10/79 14. Designation
 - Approval

MAGI#

INVENTORY FORM FOR STATE HISTORIC SITES SURVEY

1	NAME				
e*,	HISTORIC	Far View	· · · · · · · · · · · · · · · · · · ·	Marie Barrier Valley	· •
	AND/OR COMMON	<u> </u>		<u> </u>	<u> </u>
		ing <u>ing</u> er <u>p</u> o			<u> 1200 - 1</u>
2	LOCATION		rie IVorden de la Lette de la critega	andre alle en la companya. Na takan manana manana	
	STREET & NUMBER	21450 New Hamps		3 (1) 18	
	CITY, TOWN			CONGRESSIONAL DIS	TRICT
		Brookeville	- VICINITY OF TELE	Montgomery	- 1
	STATE	Maryland O		COUNTY	
3	CLASSIFIC	ATION			$I = Q^{T}$
	CATEGORY	OWNERSHIP	STATUS	PRE	SENTUSE
	DISTRICT	PUBLIC	X_OCCUPIED	XAGRICULTURE	MUSEUM
	XXBUILDING(S)	XXPRIVATE	_UNOCCUPIED	COMMERCIAL	PARK
	STRUCTURE	вотн	WORK IN PROGRES	sEDUCATIONAL	X PRIVATE RESIDENCE
	SITE	PUBLIC ACQUISITI	ON ACCESSIBLE	ENTERTAINMEN	ITRELIGIOUS
	OBJECT	IN PROCESS	YES: RESTRICTED	GOVERNMENT	SCIENTIFIC
	en e	BEING CONSIDERED	YES: UNRESTRICTE	DINDUSTRIAL	_TRANSPORTATION
			X.NO	MILITARY	OTHER: =
	C _{NAME} John A.	Seitz	Alle Alle Services	Telephone #: 9	
	STREET & NUMBER 21450 N	ew Hampshire Av	renue		
	city, town Brookev	ille	VICINITY OF	state Maryland	zip code 20729
5	LOCATION	OF LEGAL DES	CRIPTION	Liber #: 5140	-
	COURTHOUSE. REGISTRY OF DEEDS, I	TC Montgomery (County Courthous	Folio #: 27	
	STREET & NUMBER		52		J. T.
	CITY, TOWN			STATE	
	Ro	<u>ckville</u>		Maryland	
6	REPRESEN	TATION IN EXI	STING SURVEY	YS	
	TITLE				
***		PPC Inventory of	of Historical S	ites	
-	DATE 1976		FEDER	AL X_STATE _XCOUNTYLOC	AL
	DEPOSITORY FOR SURVEY RECORDS	Park Historian	n's Office		-
			<u> </u>		
	CITY, TOWN	Rockville		state Maryland	20855

CONDITION

CHECK ONE

CHECK ONE

__EXCELLENT

__DETERIORATED

__UNALTERED

X_ORIGINAL SITE

X_GOOD

__RUINS

__MOVED DATE.___

DESCRIBE THE PRESENT AND ORIGINAL (IF KNOWN) PHYSICAL APPEARANCE

This six bay by one bay, two and a half story house is located at the end of a dirt access road, faging west.

Built on fieldstone foundations of uncoursed rubble stone, the house has two distinct north and south sections of three bays each. The north section has corner quoins. There is a one story frame lean-to addition on the east elevation. The west gabled porch is supported by two corner columns. The west door is glass and wooden paneled.

There are nine-over-six double-hung windows on the first level and six-over-six double-hung windows at the second level. The south section has longer stone lintels than the north. There are two small four light windows in the north and south gable ends.

The house has a gable roof. The north section has black asbestos covering while the south has black raised seam metal covering. The south interior end chimney is brick and the north interior end chimney is stoned former owner covered the stone house completely with cement, which the present owner has removed on the south and east elevations.

East of this house is a two bay by one bay, two story stone house. It has a north board and batten door and six-over-six double-hung windows. The gable roof has black asbestos shingles. There are two other outbuildings, both barns, built of fieldstone. The stone barn has the date, "1836," engraved in the stone.

Confirm On the Only the Court of

CAAC 19. .

(See Attached drawings.)

300 000 000

PREHISTORIC	ARCHEOLOGY-PREHISTORIC	COMMUNITY PLANNING	_LANDSCAPE ARCHITECTURE	RELIGION
1400-1499	ARCHEOLOGY-HISTORIC	CONSERVATION	-LAW	SCIENCE
1500-1599	AGRICULTURE	ECONOMICS	LITERATURE	SCULPTURE
1600-1699	ARCHITECTURE	EDUCATION	MILITARY	_SOCIAL/HUMANITARIAN
X_1700-1799	ART	ENGINEERING	MUSIC	THEATER
X_1800-1899	COMMERCE	EXPLORATION/SETTLEMENT	PHILOSOPHY	TRANSPORTATION
1900-	COMMUNICATIONS	_INDUSTRY	POLITICS/GOVERNMENT	XOTHER (SPECIFY)
		INVENTION		Local history

specific dates c. 1800 - (house)

BUILDER/ARCHITECT

Gaither

STATEMENT OF SIGNIFICANCE

Far View is an example of a late 18th century farmhouse in eastern Montgomery County. Its plain solid appearance and beautiful view make it an attractive and significant house.

This house was built of stone, sited on a hill, and reached by a tree-lined private drive nearly a half mile long. The date 1836 is cut into the gable end of the barn. It has a very small front entrance door, about five feet high. A cellar under the house includes a solid room reportedly used as a jail for unruly slaves.

The land was originally surveyed as "Gartrell's Adventure." Basil Griffith married a Gartrell, and inherited the property. Reputedly the house was built before 1800 for Basil Griffith by the Gaither builders. Basil and John Griffith owned the place until 1889 when John Griffith died, and ownership passed to his grandson, James T. Holland. He owned the farm from 1889-1898 when he sold it to Frances Marian Brown. She left the place to her son, James H. Brown and his wife, who was a descendant of the Gartrell family. In 1946 the house was sold to William P. Bundy who sold it to the present owner in 1970.

FOOTNOTES:

- 1. Roger B. Farquhar, <u>Historic Montgomery County, Maryland: Old Houses and History</u>; Monumental Printing Co., Baltimore, Md. (1952); p. 161-162.
- 2. Montgomery County Land Records, JA 13/310. May 7, 1889 And JA 33/83. April 13, 1892.
- 3. TD 6/285. August 2, 1898.
- 4. 324/103. November 20, 1922.
- 5. 2285/360. November 9, 1946.

CONTINUE ON SEPARATE SHEET IF NECESSARY

9 MAJOR BIBLIOGRAPHICAL REFERENCES

Farquhar, Roger B., <u>Historic Montgomery County</u>, <u>Md</u>: <u>Old Houses and History</u>; Monumental Printing Co., Baltimore, Md. (1952).

Land and Will Records of Montgomery County.

10 GEOGRAPHICAL DAȚA

ACREAGE OF NOMINATED PROPERTY 48 acres

VERBAL BOUNDARY DESCRIPTION

About 4 miles north of Brinklow, one mile south of Sunshine.

LIST ALL STATES AND COUNTIES FOR PROPERTIES OVERLAPPING STATE OR COUNTY BOUNDARIES

J

STATE

COUNTY

Ι

STATE

COUNTY

11 FORM PREPARED BY

NAME/TITLE

Ina Hanel

ORGANIZATION

Candy Reed Architectural Description

DATE

Sugarloaf Regional Trails

May, 1979

STREET & NUMBER

926-4510

Box 87 CITY OR TOWN

STATE

Dickerson

Md 20753

The Maryland Historic Sites Inventory was officially created by an Act of the Maryland Legislature, to be found in the Annotated Code of Maryland, Article 41, Section 1818 KA, 1974 Supplement.

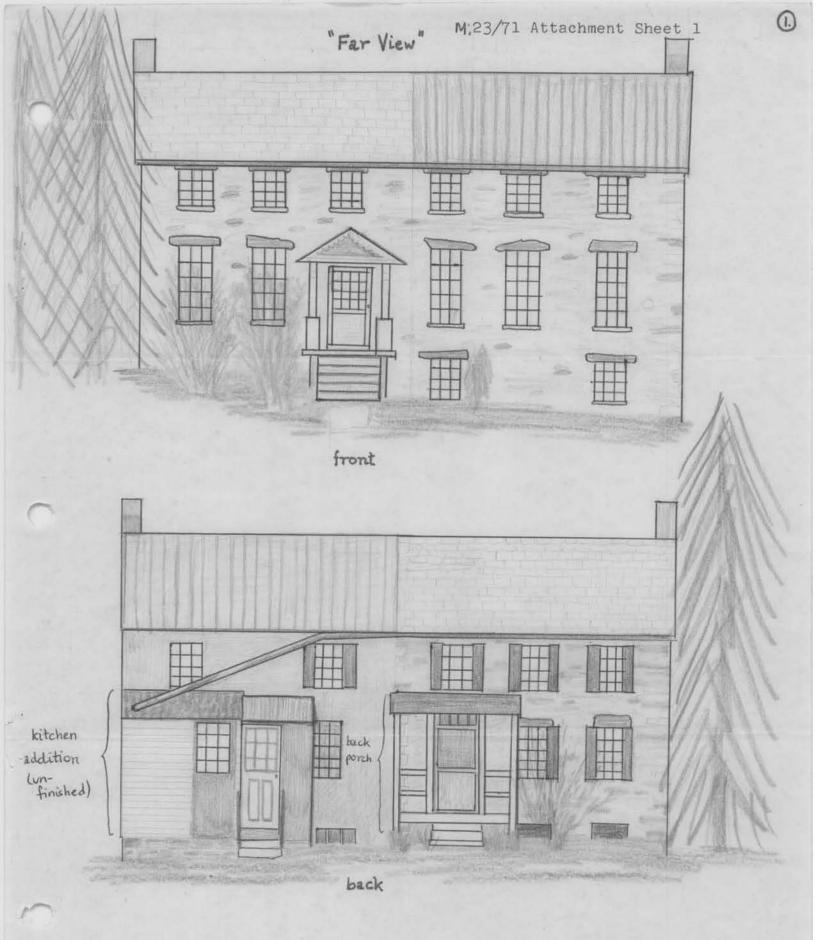
The Survey and Inventory are being prepared for information and record purposes only and do not constitute any infringe- sement of individual property rights.

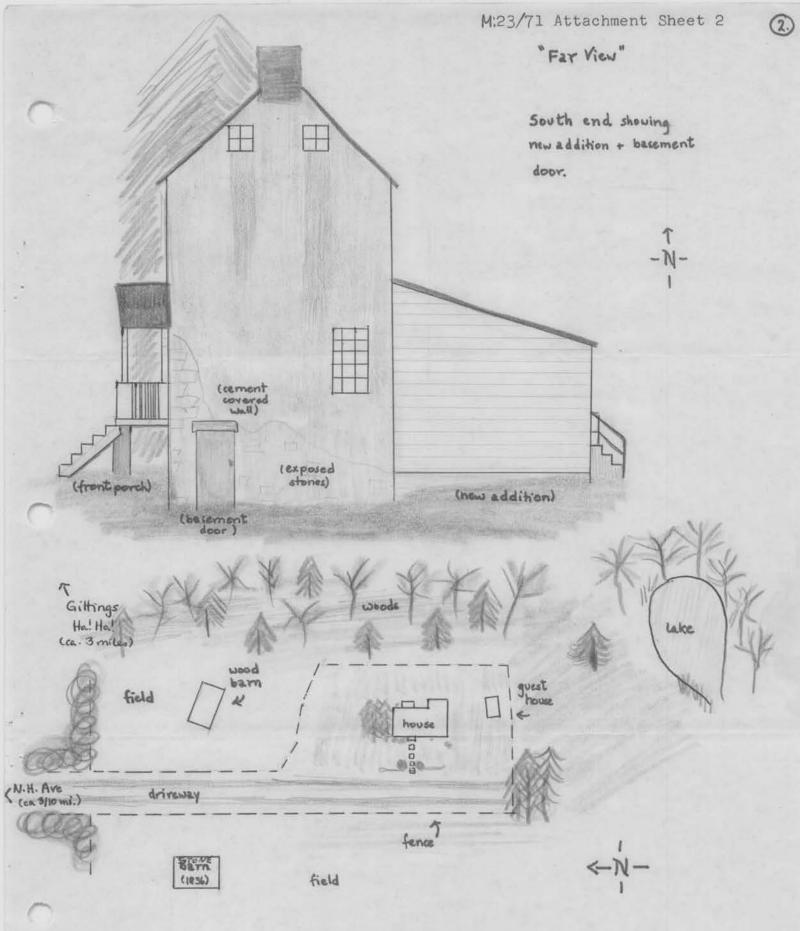
RETURN TO:

Maryland Historical Trust
The Shaw House, 21 State Circle

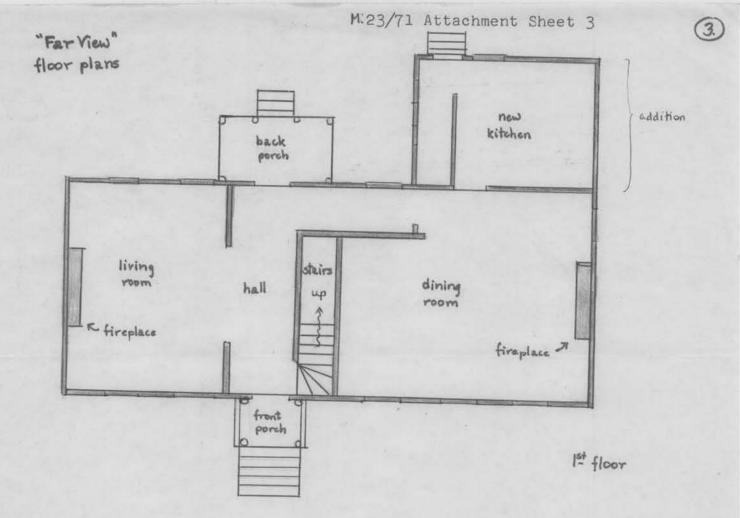
Annapolis, Maryland 21401

(301) 267-1438



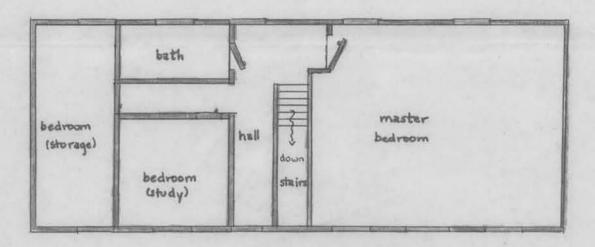


Map of immediate vincinity of "Far View."



+ N-

2nd floor



1.4

FR

MARYLAND HISTORICAL TRUST

INVENTORY FORM FOR STATE HISTORIC SITES SURVEY

NAME				
HISTORIC				
Far	View			
AND/OR COMMON		and the state of t		
LOCATION				
STREET & NUMBER				
2144	0 New Hampshir	e Ave. extended		
CITY, TOWN	inches and the same	VICINITY OF	CONGRESSIONAL DISTR	ICT
STATE Mary	vland		county . Montgomery	
CLASSIFICA				
CATEGORY	OWNERSHIP	STATUS	/ PRES	ENTUSE
DISTRICT	PUBLIC	✓occupied	⊻ AGRICULTURE	MUSEUM
VBUILDING(S)	Y PRIVATE	_UNOCCUPIED	COMMERCIAL	PARK
STRUCTURE	_вотн	WORK IN PROGRESS	LEDUCATIONAL	PRIVATE RESIDEN
SITE	PUBLIC ACQUISITI		ENTERTAINMENT	
_OSJECT	IN PROCESS	_YES: RESTRICTED	GOVERNMENT	SCIENTIFIC
				TOANCOODTATION
	BEING CONSIDERED	YES: UNRESTRICTED	INDUSTRIALMILITARY	_OTHER:
OWNER OF				_TRANSPORTATION _OTHER:
NAME	PROPERTY		MIUTARY	
NAME John				
NAME Johr STREET & NUMBER	PROPERTY	_Vno	MIUTARY	
NAME JOhr STREET & NUMBER 2144	PROPERTY		_MIUTARY Telephone #:	_OTHER
NAME Johr STREET & NUMBER 2144 CITY, TOWN	PROPERTY A. Seitz New Hampshir		MILITARY Telephone #: STATE, Z	
NAME Johr STREET & NUMBER 2144 CITY, TOWN Brod	PROPERTY A. Seitz O New Hampshir Okeville	vno e Ave. extended Vicinity of	MILITARY Telephone #: STATE, Z Maryland	_OTHER:
NAME Johr STREET & NUMBER 2144 CITY, TOWN Brod	PROPERTY A. Seitz New Hampshir	vno e Ave. extended Vicinity of	Telephone #: STATE, Z Maryland Liber #:	_OTHER:
NAME Johr STREET & NUMBER 2144 CITY, TOWN Brod	PROPERTY A. Seitz On New Hampshir Okeville OF LEGAL DES	e Ave. extended vicinity of CRIPTION	MILITARY Telephone #: STATE, Z Maryland	_OTHER:
NAME John STREET & NUMBER 2144 CITY, TOWN Broc LOCATION COURTHOUSE.	PROPERTY A. Seitz On New Hampshir Okeville OF LEGAL DES	e Ave. extended	Telephone #: STATE, Z Maryland Liber #:	_OTHER
NAME John STREET & NUMBER 2144 CITY, TOWN Broc LOCATION COURTHOUSE, REGISTRY OF DEEDS,E	PROPERTY 1 A. Seitz 10 New Hampshir 10 Okeville 10 OF LEGAL DES 11 Montgomery C	e Ave. extended	Telephone #: STATE, 2 Maryland Liber #: Folio #:	_OTHER
NAME Johr STREET & NUMBER 2144 CITY. TOWN Broc LOCATION COURTHOUSE, REGISTRY OF DEEDS, E STREET & NUMBER CITY. TOWN	PROPERTY 1 A. Seitz 10 New Hampshir 10 Okeville 10 OF LEGAL DES 11 Montgomery C	e Ave. extended	Telephone #: STATE, Z Maryland Liber #: Folio #:	_OTHER:
NAME JOHI STREET & NUMBER 2144 CITY, TOWN Broc LOCATION COURTHOUSE, REGISTRY OF DEEDS, E STREET & NUMBER CITY, TOWN ROC	PROPERTY 1 A. Seitz 10 New Hampshir 10 Newille OF LEGAL DES 10 Montgomery Control (ville	e Ave. extended VICINITY OF CRIPTION ounty Courthouse	Telephone #: STATE, Z Maryland Liber #: Folio #:	_OTHER
NAME JOHN STREET & NUMBER 2144 CITY, TOWN Brock LOCATION COURTHOUSE, REGISTRY OF DEEDS, E STREET & NUMBER CITY, TOWN ROCK REPRESEN	PROPERTY 1 A. Seitz 10 New Hampshir 10 Newille OF LEGAL DES 10 Montgomery Control (ville	e Ave. extended	Telephone #: STATE, Z Maryland Liber #: Folio #:	_OTHER
NAME JOHI STREET & NUMBER 2144 CITY, TOWN Broc LOCATION COURTHOUSE, REGISTRY OF DEEDS, E STREET & NUMBER CITY, TOWN ROC	PROPERTY 1 A. Seitz 10 New Hampshir 10 Newille OF LEGAL DES 10 Montgomery Control (ville	e Ave. extended VICINITY OF CRIPTION ounty Courthouse	Telephone #: STATE, Z Maryland Liber #: Folio #:	_OTHER:
NAME JOHN STREET & NUMBER 2144 CITY, TOWN Brock LOCATION COURTHOUSE, REGISTRY OF DEEDS, E STREET & NUMBER CITY, TOWN ROCK REPRESEN	PROPERTY 1 A. Seitz 10 New Hampshir 10 Newille OF LEGAL DES 10 Montgomery Control (ville	e Ave. extendedvicinity of CRIPTION ounty Courthouse	Telephone #: STATE, Z Maryland Liber #: Folio #:	_OTHER
NAME JOHY STREET & NUMBER 2144 CITY TOWN BY OC LOCATION COURTHOUSE, REGISTRY OF DEEDS, E STREET & NUMBER CITY TOWN ROCI REPRESEN	PROPERTY 1 A. Seitz 10 New Hampshir 0keville OF LEGAL DES 1c. Montgomery Control cville TATION IN EXI	e Ave. extendedvicinity of CRIPTION ounty Courthouse	Telephone #: STATE, Z Maryland Liber #: Folio #: STATE Maryland	_OTHER
NAME John STREET & NUMBER 2144 CITY. TOWN Brock LOCATION COURTHOUSE, REGISTRY OF DEEDS,E STREET & NUMBER CITY. TOWN ROCK REPRESEN TITLE DATE	PROPERTY 1 A. Seitz 10 New Hampshir 0keville OF LEGAL DES 1c. Montgomery Control cville TATION IN EXI	e Ave. extendedvicinity of CRIPTION ounty Courthouse	Telephone #: STATE, Z Maryland Liber #: Folio #: STATE Maryland STATE COUNTYLOCAL	_OTHER



CONDITION

一位下新的设施的

__ÉXCELLENT ✓GOOD __FAIR _DETERIORATED

_RUINS

CHECK ONE

__ALTERED

CHECK ONE

ORIGINAL SITE

DESCRIBE THE PRESENT AND ORIGINAL (IF KNOWN) PHYSICAL APPEARANCE

This is a large, long (5 bays) house built of local fieldstone. It appears that the structure was built in two parts. The north section is a three-bay part, with the entrance in the south-end bay. Merging with this part is a two-bay, stone section that has been covered with stucco. The house is built on a slope, so that the basement on the west side sits well above ground level. The entrance to the front door here is via an elevated porch that takes the form of a pedimented portico with bargeboard trim. Windows are 6/6 on the upper level, and 9/6 on the first story.

There are several outbuildings on the farm that exhibit some of the finest stonework seen in the county. These include a slave quarters, or summer kitchen, built of rubble masonry, but with dressed quoin blocks on the corner. Also, like the main house, there are large, stone lintels over the doors and windows. There is a large stone chimney on the external (east) wall.

Beyond the house is a beautiful, English-style, stone barn, with exquisite masonry exhibited in the quoins, lintels and basement-level windows. The datestone reads 1836.

PERIOD AREAS OF SIGNIFICANCE -- CHECK AND JUSTIFY BELOW REHISTORIC __COMMUNITY PLANNING _LANDSCAPE ARCHITECTURE __RELIGION1400-1499 __ARCHEOLOGY-HISTORIC __CONSERVATION _LAW __SCIENCE __1500-1599 __AGRICULTURE __ECONOMICS LITERATURE _SCULPTURE **/**600-1699 __ARCHITECTURE __EDUCATION _MILITARY _SOCIAL/HUMANITARIAN ¥1700-1799 __ENGINEERING __MUSIC __THEATER ¥1800-1899 __COMMERCE _EXPLORATION/SETTLEMENT __PHILOSOPHY _TRANSPORTATION __1900-__COMMUNICATIONS _INDUSTRY __POLITICS/GOVERNMENT _OTHER (SPECIFY) LINVENTION SPECIFIC DATES BUILDER/ARCHITECT

STATEMENT OF SIGNIFICANCE

See Farquhar's <u>OLD HOMES AND HISTORY OF MONT. CO., MD.</u> (1961) (article on "Far View")

CONTINUE ON SEPARATE SHEET IF NECESSARY

9 MAJOR BIBLIOGRAPHICAL REFERENCES

Farquhar, R.B. <u>OLD HOMES & HISTORY OF MONT.</u> CO., MD. (1961) (story on "Far View")

CONTINUE ON SEPARATE SHEET IF NECESSARY TO GEOGRAPHICAL DATA ACREAGE OF NOMINATED PROPERTY VERBAL BOUNDARY DESCRIPTION LIST ALL STATES AND COUNTIES FOR PROPERTIES OVERLAPPING STATE OR COUNTY BOUNDARIES STATE COUNTY FORM PREPARED BY NAME / TITLE Michael F. Dwyer, Senior Park Historian ORGANIZATION DATE M-NCPPC 8/14/75

M-NCPPC
STREET & NUMBER

8787 Georgia Ave.

CITY OR TOWN

8/14/75

TELEPHONE
589-1480

STATE

Silver Spring Maryland

The Maryland Historic Sites Inventory was officially created by an Act of the Maryland Legislature, to be found in the Annotated Code of Maryland, Article 41, Section 181 KA, 1974 Supplement.

The Survey and Inventory are being prepared for information and record purposes only and do not constitute any infringement of individual property rights.

RETURN TO: Maryland Historical Trust

The Shaw House, 21 State Circle

Annapolis, Maryland 21401

(301) 267-1438

Far View

'N the eastern part of upper Montgomery County native building stone is abundant, and being on or near the surface it is easily quarried. The historian is thus impressed by the numerous stone houses standing in that area.

One of these, Far View, now covered with cement-mortar, is a fine example, and, like a number of others, was built by some of the Gaithers, who were the outstanding stone masons of the area for a century. But the Gaithers who built them, in name at least, seem to have nearly disappeared from the area of their early industry.

There is a rugged stone barn near the stone house of Far View with the date 1836 cut into the gable end. It is to the lasting regret of historians that few early houses have the dates. when they were built cut into them. It is believed that the house here was built before 1800 for either Basil or John Griffith by the Gaither builders.

As the name indicates, there is an extensive distant view over the county toward the south and west from the site of the house, which stands on a hill just 500 feet above tidewater, overlooking the lovely Hawlings River Valley. Five miles north of Ashton, it is near Sunshine and is twenty-five miles from downtown Washington.

The land was part of an old grant known as "Gartrell's Adventure," the Gartrell family settling in this area before the Revolutionary War. Part was also on a land grant of 517 acres made in 1724 to Thomas Sprigg and Richard Simmons called "Gittings Ha! Ha!"

The first owner of which there is a record was Basil Griffith, born about 1775, who married a Gartrell, and thus inherited the plantation of several hundred acres. Following Basil Griffith came John Griffith (died in 1883) whose wife is unknown. Their children were John, Junior, who owned the place in 1865, Davidge, and Sally, all of whom died unmarried before 1891 and are buried in the orchard near the house. Another land, and inherited the estate. Their son, James turned. The old slave quarters, a rugged stone

Thomas Holland, then fell heir to the property and owned the farm from about 1881 to 1893, although he never lived in the old stone house, but for many years resided on the adjoining farm, Prospect Hill.



BASIL OR JOHN GRIFFITH C-9 CA. 1790-'80 STONE, CEMENT COVERED

The next owner was Charles G. Holland II, who owned the property for a short time only, 1893 to 1898, when it was sold to the widow of Washington William Brown, From her it passed to her son, James William Brown. It is of interest to note that Mrs. Brown was a Gartrell descended from the first members of the family who took up the land known as "Gartrell's Adventure." Mrs. James W. Brown passed away in June 1959, and Mr. Brown built a fine modern home on the hill in the front part of the farm, and sold the old home to Mr. Wm. P. Bundy, son-in-law of the ex Secretary of State Dean Acheson.

An attractive old house with brick interior partitions, small window sash, fine mantels, old pine floors, and panelled doors, it has a number of interior features that indicate it may have been built before 1800. The center hall leads straight through to a terraced garden with old box bushes in the rear of the house.

Since the house is only one room deep, sunshine floods the interior from both sides. Handchild, Nancy Griffith, married Charles G. Hol- rail, spindles, and newel posts are delicately building with four rooms and a large fireplace. stands only a few yards from the rear of the for unruly slaves. Iron bars still screen the main house. A cellar for storage under the

house includes a walled-off room used as a jail window.

Fertile Meadows

HE attractive house shown is an excellent example of early architecture in Western Maryland. Part of the house was undoubtedly built shortly after 1800 although part may have been built about the time of the American Revolution.

The author has visited scores of Colonial houses in many states of the Union. In studying this authentic house he has been impressed with the sympathetic regard displayed by the present owners for its antique features. They have scrupulously preserved the charm of the old house. In their preservation of Fertile Meadows they have demonstrated that obliteration of such features is unnecessary to obtain attractive modern comforts and conveniences. Many priceless houses of early days have been ruined by their new owners who lacked regard for the antique. No "disenchantment of modernization" here.

From the lawn, lovely views are observed to the north, south and west, over the well named "fertile meadows," a name given the place one hundred and fifty years ago. The survey of the landscape is especially appealing if a flock of sheep are within view, usually to be seen grazing on the rolling bluegrass fields.

The land records dating back to Colonial days reveal the owners of this and some adjoining lands to have been numerous. On March 14, 1797, Edward Crowe obtained part of Benjamin's Square from William Willcoxen, and in September of the same year, Crowe purchased four additional plots totaling about 150 acres from Ignatius Pigman for the sum of 125 pounds sterling. The properties are identified by names of old grants as parts of Land O'Goshen, Pigman's Purchase and Benjamin's Square as well as Fertile Meadows. The several plots are stated to be contiguous to each other.

In March, 1803, Edward Crowe conveyed to Samuel Robertson 150 acres of land named Fertile Meadows. In 1809 Robertson acquired additional tracts from Samuel Howard and Josiah

and Amos Willcoxen and others. Samuel Robertson owned a number of other tracts in the area. But before the year 1816, Robertson had passed from this life, for in that year the General Assembly of Maryland at its December session appointed three trustees to sell "the lands of Samuel Robertson deceased."

There is an undated tombstone on the slope of a hill not far from the manor house into which is chiseled, "Samuel and Rachel Robertson." Beside it is a marble shaft encrusted by age upon which can barely be read, "In memory of our children" followed by four given names, "Henry, Samuel, Maria, and -" the last unreadable. No dates on it.

The trustees named by the Legislature were Thomas Davis, William Robertson and John H. Riggs. On November 13, 1819, they conveyed the several tracts to George Washington Riggs of Baltimore. Fertile Meadows remained in the Riggs family for about a century until after the death of the wife of Remus D. Riggs in 1916. William William . 200 A

George Washington Riggs was born at the old Riggs home, Pleasant Hill, near Brookeville, in 1777 and died in 1864 at his home, Woodville, near Baltimore. His first wife was Eliza Robertson who died in 1819. He then married Rebecca (Smith) Norris in 1820, widow of William Norris of Baltimore. She survived him by about four years. His son Remus Dorsey Riggs was the last child of his second marriage and he inherited the Goshen farm. The name Fertile Meadows was used by the Counselmans, present owners, from one of the old land grants.

George W. Riggs was an important and very successful businessman, first in Georgetown where he was a silversmith and real estate dealer, and in 1812 when he moved to Baltimore and established a mercantile business which engaged in the export of tobacco. He served in the war of 1812. George W. Riggs signed his will on August 8, 1862. It had four codicils added from time to time and was finally admitted to

THE MARYLAND-NATIONAL CAPITAL PARK AND PLANNING COMMISSION

8787 Georgia Avenue • Silver Spring, Maryland 20910-3760

RECEIVED

MEMORANDUM

March 21, 1986 MAR 24 1043

MARYLAND HISTORICAL TRUST

TO:

Richard Ferrara, Director

Department of Housing and Community Development

John L. Menke, Director

Department of Environmental Protection

J. Rodney Little, Director

State Historic Preservation Office

Philip Cantelon, Chairperson

Historic Preservation Commission

FROM:

Melissa C. Banach, Coordinator

Community Planning North

SUBJECT:

Preliminary Draft Amendment to the Master Plan for

Historic Preservation: Northern and Eastern

Montgomery County Resources

I am pleased to transmit to you this <u>Preliminary Draft</u>
<u>Amendment to the Master Plan for Historic Preservation:</u>
<u>Northern and Eastern Montgomery County Resources.</u>

This document contains the recommendations of the Montgomery County Historic Preservation Commission on approximately 80 historic sites located in the Olney, Sandy Spring, Aspen Hill, and Burtonsville areas of the County.

The Montgomery County Planning Board will hold a public hearing on this Preliminary Draft Amendment on Monday, April 21, 1986, at 7:30 P.M., in the Auditorium of the Montgomery Regional Office at 8787 Georgia Avenue, Silver Spring, Maryland.

Should you have any questions concerning this specific Preliminary Draft Amendment, please do not hesitate to contact Marty Reinhart at 495-4565.

MCB:MR:dws Attachment

PRELIMINARY DRAFT

AMENDMENT TO THE APPROVED AND ADOPTED MASTER PLAN FOR HISTORIC PRESERVATION IN MONTGOMERY COUNTY, MARYLAND

NORTHERN AND EASTERN
MONTGOMERY COUNTY HISTORIC RESOURCES

Including sites located in the Olney, Sandy Spring, Aspen Hill, Norbeck and Burtonsville Areas

March 1986

An amendment to the 1980 Olney Master Plan, 1980 Sandy Spring/ Ashton Special Study Plan, 1970 Aspen Hill Master Plan, and the 1981 Eastern Montgomery County Master Plan; being also an amendment to the General Plan for the Physical Development of the Maryland-Washington Regional District and to the Master Plan of Highways within Montgomery County, Maryland.

THE MARYLAND-NATIONAL CAPITAL PARK AND PLANNING COMMISSION

8787 Georgia Avenue Silver Spring, MD 20910-3760 14741 Governor Oden Bowie Drive Upper Marlboro, MD 20772-3090

IMPLEMENTATION

Once designated on the <u>Master Plan for Historic Preservation</u>, any substantial changes to the exterior of a resource or its environmental setting must be reviewed by the Historic Preservation Commission and a historic area work permit issued. The <u>Ordinance</u> also empowers the County's Department of Environmental Protection and the Historic Preservation Commission to prevent the demolition of historic buildings through neglect.

It is the intent of the Master Plan and <u>Ordinance</u> to provide a rational system for evaluating, protecting and enhancing Montgomery County's heritage for the benefit of present and future residents. The accompanying challenge is to weave protection for this heritage into the County's planning program so as to maximize community support for preservation and minimize infringement on private property rights.

THE AMENDMENT

The purpose of this Preliminary Draft Amendment is to consider the Montgomery County Historic Preservation Commission's recommendations that the following sites be designated on the Master Plan for Historic Preservation and protected under the County's Historic Preservation Ordinance, Chapter 24A of the Montgomery County Code. A copy of the Ordinance is provided in Appendix B of this document.

(NOTE: Unless otherwise specified in the Preservation Commission's nomination, the recommended environmental setting for each site is the entire parcel on which the resource is located as of the date it is designated on the Master Plan as defined in Section 24A-2 of the County's Preservation Ordinance. Where additional buildings of historical or architectural importance are associated with a site, these buildings are noted in the nomination as being part of the recommended setting.)

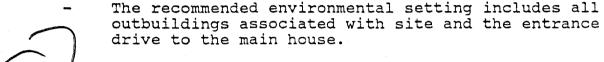
Atlas #	<u>Site</u>	Location
15/55	Spencer/Carr House	2420 Spencerville

- Dating from 1855 with a rear section added in the 1870's, this three-story house is distinguished by three over three windows on the third floor and a one-story porch with bracketed pillars on the front facade.
- Significant as an example of the "Spencerville style", a local style characterized by a special grouping of architectural detail most notably half windows on the third story extending into the boxed cornice and roof line.

23/66 Bordley's Choice (Merrywood)

20015 Georgia Avenue

- Began in 1763 and expanded circa 1868, this massive fieldstone structure today is most representative of mid 19th century Second Empire architecture.
- Associated in its early years with the prominent Riggs family of Montgomery County.
- Served for over 50 years as the home for the prestigious Brookeville Academy, a private school for boys started in 1815.



23/71

Far View 21450 New Hampshire Avenue

- Example of a late 18th century stone farmhouse of simple styling possessing a clarity of line and high quality of workmanship.
- Included in the recommended environmental setting are the 1836 stone bank barn and slave quarters, which are notable for the quality of their masonry work.

23/79 Roslyn Bank Barn 20401 New Hampshire Avenue

- Fine example of a 19th century bank barn with refinement of details such as the stone columns.
- Built in the 1840's by Henry Stabler, prosperous local farmer and eminent horticulturist who developed the popular Stabler strain of corn.
- The recommended environmental setting consists of the building footprint of the frame bank barn.

23/82 Grafton Holland Farm 2222 Brighton Dam Road (Sunnymeade Farm)

- Ca. 1830 -- Frame and log farmhouse built in three sections with each section representative of the evolution of rural architecture in the area.
- Associated with the Holland family, influential landowners and farmers in the Brookeville/Brighton area.
- The recommended environmental setting includes all outbuildings associated with the site.

FOR ADDITIONAL INFORMATION

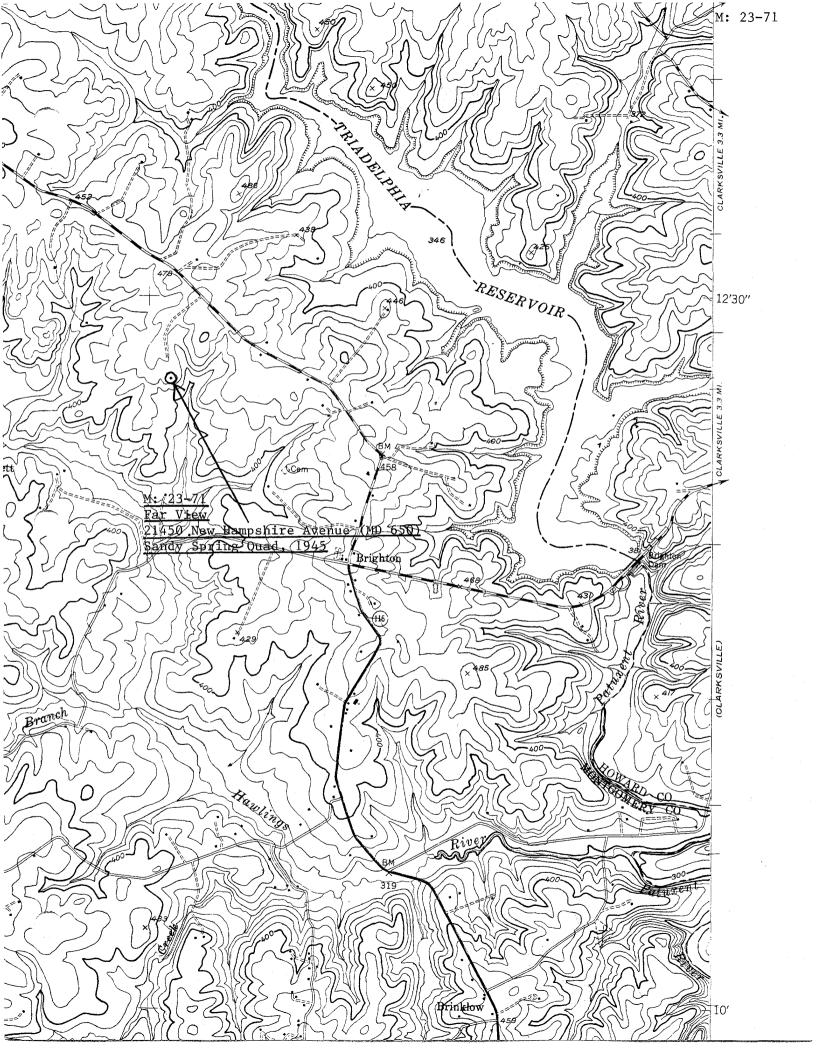
See correspondence dated April 8, 1987

ACTION TAKEN

Final Draft Amendment to the Master Plan OLNEY AREA HISTORIC RESOURCES

The purpose of this Amendment is to designate the following sites on the <u>Master Plan for Historic Preservation</u> thereby extending to them the protection of the County's Historic Preservation Ordinance, Chapter 24A of the Montgomery County Code.

M; 23/9	Elton
M: 23/29	Fair Hill II
M: 23/31	Pleasant Fields/Sundown Hills
M: 23/58	Gustavus Jones Farm
M: 23/63	Longwood
M: 23/66	Bordley's Choice (Merrywood)
M: 23/71	Far View
M: 23/73	Gittings Ha Ha
M: 23/79	Roslyn Bank Barn
M: 23/84	Brooke Meadow
M: 23/89	Walnut Hill
M: 23/98-4	St. John's Episcopal Church
M: 23/ 196 106	Oakdale-Emory United Methodist Church
M: 23/112 M: 23/113-1 M: 23/119	Sycamores Mount Pleasant Church Holland Store & House





NAME FAR VIEW

LOCATION N. H. AVE. BROOKEVILLE Md.

FACADE W

PHOTO TAKEN 8/14/75 MDWYER



NAME FAR WEW - BARN (1836) LOCATION N. H. AVE BROOKEVILLE Med

FACADE N.E.

PHOTO TAKEN 8/14/25 MOWYER



NAME FAR VIEW - SLAVE QUARTERS

LOCATION N. H. AVE. BROOKEVILLE Md

FACADE NW

PHOTO TAKEN 8/14/75 MOWVER



NAME FAR USW- SLAUE QUARTERS N.H. AUE., BROOKEVILLE, MD.

FACADE

LOCATION

NE.

M. DWYER

PHOTO TAKEN 8/14/76