

| MONTGOMERY COUNTY CEMETERY INVENTORY REVISITED   |  |  |  |
|--|--|--|--|
| BURIAL SITE INFOR  | MATION   |  |  |
| Name: Isaac Shoemaker Family Cemetery  | Inventory ID: 324  |  |  |
| Alternate name:  |  |  |  |
| Address: Attached to lots at 5200 Murray Road and to 5202 Murra  | y Rd, Chevy Chase, Md., 20815                                  |  |  |
| Website:   |  |  |  |
| GPS coordinates: Latitude: 38.958535 Longitude   | de: -77.092492   |  |  |
| FindaGrave:  |  |  |  |
| BURIAL SITE T  | YPE  |  |  |
| Category: Catego | an American 🗌 Other:   |  |  |
| BURIAL SITE EVAL   | UATION   |  |  |
| Setting/location description:  Rural  Urban x Suburban   | Wooded 🗌 Other:  |  |  |
| General condition (See conditions sheet):  Excellent Good  | Fair X Poor None   |  |  |
| Is there a formal entrance?  | ibility: Inaccessible X By foot X By car                       |  |  |
|  | e a cemetery sign: X Yes No                                    |  |  |
|  | note caretaker's name below)                                   |  |  |
| Are there visible markers? Yes X No Approximate number of burials: 5 known burials   | Date range:1853 or earlier through the end of the 19th century |  |  |
| Description: (markers, materials, arrangement, landscaping/vegetation, fe  | ence, paths and roads, etc.)                                   |  |  |
| sold in 1923 (T.L. Dawson and A.E. Shoemaker, L368, F203), the deed of sale excluded the burial plot of 1/7 acre along the Perry<br>Boundary line (now the border of Brookdale North with Wohlshire).<br>When the land was subdivided for development in 1938, Parcel A (Plat 905 Block 4) excluded 1/6 acre, for the 1/7 acre burial plot<br>as well as the right of way on Murray Road along the southeast side of the burial ground, which served as access. Within the ROW<br>is a short flight of steps from the road up to the burial ground.<br>Traces of vinca remain in the burial ground. There are no visible headstones, but two stone markers about 4" wide and 25- 30"<br>long buried vertically within the burial plot, with only a few inches of stone above ground, were found here in 1983 by Richard<br>Erdman. As Quakers, Isaac Shoemaker and his wife would not have used headstones; their graves were once marked by rose<br>bushes. However, family members remember seeing headstones for additional related graves many years ago (per Nancy<br>Shoemaker Werner and Albert Shoemaker family archives at Georgetown University Library).  |  |  |  |
|  |  |  |  |
|  |  |  |  |
|  |  |  |  |
| BURIAL SITE CO   | NTACT  |  |  |
| Name: Ms Susan Werner Scofield and her mother Ms. Nancy Shoemaker  | Verner   |  |  |
| Relationship to burial site: Nancy Shoemaker Werner is the great great granddaughter of Isaac Shoemaker. Susan Scofield is the third great granddaughter of Isaac Shoemaker.   | icy contact: Susan Scofield                                    |  |  |
| Address:   | Phone:   |  |  |
| City: State: Maryland  | ZIP Code:  |  |  |
| BURIAL SITE SUR  | VEYOR  |  |  |
| Name: Amy Rispin   | Survey Date: 05/25/2018  |  |  |
| Address:   | Phone:   |  |  |
| Email:   |  |  |  |
| Photographer: Paul Rispin  |  |  |  |
| <ul> <li>OWNERSHIP OF BURIAL SITE: (as shown on Tax Map HM33)</li> <li>5200 Murray Road, south half of cemetery: (tax ID#07-03200081) Paramount Construction,<br/>Inc. 15809 Paramount Drive, Rockville, MD 20855</li> <li>5202 Murray Road, north half of cemetery: Richard + Sibyl Erdman (tax ID#07-5101564745)</li> <li>0 Keokuk Street, 1/7 acre Burial site reservation: Descendants of Isaac Shoemaker</li> </ul>   |  |  |  |



# MONTGOMERY COUNTY CEMETERY INVENTORY REVISITED

#### COMMENTS

#### Suggestions for follow-up:

On May 4, 2018, attorneys for the owner of the residential parcel at 5200 Murray Road, Chevy Chase, MD, filed Civil Action No. V447344 regarding the cemetery. Susan Werner Scofield and Nancy Shoemaker Werner filed a Rule 2-214 Motion to Intervene. Descendants of Isaac and Ann Shoemaker as well as the neighboring community of Brookdale are concerned that the Isaac Shoemaker family burial ground is under threat of imminent destruction. Court date: September 17-18, 2019.

**Safety issues, invasive vegetation removal, fence removal/restoration, signage, trash, erosion, vandalism:** Nancy Shoemaker Werner recalls seeing headstones at the cemetery when she was younger, but according to a neighbor with whom she and her father Maynard Shoemaker spoke many years ago, they were removed by vandals in the mid-20th century. The burial site has been exempted from property taxation for at least half a century, as certified by MDAT in 1972 and 2017.

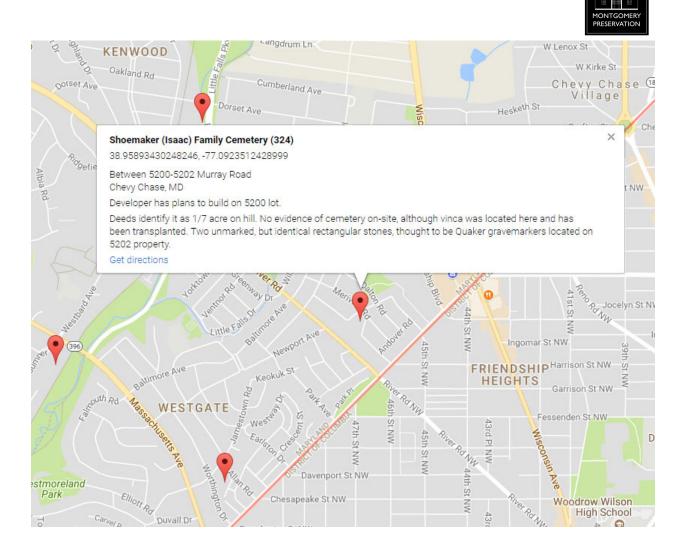
**Anything of significance about this cemetery?** The family burial ground is a memorial of the 140 acre Shoemaker family farm, established in Montgomery County in 1839 by Isaac Shoemaker, a Quaker who brought new agricultural methods to exhausted tobacco land. The land was farmed by the Shoemaker family until World War I, and the burial site has continued to be visited by multiple generations of the family up to the current day.

Known 19<sup>th</sup> century burials: Ann Williams Shoemaker, wife of Isaac Shoemaker (deceased 1853); Isaac Shoemaker (deceased 1883); a minor son, Phineas Shoemaker (died between 1850 and 1860); Eliza Summers (neighbor); and Sallie McCoy (family servant). Joseph Birch Funeral Home in Georgetown listed the burial of Isaac Shoemaker on August 12, 1883 at "farm, Md." Ann and Isaac Shoemaker were Quakers and, customarily, their graves would not have been marked by headstones. During the first half of the 20<sup>th</sup> century, Sallie Perry Shoemaker, who lived on Shoemaker Lane in Bethesda, bore witness to the presence of the graves of Eliza Summers and Sallie McCoy.

#### SOURCES

**Cite sources used and resources available:** Exclusion of the family burial ground from sale of the Isaac Shoemaker farm. The deed from Dawson and Albert Shoemaker to Francis Bennet Poe ( liber 368 folio 203, 1925), explicitly excluded "one seventh (1/7) of an acre containing the small burial plot located on the Perry boundary line near the river road". When Donald Woodward subdivided the farm for development in 1938, the burial plot was clearly excluded from subdivision; it is delineated on block 4 of plat 949 between plots 2 and 3 on Murray Road and marked "RESERVATION – Not included in this subdivision". The RESERVATION includes the 1/7 acre burial ground with its access from Murray Road. The Perry farm boundary line is at the current rear property line of the 5200 and 5202 properties. Other sources: Land and Tax Records, subdivision records, letters and affidavits, Joseph F. Birch Funeral Home records (Georgetown), Shoemaker family archives at Georgetown University, family recollections.

**ATTACHMENTS TO INVENTORY FORM:** History and chronology, 1938 subdivision plat 949, tax map HM343 (1994), 5 photographs and the original photo log. Supplemental photographs and log added July 2019. Plat #20479 (1997). More documents are available.





# **History**

The Isaac Shoemaker family burial ground is 1/6 acre in size. When the Isaac Shoemaker family farm (established in 1839) was sold in 1923 (T.L. Dawson and A.E. Shoemaker, L368, F203), the deed of sale excluded the burial plot of 1/7 acre along the Perry Boundary line (now the border of Brookdale North with Wohlshire). When the land was subdivided for development in 1938, Parcel A (Plat 905 Block 4) excluded 1/6 acre, for the 1/7 acre burial plot as well as the right of way for Murray Road along the southeast side of the burial ground, which served as its access route.

Two stone markers about 4 inches wide and 29 to 30 inches long had been found within the burial plot by Mr. Richard Erdman of 5202 Murray Road, buried vertically for most of their lengths. As Quakers, Isaac Shoemaker and his wife would not have used headstones and their graves were once marked by rose bushes. The two stones were removed by Mr. Erdman to facilitate mowing and placed in his garden.

However, family members remember seeing headstones for additional graves many years ago, (see Albert Shoemaker family archives at Georgetown University Library). Ms. Nancy Shoemaker Werner recalls seeing grave markers at the cemetery when she was younger, but according to a neighbor with whom she and her father, Maynard Shoemaker, spoke many years ago, they were removed by vandals in the mid-twentieth century.

The family burial ground is a memorial of the historic 140-acre Shoemaker family farm, established in rural Montgomery County in 1839 by a Quaker, Isaac Shoemaker, bringing new agricultural methods to exhausted tobacco land. The land was farmed by the Shoemaker family until World War I. Ms. Nancy Shoemaker Werner has lived in Montgomery County nearly all of her life close to the cemetery and has made visits to the cemetery, usually once a year or more often, to visit the grave sites of her ancestors. Other Shoemaker descendants visit the cemetery as well. Known nineteenth century burials: Ann Williams Shoemaker, wife of Isaac Shoemaker (deceased 1853); Isaac Shoemaker (deceased 1883); a minor son, Phineas Shoemaker (died between 1850 and 1860); Eliza Summers (neighbor); and Sallie McCoy (family servant). The Joseph Birch Funeral Home in Georgetown listed the burial of Isaac Shoemaker on August 12, 1883 at "farm, Md." (vol. 3, Register of Burials of the Joseph F. Birch Funeral Home, transcribed by Sluby and Wormley, 1989) Ann and Isaac Shoemaker were Quakers and customarily, their graves would not have been marked by headstones. During the first half of the twentieth century, Sallie Perry Shoemaker, who lived at Shoemaker Lane in Bethesda, bore witness to the presence of the graves of Eliza Summers and Sallie McCoy (Georgetown University - Shoemaker family archives).

**Exclusion of the 1/7-acre family burial ground from sale of the Isaac Shoemaker family farm.** The initial deed of sale from Dawson and Albert Shoemaker to Francis Bennet Poe, recorded at liber #368 folio 203 (1925), explicitly excluded "one seventh (1/7) of an acre containing the small burial plot located on the Perry boundary line near the river road". When the farm was subdivided for development in 1938 by Donald Woodward, the burial plot was clearly excluded from subdivision since the Woodwards had no title to it. It is delineated on block 4 of plat 949 between plots 2 and 3 on Murray Road and marked "RESERVATION – Not included in this subdivision". The 1/6 acre RESERVATION includes the 1/7 acre burial ground and its access from Murray Road. The Perry farm boundary line is at the current rear property line of the 5200 and 5202 properties.

# **Threat**

On May 4, 2018, attorneys for the owner of the residential parcel at 5200 Murray Road, Chevy Chase, Maryland, 20815, have filed Civil Action No. V447344 regarding the cemetery. Nancy Shoemaker Werner and Susan Werner Scofield have filed a Rule 2-214 Motion to Intervene. Descendants of Isaac and Ann Shoemaker, as well as the neighboring community of Brookdale, are concerned that the Isaac Shoemaker family burial ground is under threat of imminent development.



# Montgomery County Cemetery Inventory Photograph Log

| Cemetery Name: Isaac Shoemaker Family Cemetery |                          | Inventory ID: 324   |                 |
|--|--------------------------|---|-----------------|
| Photographer:                                  | Photographer: Amy Rispin |   | Date: 5/25/2018 |
| Time   | Photo No.                | <b>Description and direction you are facing</b><br>(Ex: detail of wall around Carr plot facing North) |                 |
|  | 1                        | View from Murray Road, facing north-west  |                 |
|  | 2                        | Panoramic from west to north to east  |                 |
|  | 3                        | Panoramic from east to south to west  |                 |
|  | 4                        | View from cemetery, facing east   |                 |
|  | 5                        | View from cemetery, facing west   |                 |



1. View from Murray Road, facing north-west





#### 2. Panoramic from west to north to east



3. Panoramic from east to south to west





## 4. View from cemetery, facing east



# 5. View from cemetery, facing west



# Montgomery County Cemetery Inventory Photograph Log

- Before you begin, create a folder in your photo app on your mobile device. Name the folder to match the ID number of that cemetery, i.e., 059 or 254. Each cemetery you are assigned should have its own folder. All photos should be stored in this folder.
- Please take a variety of photos that capture the proximity from the main road, size, and vicinity of the burial site. Move in a clockwise direction through the cemetery to capture your movement chronologically.
- If your mobile device has a panoramic function, take two panoramic photos from the **center** of the cemetery. Establish where true North is and take one panoramic from West-North-East and the second from East-South-West.
- List the time and date of each photograph and include the direction you are facing.
- Photo files (*and a photo of this completed form*) may be emailed to <u>mococems@gmail.com</u> or uploaded to <u>https://tinyurl.com/mococems</u>

| Cemetery Name: | Cemetery Name: Isaac Shoemaker Family Cemetery |  | Inventory ID: 324 |             |
|----------------|--|--|-------------------|-------------|
| Photographer:  | Photographer: Paul Rispin                      |  |                   |             |
| Time & Date    | Photo No.                                      | Description and direction you are facing     |                   |             |
| 06/30/2019     |  |  |                   |             |
|                | ADSC_0919                                      | 5202 side of reservation from street. Facing | ng WNW            | Photo 1     |
|                | AIMG_4965                                      | 5200 side of reservation from street Facili  | ng WNW            | Photo 2     |
|                | ADSC_0923                                      | Steps from street on 5200 end. Faci          | ng NW             | Photo 3     |
|                | ADSC_0915                                      | Grave marker #1 (unearthed in 198            | 3 4x4x25in        | .) Photo 4  |
|                | AIMG_4979                                      | Grave marker #2 (unearthed in 198            | 3 4x4x30 ir       | n.) Photo 5 |
|                |  |  |                   |             |
|                |  |  |                   |             |
|                |  |  |                   |             |
|                |  |  |                   |             |

# **CHECKLIST OF REQUIRED IMAGES**

- Photo 1 taken from the roadside approach to the cemetery—the view the public would see while driving by. If the cemetery is not visible from the road, please take a series of photos as you approach the cemetery—from the road to the parking area, through a field, woods, etc.
- Photo 2 taken toward the center of the cemetery from the cemetery main entrance, gate, or first boundary you come to.
- □ Photo 3 panoramic taken from the center of the cemetery, starting from West to North to East.
- Photo 4 panoramic taken from the center of the cemetery, starting from East to South to East.

If you have any extra time and would like to photograph some or all of the gravestones, please do so. Remember not to physically touch, move, or clean the stones.

#### MONTGOMERY PRESERVATION INC











Deeds Chronology

#### Shoemaker Family Cemetery in Brookdale North

In 1839, Isaac Shoemaker, a Quaker farmer of German extraction, bought a tract of 140 acres between River Road and the Georgetown-Rockville Turnpike (now Wisconsin Avenue) just north of the Maryland boundary with Washington County ( now the District of Columbia). Subsequently he sold a total of 66.6 acres of land to Hilleary Ball, a blacksmith, and farmers Aquila Eld, and Cyrus Eli Perry; but he kept most of what is now Brookdale North, GEICO and Bloomingdale's as his farm. On a hillside at the western (Perry) boundary of his farm, Isaac Shoemaker established a family burial ground of 1/7 acre; today, you can find this burial ground straddling the properties at 5200 and 5202 Murray Road in Brookdale North.

During the nineteenth century, it was customary for rural Maryland families to set aside some of their own farmland as burial places. Nineteenth century records of the Joseph F. Birch Funeral Home in Georgetown list the burial of Isaac Shoemaker on August 12, 1883, on the farm in Maryland. His wife, Ann Williams Shoemaker, who pre-deceased him in 1853, would have been buried on the family farm, as was Eliza Summers, Cyrus Perry's sister-in-law through his wife. Sallie (Sarah) McCoy, a household servant, was also buried in the cemetery, and perhaps minor children.

The graves of Isaac and his wife would not have been marked with headstones because of their Quaker heritage. It was often customary to mark such graves with bushes and perhaps small stone grave markers, although witnesses described the graves of Eliza Summers and Sallie McCoy marked with head stones. Isaac's descendants understand that this cemetery was vandalized in the mid-twentieth century and now no headstones remain. However, Dick Erdman, at 5202 Murray Road has located two original, dressed stone markers almost 30 inches in length, set about 8 feet apart in what had been a rose garden on the site.

Upon Isaac's death in 1883, his son Louis Shoemaker inherited the farm, which by then had shrunk to 52 acres, but still contained the Isaac Shoemaker family cemetery. After Louis Shoemaker's death in 1916, Isaac's heirs decided to sell the family farm. Isaac's grandson and Louis' son, Albert Shoemaker, acted as family trustee and agent. The land passed through several parties. The initial deed of transfer from Dawson and Shoemaker to Francis Bennet Poe, was recorded as liber 368 at folio 203 (1925). The deed of sale explicitly excluded "one seventh (1/7) of an acre containing the small burial plot located on the Perry boundary line near the river road". The exclusion for the family burial plot was repeated in two more deeds in short order: Poe to Tuckerman (liber 368 at folio 206, Jan 30,1925), and Walter and Edith Tuckerman to Donald Woodward and Irene W. Parker (July 2, 1925, liber 378 folio 139. Each

When the farm was subdivided by Donald Woodward for development in 1938, the burial plot was clearly delineated on block 4 of plat 949 between plots 2 and 3 on Murray Road and marked "RESERVATION - Not included in this subdivision". Therefore, the Shoemaker family burial plot continued to be recognized as a cemetery and stayed in the possession of Isaac Shoemaker's descendants, who continue to visit it every year or more frequently. The houses built on plots 2 and 3 are now 5200 and 5202 Murray Road.

# Land records and other Documents relating to the Burial Ground on Murray Road, Brookdale

### Introduction

As noted above, when the area that became Brookdale North was sold in 1925 by the trustees of the Isaac Shoemaker heirs, excluded from the sale was an area at the Perry property line of 1/7 of an acre which was established as a family burial ground since the farm had been purchased in 1839. When Donald Woodward subdivided Brookdale North in 1938, the burial ground, located between the first two lots on Murray Road, was set off as "Reservation Not included in this subdivision".

### Summary of Transactions

The details of the transactions are given in three sections: From 1714 to 1839, from 1839 to 1939, and from 1939 to the present. Since 1939 the paper trail diverges - one for 5200, the other for 5202.

#### Transactions from 1714 to 1839

The land records reach back to the original patent for the 3124 acre tract called "Friendship" obtained by Thomas Addison and James Stoddert from Lord Calvert in 1713 in the state of Maryland (recorded in Liber P.L. #3, folios 460-462). The river road passed through in the northwest to near Tennallytown. Stoddert had 1562 acres in the northern part of this land. In terms of current landmarks, Stoddert's portion was north of Fessenden Street, NW. and extended into Bethesda to Edgemoor Lane on both sides of River Road and Wisconsin Avenue. In 1746, George Goodwin purchased 400 acres from Benjamin Stoddert (Prince Georges Liber BB #1 ff433-4). In 1752, Henry Threlkeld purchased the 400 acres (Liber E.I.9 folio 340, October, 1752).

The part of Threlkeld's land to the east of River Road was conveyed to Clement Smith in 1828 (Liber BS2 Folio 30, October 12, 1828).

1. On 9-27-1839 Isaac Shoemaker bought 140 acres from the heirs of Clement Smith, and the deed was entered at Liber 9 Folio 533 of the Montgomery County Land Records. In current terms, this land is south of Somerset between River Road, and Wisconsin Avenue and was bounded to the south by the District of Columbia (Western Avenue). (Also see "The History of Brookdale" by Amy Rispin, figures 3 and 4.)

| 9-27-1839 | То   | Isaac Shoemaker       |                   |
|-----------|------|-----------------------|-------------------|
|           | From | Clement Smith's heirs | Liber 9 Folio 533 |

#### Transactions from 1839 to 1938

From 1839 to 1854 Isaac Shoemaker sold land totaling 65.6 acres to Cyrus Eli Perry (November 27, 1854, Liber JGH No. 4 folio111), Hilleary Ball (1846, Liber 306-7 folio STS 2), and Aquila Eld (July 19, 1854, Liber JGH No. 3 folio 820). Isaac shoemaker died in 1883 and was buried on his farm. By 1915, after additional transactions, Isaac's son, Louis was farming about 59 acres of land; the area runs from near the intersection of River Road with Shoemaker Farm Lane, east to southeast to Wisconsin Avenue, south on Wisconsin Avenue to Western Avenue, southwest on Western Avenue to River Road, northwest on River Road to just beyond Keokuk Road, north and then northeast to the starting point. After the death of Louis Shoemaker the heirs agreed to appoint Albert Shoemaker and Richard Dawson (Clerk of the Circuit Court) to liquidate the remainder of the estate.

2. On 10-27-1924 the trustees sold the property to Francis Bennett Poe; the deed was not recorded until 2-6-1925 at liber 368 folio 203. The Reservation was specifically excluded from this sale. "Exclusive however, of a small burial plot located on the Perry boundary line near the River Road; containing 1/7 of an acre."

| 2-6-25 | То   | Francis Bennett Poe                      |
|--------|------|--|
|        | From | Albert E. Shoemaker and Thomas L. Dawson |

Liber 368 Folio 203

3. 2-6-25 Francis Bennett Poe sold the property to Walter R. Tuckerman, recorded at Liber 368 Folio 206. Again, the Reservation was specifically excluded by reference to the Shoemaker/Dawson deed of sale, "being the same [land] that was conveyed to the said Francis Bennet Poe by Thomas L. Dawson and Albert E. Shoemaker."

| 2-6-1925 | То | Walter R. Tuckerman |
|----------|----|---------------------|
|          |    |                     |

From Francis Bennett Poe and Catherine S. Poe

Liber 368 Folio 206

4. 7-2-1925 Walter R. Tuckerman sold the property to Donald Woodward and Irene W. Parker, recorded at Liber 378 Folio 139. The Reservation was again excluded at par. 5. "One seventh (1/7) of an acre containing the small burial plot located on the Perry boundary line near the River Road." Also, "except in part..., and one seventh of an acre in the burial plot."

| 7-2-1925 | То   | Donald Woodward and Irene W. Parker |                     |
|----------|------|-------------------------------------|---------------------|
|          | From | Walter R. Tuckerman                 | Liber 378 Folio 139 |

5. In 1937 Woodward began to subdivide the area now known as Brookdale North. On 1-15-1938 Woodward presented a proposed subdivision. An area shown on Plat 905 as Parcel "A" contains the current locations of the Shoemaker burial plot, as "Reservation" and the lots on the northwest side of Murray Rd, but is not further subdivided. The burial plot, now extended to 1/6 acre to reach Murray road, called "RESERVATION" and is adjacent to Block 4 of the subdivision but is specifically marked as not being a part of the subdivision.

1-15-1938 Plat 905 Subdivision by Donald Woodward showing Parcel "A"

6. On 4-20-1938 Donald Woodward submitted a subdivision of Block 4, Plat 949, in the county records. This shows the final subdivision with the burial plot excluded from the subdivision and marked as "RESERVATION".

4-20-1938 Subdivision by Donald Woodward of Block 4 of Brookdale Plat 949

#### Transactions from 1939 onwards:

From this point on the paths of 5200 and 5202 Murray diverge.

#### Deeds and Plats for 5200 Murray Road

At an unknown date, part of Keokuk St was obtained for 5200 Murray Road when it was abandoned by the county under Equity Case 8475. See plat 20479 below at # 14.

7. On 6-25-1945 Dean J. and Nelle B. Locke bought a 10' by 100' strip at the SE edge of their property from Joseph and Harriett Mayton to add to the Keokuk St acquisition. The Mayton sale was entered at Liber 971 Folio 365.

| 6-25-1945 | То   | Dean J. and Nelle B. Locke    |                    |
|-----------|------|-------------------------------|--------------------|
|           | From | Joseph and Harriett P. Mayton | Liber 971 Folio365 |

8. On 5-28-1959 Dean J. and Nelle B. Locke sold their property to James P. and Mary E. Corrigan at Liber 2602 Folio 304.

| 5-28-1959 | То   | James P. and Mary E. Corrigan |            |
|-----------|------|-------------------------------|------------|
| Folio 304 | From | Dean J. and Nelle B. Locke    | Liber 2602 |

9. On 10-20-1972 Mary Parker Pearson et al. (heirs of Donald Woodward) wrote a Quit Claim deed to James P. and Mary E. Corrigan, "The described premises being half of the parcel containing 7260 sq. ft. shown as "RESERVATION" on the plat of Block 4, "Brookdale" Subdivision, Plat Book (4), Plat 949 in the Office of the Surveyor for Montgomery County, Maryland".

| 10-20-1972 | То   | James P. and Mary E. Corrigan  |
|------------|------|--|
|            | From | Mary Parker Pearson, Jane Parker Caswell, Andrew Parker,<br>and Cassie Parker Thompson |
|            |      | Liber 4309 Folio 211   |

10. 8-1-1989 James Corrigan sold the property to Najibeh and Kuros Amouzdar recorded at Liber 8991 Folio 874. For the first time half of the Reservation is mentioned as part of the transfer. An error in the deed had the Amouzdars grantees instead of Roy and Paulette Betteley.

| 8-1-1989 | То   | Najibeh and Kuros Amouzdar |                      |
|----------|------|----------------------------|----------------------|
|          | From | James P. Corrigan          | Liber 8991 Folio 874 |

11.On 12-1-1989 The error was corrected in a quit claim deed from Najibeh and Kuros Amouzdar. to Roy and Paulette Betteley, which was recorded at Liber 9127 Folio 294.

| 12-1-1989 | То   | Roy D.R. and Paulette Z. Betteley |                      |
|-----------|------|-----------------------------------|----------------------|
|           | From | Najibeh and Kuros Amouzdar        | Liber 9127 Folio 294 |

12. On 12-11-1992 Roy D.R. Betteley entered a preliminary plan for the subdivision of 5200 Murray to split his lot into two, one containing the existing house and the reservation, the other containing part of his original lot and the Keokuk additions. This plan is document #13.

12-11-1992 Resubdivision by Roy D. R. Betteley of 5200 Murray Preliminary plan

13. 2-3-1993 Roy Betteley sent a letter to the Erdmans in 5202 Murray discussing the preliminary plan for that subdivision. "Mr. Norton's letter states that my property is contiguous to a Native American reservation/burial ground and that it should be preserved. I agree. This burial ground is on the other side of my house and would not be affected by the proposed subdivision one way or another." Note that the reference to Native American is an error, the Shoemakers were Quakers.

14.On 7-29-1997 Roy D.R. Betteley proposed the resubdivision of lots 6 and 7 (Lot 6 is 5200 Murray plus part of "Reservation"). This is the current plat.

Plat 20479

| 7-29-1997 | Resubdivision by Roy D. R. | Betteley of lots 6 and 7 | (Lot 6 is 5200 |
|-----------|----------------------------|--------------------------|----------------|
| Murray)   |                            |                          |                |

#### Deeds for 5202 Murray 1939 - 1982

We have not obtained a record of a transfer from Donald Woodward (developer) to Cooper Lightbown (builder).

15. On 11-27-39 Cooper Lightbown sold the property at 5202 Murray Road to Stanley and Nydia A. Young which was entered in Liber 759 Folio 232.

| 11-27-39 | То   | Stanley and Nydia A. Young |                     |
|----------|------|----------------------------|---------------------|
|          | From | Cooper Lightbown           | Liber 759 Folio 232 |

| 16. On 5-20-1970     | Nydia A. You  | ing sold the property to Jack B. and Helen H. Sagendorf |
|----------------------|---------------|---|
| which was entered in | Liber 3968 Fo | olio 669.   |
| 5-20-1970            | То            | Jack B. and Helen H. Sagendorf                          |
|                      |               |   |

From Nydia A. Young Liber 3968 Folio 669

17. On 10-20-1972 Mary Parker Pearson et al. (heirs of Donald Woodward) signed a Quit Claim deed to Jack B. Sagendorf and Helen H. Sagendorf, "The described premises being half of the parcel containing 7260 sq. ft. shown as "RESERVATION" on the plat of Block 4, "Brookdale" Subdivision, Plat Book (4), Plat 949 in the Office of the Surveyor for Montgomery County, Maryland".

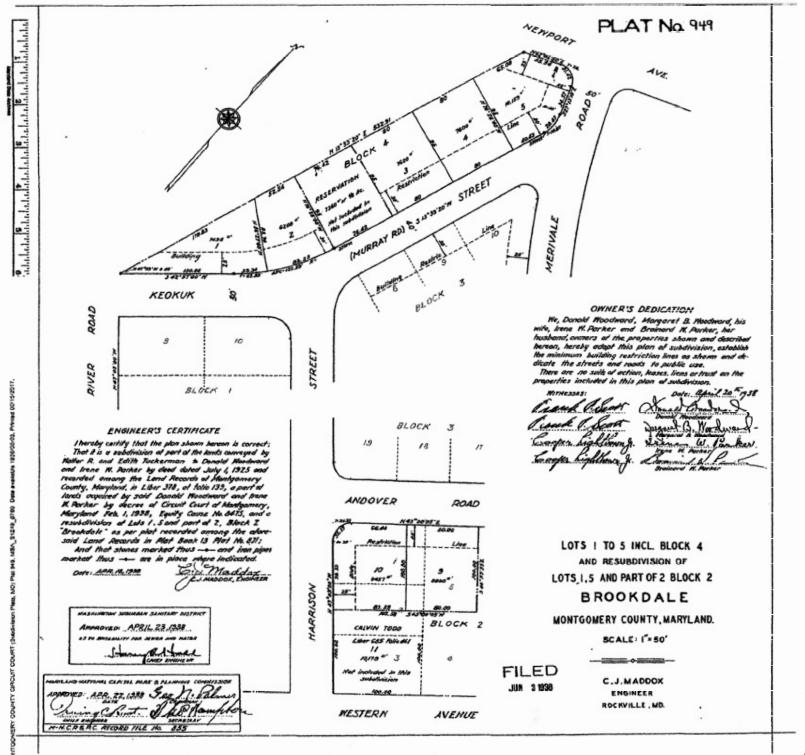
| 10-20-1972 | То   | Jack B. Sagendorf and Helen H. Sagendorf                 |
|------------|------|--|
|            | From | Mary parker Pearson, Jane Parker Caswell, Andrew Parker, |

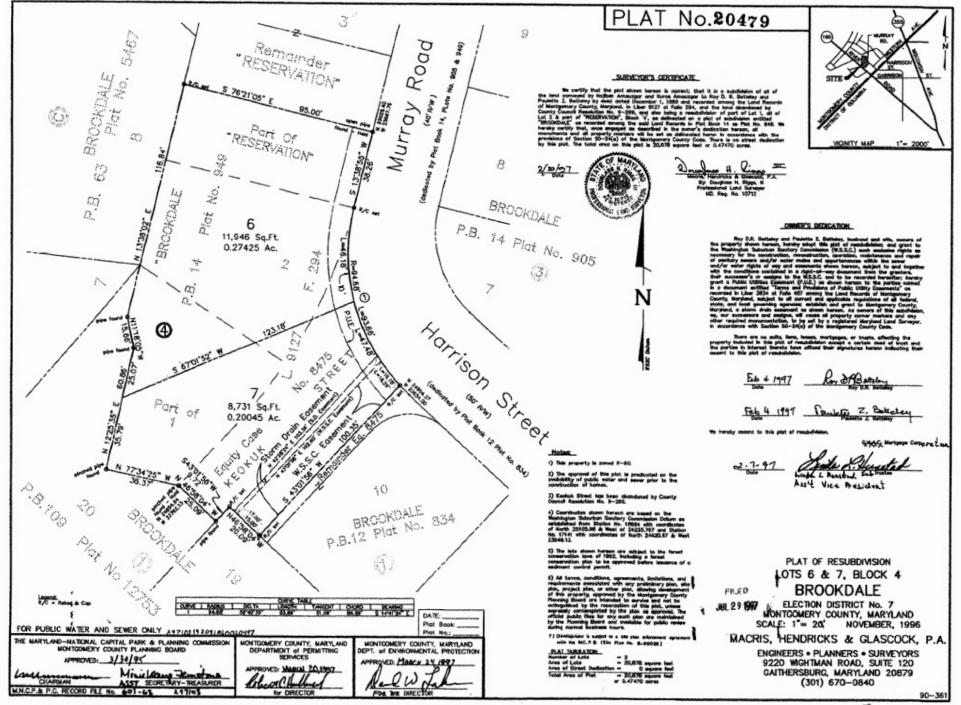
and Cassie Parker Thompson

Liber 4309 Folio 207

18. On 1-21-1982 Jack B. and Helen H. Sagendorf sold the property to Richard and Sybil Erdman, which was entered in Liber 5828 Folio 20. The Reservation was included.

| 1-21-1982 | То   | Richard and Sybil Erdman    |                     |
|-----------|------|-----------------------------|---------------------|
|           | From | Jack and Helen H. Sagendorf | Liber 5828 Folio 20 |





MEP JEU 1249-601-65

.