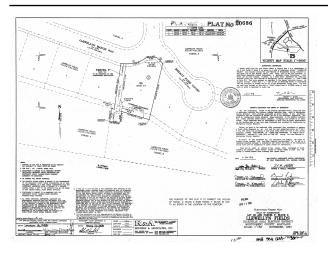
Montgomery County Burial Sites Inventory

Historic Preservation ID: HP-206		Name: Bready Family Cemetery				
Description:						
Nineteenth-cent	ury family cemet	ery				
		•				
Community:	Religious:	Famil _!	y:	African American:		
Other Site Type:	_	_		_		
Number of Burials:	Vis	sible Markers:	Formal Entrance:	Cemetery Sign:	Active:	
4+		1				
Earliest Year: 1850	Latest Year:	_ Is the	Site Extant?:			
Is the Location Sens	sitive?: Sensitive	Contact:	Sensi	tive Reason:		
Location Confidence	e: Lo	cation Confirme	ed:			
Known						
2006 Survey Summ	Links p	provided for	informational pu	irposes only)	sponsible for content	
		1101 10001 1010	in i	2 200 17111 001 00	<u>y 12 200.pur</u>	
Montgomery Preser https://mcatlas.org mily Layhill 2018	g/filetransfer/Histo			Bready Family L	ayhill/206 Bready Fa	
FindaGrave.com:						
https://www.findag						
Maryland Tombston	e Transcription Proj	ect:				
Other Website:						
	ind.gov/secure/Me	edusa/mapinte	rmediate.aspx?ID=	9844&ID1=98448	ID2=DOE-MO-0168&S	

Master Plan Historic Resource	No.: Historic Re	esource:	
Confirmed by Planning Board:	Confirmation Date:	Site Survey Date:	Revision Date:
Yes	05/16/2019	08/02/2018	_
Site Surveyor Name:			
Glenn Wallace & Chiquita	Sorrels		
Data Originator:			
Montgomery Preservation	, Inc.		
Notes:			
Technical informa	ation about the loca	tional information sh	own in the online map.
Public Display Scale: 1: 0	Is there a Restriction or	n Sharing Information?:	·
GIS Source Date:	GIS Source Datum:		Boundary Type:
10/15/2018			Point
Horizontal Accuracy:	GIS Data Source	<u> </u>	
	MCCIR 2018		
Additional Information:			
A Maryland Inventory of H	listoric Places Invento	ory Form for the associ	ated family house can be

found at: https://mht.maryland.gov/secure/Medusa/PDF/Montgomery/M%3B%2023-131.pdf.

Images:




HP-206_001

Plat 20686 showing cemetery location

Date 04/16/1998

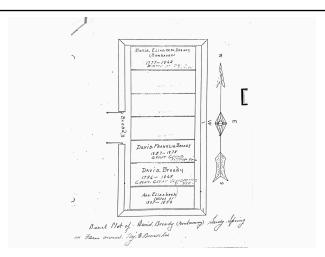
Photographer



HP-206_003

Bready Cemetery on 1951 Aerial Photo

Date 03/24/2023 Photographer Brian Crane



HP-206_002

Burial Plot Map

Date 08/02/2018

Photographer MPI



HP-206_004

Bready Cemetery on 1951 Aerial Photo with 1951 USGS topographic lines

Date 03/24/2023 Photographer Brian Crane

MARKER ID GIVEN NAME FAMILY NAME DEATH YEAR