Montgomery County Burial Sites Inventory

Historic Preservation ID:		Name:					
HP-357		Perry Farm Cemetery					
Description:							
Family cemetery a	ssociated with	n the Perry Fa	rm.				
Community:	Religious:	Family —	<i>r</i> :	African American:			
		$\overline{\checkmark}$					
Other Site Type:							
Number of Burials:	Vi E	sible Markers:	Formal Entrance:	Cemetery Sign:	Active:		
Earliest Year: 1828	Latest Year	: Is the	Site Extant?:				
Is the Location Sensitive?: Sensitive (Contact: Sensit		ive Reason:			
Location Confidence:	Lo	ocation Confirme	d:				
Known							
2006 Survey Summar	Links p		lontgomery Plai nformational pu		ponsible for conten		
<u>NA</u>							
Montgomery Preserva	ntion, Inc.:						
<u>NA</u>							
FindaGrave.com:							
NA							
Maryland Tombstone	Transcription Pro	ject:					
NA							
Other Website:							
https://erasmusperry	y.marylanddar.d	org/index.php/o	ur-history-ep				

Master Plan Historic Resource N	No.: Historic Re	Historic Resource:				
Confirmed by Planning Board:	Confirmation Date:	Site Survey Date:	Revision Date:			
Site Surveyor Name:						
Data Originator:						
Notes:						

A 1955 plat (number 3938) shows a cemetery was located on this parcel. The 1828 date for earliest grave is based on the death year of Erasmus Perry who acquired the farm in 1785, and was buried on the farm. It is not known if there were earlier or later burials.

Technical information about the locational information shown in the online map.

Public Display Scale: Is there a Restriction on Sharing Information?:

1: 0

GIS Source Date: GIS Source Datum: Boundary Type:

Horizontal Accuracy: GIS Data Source:

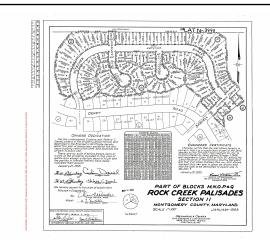
Additional Information:

There is a house with basement standing in the location shown on the plat, therefore it is possible that nothing of the burial ground survives. However, the number of interments and extent are unknown so the possibility of human remains nearby remains. There is no known record of whether the graves were moved.

The cemetery was part of an approximately 185-acre farm acquired by Erasmus Perry in 1785 and that remained in the Perry family until 1917 (Maryland Land Records Liber C Folio 147, Liber EBP 24 Folio 317, and Liber PBR 264 Folio 81). It is not known who was buried in the lot. However, the Abstract of Graves of Revolutionary Patriots; Volume: 3; Serial: 11670; Volume: 3 lists an Erasmus Perry who was buried on his farm. The Montgomery County chapter of the Daughters of the American Revolution is named for Erasmus Perry, and according to their website, the DAR marked his grave through 1953. The DAR site says he was born in 1760, and died in May 1828. Other Perry family members (e.g. Erasmus Perry 1806-1883) are buried at Potomac United Methodist Church Cemetery.

In addition to Perry family members, there is the possibility of the graves of those the Perry family held in slavery. The US Census shows that an Erasmus Perry and other Perry family members in Montgomery County held people in slavery from 1790 through Maryland emancipation in November 1864.

Images:

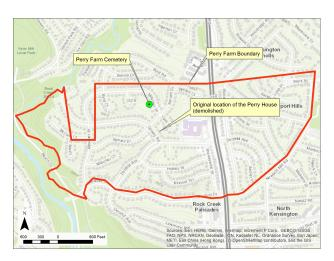


HP_357_001

Plat 3938, 1955

Date

Photographer



HP_357_003

Perry Farm on contemporary map

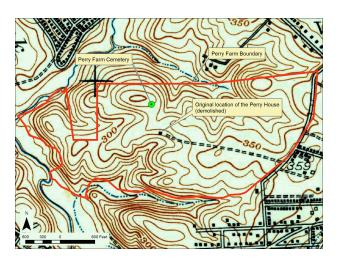
Date 03/24/2023 Photographer Brian Crane

HP_357_002

Detail of Plat 3938, 1955

Date

Photographer



HP_357_004

Perry Farm on 1951 USGS Map

Date 03/24/2023 Photographer Brian Crane

MARKER ID GIVEN NAME FAMILY NAME DEATH YEAR