# Montgomery County Burial Sites Inventory

Other Website:

Historic Preservation	ID:	Name:					
HP-146		Sitka Baptist Church Cemetery					
Description:							
Sitka Baptist Chui Walter Johnson F	•	y					
Community:	Religious:	Family	<i>r</i> :	African American:			
	$\overline{\checkmark}$	$\checkmark$		$\overline{\checkmark}$			
Other Site Type:							
Number of Burials:	Vis	sible Markers:	Formal Entrance:	Cemetery Sign:	Active:		
0							
Earliest Year:	Latest Year:	Is the	Site Extant?:				
0	0	_ Yes					
Is the Location Sensit	tive?: Sensitive	Contact:	Sensit	ive Reason:			
Location Confidence:	Lo	cation Confirme	d:				
Known							
Volunteer Forms			Montgomery Plai Informational pu		ponsible for conten		
2006 Survey Summa	ry:						
https://mcatlas.org/	<u>filetransfer/Histo</u>	<u>ricPreservation</u>	n/MCCI Summarie	s 2004/MCCI Su	mmary ID 146.pdf		
Montgomery Preserva	ation, Inc.:						
https://mcatlas.org/ Spring/146 Sitka E							
Spring/140 Sitka L	Silver-Spring	2010/140 SILK	a b Silver-Spring	2016 Survey.pui	•		
FindaGrave.com:							
https://www.findagr	ave.com/cemete	ery/2674936					
Maryland Tombstone	Transcription Proj	ect:					

Confirmed by Planning Board:	Confirmation Date:	Site Survey Date:	Revision Date:
Yes	05/16/2019	02/15/2018	<u> </u>
Site Surveyor Name:			
Lori Banks			
Data Originator:			
Montgomery Preservation	, Inc.		
Notes:			
Tooknigal informa	tion about the least	ianal information ab	own in the online man
			own in the online map.
	i <b>tion about the locat</b> Is there a Restriction or		own in the online map.
			own in the online map.
Public Display Scale: 1: 0	Is there a Restriction or		
Public Display Scale: 1: 0			own in the online map.  Boundary Type:
Public Display Scale: 1: 0	Is there a Restriction or		
Public Display Scale:  1: 0  GIS Source Date:	Is there a Restriction or	n Sharing Information?:	Boundary Type:

#### Additional Information:

From 2018 Montgomery Preservation, Inc. form notes: "Hayward Malcolm Hutchinson, a former president of the Alaska Fur Trading Company, had a 375-acre property known as "Sitka Farm," now Hillandale. (Source:

http://www.montgomeryplanningboard.org/agenda/2013/documents/WOSGPublicHearingDraft.pdf) Hutchinson built the Sitka church on the south side of Powder Mill Road for his African-American workers. (Source: www.worldconnect.genealogy.com/forum/regional/states/topics/md/15072/) Tax records indicate this site is known as the "Johnson Family Burial Ground," as shown in Plat Book 10, No. 711. On the SDAT page, they actually put an older deed reference under the parcel name, Rhodes Good Luck, EBP2/197. That deed is for a Walter Johnson (of DC), presumably the namesake of this burial ground. He acquired the land through an equity case in 1865. (Source: Jamie Kuhns, Historic Inquiries, Maryland-National Capital Park and Planning Commission) Transfer of property from Walter C Johnson to Samuel E Lee took place on September 13, 2016 for \$0. Listed as Residential. District 05, Account Number 03316676. Map KP23, Parcel P774."

Excerpt from History of the Nineteenth-Century Black Churches in Maryland and Washington, D.C. by Nina Honemond Clarke published in 1983

"On April 18, 1882, a deed was made at the request of the trustees of Sitka Baptist Sunday School Mission. They were William M. Elexander (Alexander), F. G. Hall, R. C. Moss, I. Bomery, Tunia Red, P. E. Stubbs, Mills Beaman, E. M. Bunow, F. Johnson, and P. Lewis.

They bought an acre and a half of land that was part of the Sitka Farm on Old Powder Mill Road. This was the same land conveyed from George W. Riggs to H. M. Hutchinson and his wife, Eliza of Washington, D.C.

In this edict this land was to be used for a church forever. On June 13, 1883, this deed was mailed to the Reverend F. G. Hall who lived in Bladensburg, Maryland .

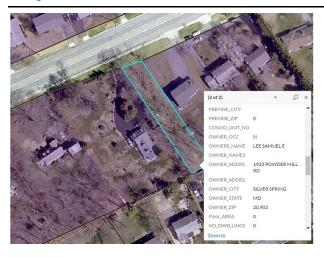
A church was built on the land. At one time it was referred to as the Mills Mission and later the Sitka Baptist Church.

Some of the families that made up the membership of this old mission were the Beamans, Lewises, Hogans, Greens, Pooles, Smiths, Thomtons, Withers, and Berry families . In addition to the Reverend F. G . Hall, other ministers who served Sitka Baptist were the Reverends McCauley, Goms, Emmett Burrell, and Alexander.

All but one member of the Sitka Baptist Church had died. There had been no members to hold meetings and to transact business for this church for many years . On February 6, 1939, the only surviving member, Mills Seamen, ninety-six-years old, conveyed the property of Sitka Baptist Church to Joseph N., William L., and Edward Beaman as joint tenants of the land. He expressed his concern about the time when he shall have died. He wanted the title of the property in other hands to hold the same. Joseph N., William L. and Edward W. Beaman, joint tenants of the land of the former Sitka Baptist Church, sold it to Catherine E. Beall, and others.

This land was sold again by the director of the Department of Finance of Montgomery County for taxes in arrears and in default by Beall, et.al. Walter R. Hardisty bought this land on June 11, 1962 and assigned it to John T. Hardisty on September 1, 1963. This same parcel of land is now known as "Colesville." In The old abandoned church cemetery still exists on the property."

#### Images:



HP\_146\_01

## Map of cemetery location

Date

Photographer

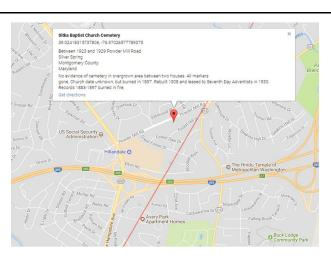


HP\_146\_03

Tax Map

Date

Photographer



HP\_146\_02

### Aerial Photograph

Date

Photographer

Sale Date:				Transfer		
Sale Date:						
	09/13/2016			Sale Type:		LENGTH OTHER
Sale Number:					VACANT	
rom:	JOHNSON WALTER C		0	Consideration:	\$0.00	
To:	LEE SAMUEL E					
			Location	Information		
Location:	POWDER MILL RD			Liber/Folio 1:	/ 52795/ 00180	
				Liber/Folio 2:		
				Use:	R	
					RESIDENTI	AL
Subdivision:	000	1		Town:	16000	
					NONE	
Status:				BPRUC:		
Class:						
Map:	Grid:	Parcel:		Section:	Block:	Lot:
KP23		P774				
			Struct	ure Data		
Year Built	Stories	Grade	Basement	Туре	Exterior	Enclosed Area

HP\_146\_04

**Property Tax Record** 

Date

Photographer



HP\_146\_05
View from Powder Mill Rd, facing south

Date 02/15/2018 Photographer Lori Banks



HP\_146\_07
View from neighboring property, facing east

Date 02/15/2018 Photographer Lori Banks



HP\_146\_06
View from cemetery, facing south

Date 02/15/2018 Photographer Lori Banks



HP\_146\_08

View from cemetery, facing north

Date 02/15/2018 Photographer Lori Banks




HP\_146\_09

**Newspaper Clipping** 

Date

Photographer



HP\_146\_11

1987 Preliminary Plan approval memo

Date 04/14/1987

Photographer M-NCPPC

PRANKLIN


REAL STATE OF THE STA

HP\_146\_10

Plat Map

Date

Photographer



HP\_146\_12

Correspondence to Montgomery County Planning Board about proposed preliminary plan

Date 03/10/1987

Photographer

MARKER ID GIVEN NAME FAMILY NAME DEATH YEAR