

Montgomery County Burial Sites Inventory

Historic Preservation II HP-157	D:	_{Name:} Hopkins Fa	mily Cemetery		
Description:					
Community:	Religious:	Famil <u>y</u>	y:	African American:	
Other Site Type:					
Number of Burials: Unknown		Visible Markers:	Formal Entrance:	Cemetery Sign:	Active:
<u>Earliest Year:</u> 1848	Latest Y 1878	ear: Is the Unkr	Site Extant?: IOWN		
Is the Location Sensitiv	/e?: Sensi	itive Contact:	Sensit	ive Reason:	
Location Confidence: Known		Location Confirme	ed:		
Volunteer Forms a		•	Montgomery Plai informational pu	-	sponsible for content.
2006 Survey Summary	/:				
https://mcatlas.org/fil	etransfer/H	listoricPreservation	n/MCCI Summarie	s 2004/MCCI Su	Immary ID 157.pdf
Montgomery Preservat https://mcatlas.org/fil Oak/157 Hopkins F	etransfer/H				

FindaGrave.com:

Maryland Tombstone Transcription Project:

Other Website:

Confirmed by Planning Board:	Confirmation Date:	Site Survey Date:	Revision Date:
Yes	05/16/2019	05/21/2018	04/07/2025
Site Surveyor Name:			
Vivian Eicke in 2018			
Data Originator:			
Montgomery Preservation,	, Inc.		
Notes:			
The dates of the cemetery the area by John Hopkins,	•		the acquisition of property in mily members.
Technical informa	tion about the locat	tional information sho	wn in the online map.
Public Display Scale: 1: 0	Is there a Restriction or	n Sharing Information?:	

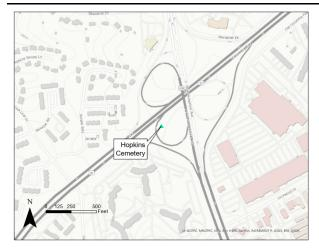
GIS Source Date:	GIS Source Datum:	Boundary Type:	
04/07/2025 Horizontal Accuracy:	GIS Data Source:	Point	
,	MD Deeds EBP19 Folio 229, Right of Way Plat 12180		

Additional Information:

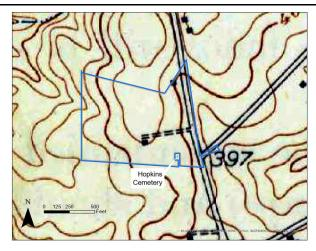
The location of the graveyard is described in an 1878 deed Hopkins family heirs used to sell the farm: "then leaving said line and running to exclude a grave yard [sic]" (Maryland Land Records, Liber EBP19 Folio 229). The graveyard is also shown on a 1956 Highway plat for the intersection of Columbia Pike and New Hampshire Ave (Right of Way Plat 12180).

The 2018 Montgomery Preservation, Inc. volunteer survey originally mapped this location where historic USGS maps show the house was located. Review of historical dees and highway plats showed the correct location, now within the cloverleaf at Columbia Pike and New Hampshire Ave. No information is available about whether the graves were moved at the time of highway construction.

Images:



HP-157-01 Location of Cemetery



HP-157-02

Photographer

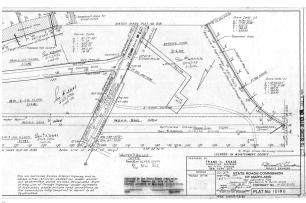
Date

Hopkins Cemetery and Farm Boundary on 1944 USGS Map

04/07/2025

Brian Crane

Date	04/07/2025
Photographer	Brian Crane



HP-157-03

Hopkins Cemetery on Detail of Highway Right of Way Plat 12180 from 1956

Date 04/07/2025 Photographer **Brian Crane**

MARKER ID GIVEN NAME

DEATH YEAR

25

FAMILY NAME