
## Montgomery County Burial Sites Inventory

Historic Preservation ID: HP-353		Name:					
		Wileelei Fali	Wheeler Farm Cemetery				
Description:	notom (bolomaina t	o the Mheele	r Family				
Small family cer	netery belonging t	o the vyneeie	r Family.				
Community:	Religious:	Family:		African American:			
		$\overline{\checkmark}$					
Other Site Type:							
Number of Burials:	Visil	ole Markers:	Formal Entrance:	Cemetery Sign:	Active:		
		0	0				
Earliest Year:	Latest Year:	Is the S	ite Extant?:				
Is the Location Sen	sitive?: Sensitive C	Contact:	Sensit	ive Reason:			
П							
Laration Contidens		- ti					
Location Confidence	e: Loca	ation Confirmed:					
Approximate							
Volunteer Form	s and External W	/eb Links (M	ontgomery Pla	nning is not res	ponsible for content		
			formational pu		•		
2006 Survey Summ	nary:						
NA							
Montgomery Prese	rvation, Inc.:						
<u>NA</u>							
=:							
FindaGrave.com:							
NA Maryland Tombstor	ne Transcription Proje	ct·					
Maryiana Tombetor	io mansomphom noje	ot.					
Other Website:							

Master Plan Historic Resource	No.: Historic Re	source:					
Confirmed by Planning Board:	Confirmation Date:	Site Survey Date:	Revision Date:				
Site Surveyor Name:							
Data Originator:							
Notes:							
buried "on the farm at Edr	nor." Unknown whethe	er other family member	14, 1913 states that he was s were buried on the farm.  wwn in the online map.				
Public Display Scale:	Technical information about the locational information shown in the online map.  Discription on Sharing Information?:						
1: 0							
GIS Source Date:	GIS Source Datum:		Boundary Type:				
11/16/2022 Horizontal Accuracy:	GIS Data Source	:					
Additional Information:							

The cemetery location is based on deed records, including Liber PBR 270, Folio 203. That deed describes the boundary of a farm that had at one time belonged to Grafton and Elizabeth Wheeler, and that was inherited by Joseph and William Wheeler. William Wheeler's death certificate says he was the son of Grafton Wheeler and Elizabeth Downs, and was buried at the farm. The approximate location included in the inventory is based on the boundary of the farm and the location of the farmhouse as visible in a 1951 aerial photograph, and USGS maps from 1923 and 1944.

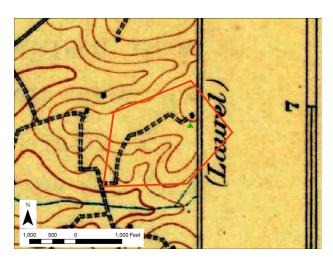
## Images:



HP-353-01

William Wheeler Death Certificate

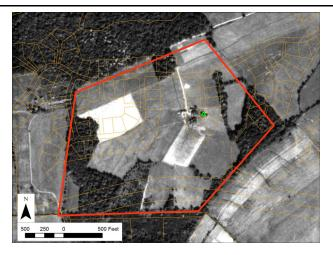
Date 11/16/2022 Photographer Brian Crane



HP-353-03

1923 Rockville USGS Map

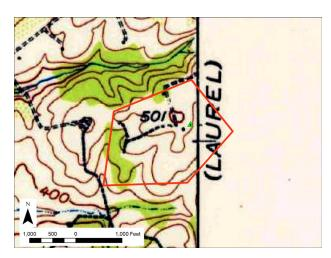
Date 11/16/2022 Photographer Brian Crane



HP-353-02

Wheeler Farm Boundaries on 1951 Aerial Photograph.

Date 11/16/2022 Photographer Brian Crane



HP-353-04

1944 Rockville USGS Map

Date 11/16/2022
Photographer Brian Crane

MARKER ID GIVEN NAME FAMILY NAME DEATH YEAR