

HISTORIC PRESERVATION COMMISSION

Marc Elrich County Executive Robert Sutton Chairman

Date: October 19, 2023

MEMORANDUM

TO:	Rabbiah Sabbakhan
	Department of Permitting Services
FROM:	Michael Kyne
	Historic Preservation Section
	Maryland-National Capital Park & Planning Commission
SUBJECT:	Historic Area Work Permit: Fence alterations and tree removals.

The Montgomery County Historic Preservation Commission (HPC) has reviewed the attached application for a Historic Area Work Permit (HAWP). This application was **Approved** by historic preservation staff.

The HPC staff has reviewed and stamped the attached construction drawings.

THE BUILDING PERMIT FOR THIS PROJECT SHALL BE ISSUED CONDITIONAL UPON ADHERENCE TO THE ABOVE APPROVED HAWP CONDITIONS AND MAY REQUIRE APPROVAL BY DPS OR ANOTHER LOCAL OFFICE BEFORE WORK CAN BEGIN.

Applicant:Montgomery Parks (Heather Bouslog, Agent)Address:6700 Needwood Road, Rockville

This HAWP approval is subject to the general condition that the applicant will obtain all other applicable Montgomery County or local government agency permits. After the issuance of these permits, the applicant must contact this Historic Preservation Office if any changes to the approved plan are made. Once work is complete the applicant will contact Michael Kyne at 301.563.3403 or <u>michael.kyne@montgomeryplanning.org</u> to schedule a follow-up site visit.





HAWP #: at:

submitted on:

has been reviewed and determined that the proposal fits into the following category/categories:

Repair or replacement of a masonry foundation with new masonry materials that closely match the original in appearance;

Installation of vents or venting pipes in locations not visible from the public right-of-way;

New gutters and downspouts;

Removal of vinyl, aluminum, asbestos, or other artificial siding when the original siding is to be repaired and/or replaced in kind;

Removal of accessory buildings that are not original to the site or non-historic construction;

Repair or replacement of missing or deteriorated architectural details such as trim or other millwork, stairs or stoops, porch decking or ceilings, columns, railings, balusters, brackets shutters, etc., with new materials that match the old in design, texture, visual characteristics, and, where possible materials, so long as the applicant is able to provide one extant example, photographic evidence, or physical evidence that serves as the basis for the work proposed;

Construction of wooden decks that are at the rear of a structure and are not visible from a public right-of-way;

Roof replacement with -compatible roofing materials, or with architectural shingles replacing 3-Tab asphalt shingles;

Installation of storm windows or doors that are compatible with the historic resource or district;

Repair, replacement or installation of foundation-level doors, windows, window wells, and areaways, or foundation vents, venting pipes, or exterior grills that do not alter the character-defining features and/or the historic character of the resource;

Construction of fences that are compatible with the historic site or district in material, height, location, and design; Fence is lower than 48" in front of rear wall plane; Construction of walkways, parking pads, patios, driveways, or other paved areas that are not visible from a public right-of-way and measure no more than 150 square feet in size;

Replacement of existing walkways, parking pads, patios, driveways, or other paved areas with materials that are compatible with the visual character of the historic site and district and that are no greater than the dimensions of the existing hardscape;

Construction of small accessory buildings no larger than 250 square feet in size that are not visible from the public right-of-way;

Installations of skylights on the rear of a structure that will not be visible from the public right-of-way, and would not remove or alter character-defining roof materials;

Installation of solar panels and arrays in locations that are not readily visible from the public right-of-way or that are designed so as to have a minimal impact on the historic resource or the historic district (e.g., systems that are ground-mounted in areas other than the front or side yard of a corner lot, located on accessory or outbuildings, on non-historic additions, or on rear facing roof planes);

Installation of car charging stations in any location on a property or in the right-of-way;

Installation of satellite dishes;

Removal of trees greater than 6" in diameter (d.b.h.) that are dead, dying, or present an immediate hazard.

Removal of trees greater than 6" in diameter (d.b.h.) in the rear of the property that will not impact the overall tree canopy of the surrounding district or historic site;

Replacement tree required as a condition; and,

Other minor alterations that may be required by the Department of Permitting Services post-Commission approval that would have no material effect on the historic character of the property.

Staff finds the proposal complies with Chapter 24A, the Secretary of the Interior's Standards for Rehabilitation, and any additional requisite guidance. Under the authority of COMCOR No. 24A.04.01, this HAWP is approved by <u>Minked war</u> on ______. The approval memo and stamped drawings follow.

Historic Preservation Commission • 2425 Reedie Drive, 13th Floor, Wheaton, MD 20902 • 301/563-3400 • 301/563-3412 FAX

	PLICATIO C AREA W C PRESERVATION 301.563.340			
APPLICANT:				
Name:		E-mail:		
Address:		City:	Zip:	·
Daytime Phone:		Tax Account N	lo.:	
AGENT/CONTACT (if applicable):				
Name:		E-mail:		
Address:		City:	Zip:	
Daytime Phone:		Contractor Re	gistration No.:	
LOCATION OF BUILDING/PREMISE	MIHP # of Histor			7
Is the Property Located within an His Is in REVIEWED By Michael Kyne at 1:10 pm, Are other Planning and/or Hearing E (Conditional Use, Variance, Record P supplemental information.	nd Trust/Environm	Montgor Historic Preserv	ROVED nery County vation Commission	YES, include a ication. Application?
	_			
Building Number:				
Town/City:	Nearest Cros	s Street:		
Lot: Block:	Subdivision:	Parcel:		
TYPE OF WORK PROPOSED: See the for proposed work are submitted be accepted for review. Check all the New Construction Addition Demolition Grading/Excavation	l with this applica that apply: Deck/Porch Fence Hardscape/Lands Roof	ation. Incomple	ete Applications Shed/Garage/Acc Solar Tree removal/pla Window/Door Other:	will not cessory Structure nting
I hereby certify that I have the author and accurate and that the construct	•			

agencies and hereby acknowledge and accept this to be a condition for the issuance of this permit.

HAWP APPLICATION: MAILING ADDRESSES FOR NOTIFING [Owner, Owner's Agent, Adjacent and Confronting Property Owners] **Owner's** mailing address **Owner's Agent's mailing address** Adjacent and confronting Property Owners mailing addresses APPROVED Montgomery County Historic Preservation Commission **REVIEWED** By Michael Kyne at 1:10 pm, Oct 19, 2023 Ramk h. Matter

Description of Property: Please describe the building and surrounding environment. Include information on significant structures, landscape features, or other significant features of the property:

Description of Work Proposed: Please give an overview of the work to be undertaken:

REVIEWED

By Michael Kyne at 1:10 pm, Oct 19, 2023

APPROVED

Montgomery County Historic Preservation Commission

Rame h. Moto

Work Item 1:	_
Description of Current Condition:	Proposed Work:
Work Item 2: Description of Current Condition:	Proposed Work:

Work Item 3:	-	
Description of Current Condition:	Proposed Work:	
		APPROVED Montgomery County
REVIEWED By Michael Kyne at 1:10 pn	n, Oct 19, 2023	Historic Preservation Commission

HISTORIC AREA WORK PERMIT CHECKLIST OF APPLICATION REQUIREMENTS

	Required Attachments						
Proposed Work	I. Written Description	2. Site Plan	3. Plans/ Elevations	4. Material Specifications	5. Photographs	6. Tree Survey	7. Property Owner Addresses
New Construction	*	*	*	*	*	*	*
Additions/ Alterations	*	*	*	*	*	*	*
Demolition	*	*	*		*		*
Deck/Porch	*	*	*	*	*	*	*
Fence/Wall	*	*	*	*	*	*	*
Driveway/ Parking Area	*	*		*	*	*	*
Grading/Exc avation/Land scaing	*	*		*	*	*	*
Tree Removal	*	*		*	*	*	*
Siding/ Roof Changes	*	*	*	*	*		*
Window/ Door Changes	*	*	*	*	*		*
Masonry Repair/ Repoint	*	*	*	*	*		*
Signs	*	*	*	*	*		*

APPROVED

Montgomery County

Historic Preservation Commission

RAME La MATA

REVIEWED

By Michael Kyne at 1:10 pm, Oct 19, 2023

HAWP Application

Fencing Project at Oakley Cabin 23:60 – 01A Removal of fencing segments around Oakley Cabin Installation of split rail "colonial-style" fence around archaeological site Removal of dead stump, 10" Black Locust and 14" Catalpa Trees 10/10/2023 Heather Bouslog

PHOTOGRAPHS



Location and setting of the Oakley Cabin African American Museum and Park, 3610 Brookeville Road, Brookeville, MD. Picture shows forested area, mowed area, and parking lot.

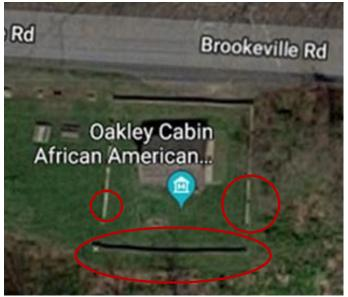
REVIEWED By Michael Kyne at 1:10 pm, Oct 19, 2023

Montgomery County Historic Preservation Commission Romath Man

APPROVED



Site Plan of Oakley Cabin archaeological site fencing project location and the fencing around the cabin. The green ovals show the approximate locations of the 10" Black Locust and the 14" Catalpa trees which will be removed.



Fencing segments to be removed from Oakley Cabin.

REVIEWED By Michael Kyne at 1:10 pm, Oct 19, 2023 APPROVED

Montgomery County Historic Preservation Commission

RAMEL. MATTIN



Split rail fence at the back of Oakley Cabin facing SW (will be completely removed).



Split rail fence on the eastern trail side of Oakley Cabin, facing E (these two sections will be removed).

REVIEWED By Michael Kyne at 1:10 pm, Oct 19, 2023 APPROVED

Montgomery County


Historic Preservation Commission

AMMEL. MAN



Split rail fence on the western parking lot side of Oakley Cabin, facing W (one section to be removed).

PLANS AND ELEVATIONS




Location of split rail fencing installation around the Oakley Cabin archaeological site. The green ovals show the approximate locations of the 10" Black Locust and 14" Catalpa trees which will be removed.

APPROVED

Montgomery County

Historic Preservation Commission

AMMEL. MAN



Aerial of the Oakley Cabin Foundations showing where the fence enclosure will be constructed in red. The green circles show the locations of the 10" Black Locust and the 14" Catalpa trees which will be removed.



Example of split rail fencing to be installed around Oakley Cabin's archaeological site (example from Josiah Henson Museum and Park), showing elevation of the fence.



Example of split rail fencing end near opening (<u>https://www.cedarsplitrails.com/snake-zig-zag-cedar-rail-fences?lightbox=dataltem-jug0jrkv</u> accessed 10/10/2023)



Oakley Cabin foundations (covered in tarp) to be fenced behind Interpretive Sign. The green circles show the location of the 10" Black Locust and the 14" Catalpa trees which will be removed.



Oakley Cabin Foundations, facing East. Note the interpretive sign and Oakley Cabin in background. Green circle shows stump and 10" Black Locust Tree which will be removed.

REVIEWED

By Michael Kyne at 1:10 pm, Oct 19, 2023

Montgomery County Historic Preservation Commission RAMEL. MATA

APPROVED